
## SUBDIVISION REVIEW SHEET



**CASE NO.:** C8J-2008-0237.2A **Z.A.P. DATE:** 1/4/11

**SUBDIVISION NAME:** Southview Hills Estates

**AREA:** 27.602 acres **LOT(S):** 22

**OWNER/APPLICANT:** Southview Hills Investments - Sam Guerrero

**AGENT**: Cuatro Consultants – Hugo Elizondo

ADDRESS OF SUBDIVISION: N FM 973 RD and Southview Hills Cove

GRIDS: M-10 COUNTY: Travis

WATERSHED: South Fork Dry Creek JURISDICTION: 5-Mile

ETJ

EXISTING ZONING: N/A MUD: N/A

PROPOSED LAND USE: Single Family, Private Street

**ADMINISTRATIVE WAIVERS**: Single outlet waiver was granted with Fire Marshall approval.

**VARIANCES:** Variances for the private street and no sidewalks were granted with the preliminary plan approval.

SIDEWALKS: none

**DEPARTMENT COMMENTS**: The request is for approval of Southview Hills Estates composed of 21 single family lots and 1 private street lot on 27.602 acres. Water is provided by Creedmore Maha and wastewater will be provided by on site septic.

**STAFF RECOMMENDATION**: The staff recommends approval of this resubdivision. This plan meets all applicable County, State and City of Austin LDC requirements.

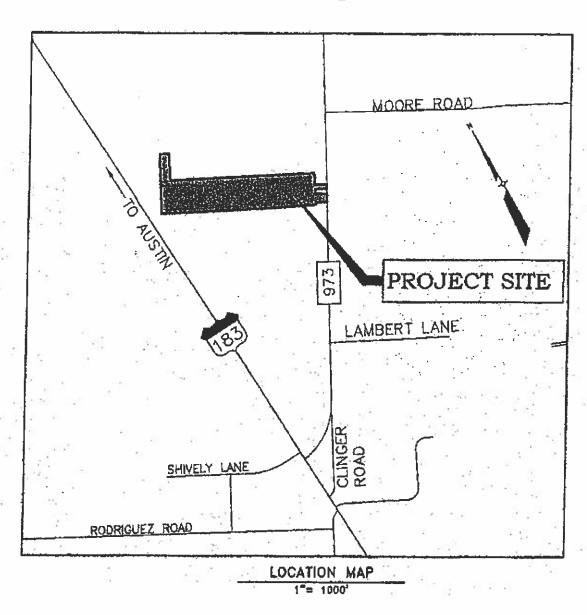
## **ZONING AND PLATTING COMMISSION ACTION:**

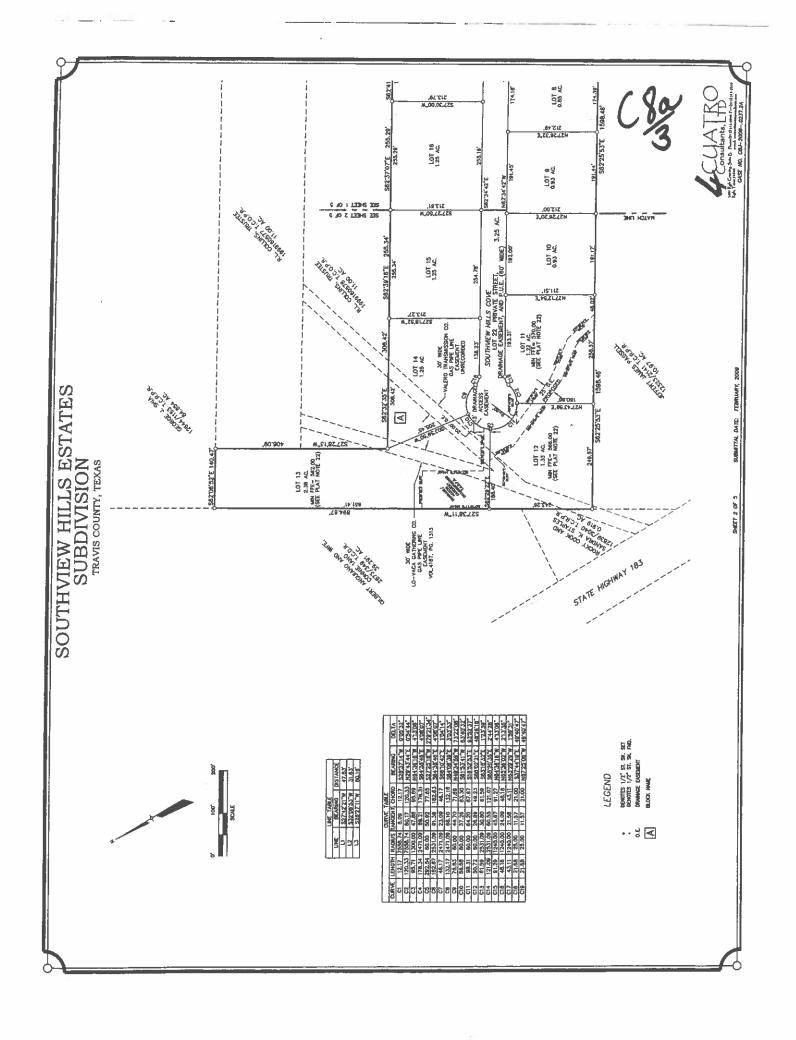
CASE MANAGER: Sarah Sumner PHONE: 854-7687

Email address: sarah.sumner@co.travis.tx.us



## Southview Hills Estates Location Map





CASE NO. C83-2006-0277.2A ELE HICHWAY FM 973 MBNIMUM FFE=561.00 LOT 1 1.52 AC. \_\_\_\_\_\_ 101 21 125 AC C18 C17 25 0.E. 182.75 107 2 0.86 AC. ۷ +01061 M\_BL00L/ZS 727.4°C SOUTHVIEW HILLS ESTATES SUBDIVISION TRAVIS COUNTY, TEXAS 10T 3 0.83 AC 226.27 H66'42'49"W 566'42'49'E <sup>당함</sup> 조 DENOTES 1/2" ST. SK. SET DENOTES 1/2" ST. SK. PRO. DRUNNEE EXEDIENT BLOCK NAME \$1818, (\$<u>1.55,52,£</u> LOT 4 0.81 AC. LEGEND \$13'80, #\$)\_\$\$,\$ē AND P.U.E. (60' MDE) .. ∄ 🔇 LOT 19 1.25 AC. LOT 5 0.63 AC. 27.602 ACRES 1 LOT 2.290 UF 1281.60
SOUTHINEW HILLS COVE
LOT Z2 PRIVATE STREET, DRAWINGE EASSMENT, AND
286.83
208.41 .98°CLZ 853.58,45.M LAND USE SUMMARY 1.02 AC. The state of the s Residental, Single F. Acreade: Pravate Street: Pravate Street: LOT 16 1.25 AC. \$12'20, 4\$3.\$1,0\$,E W-01'02'7'52 LOT 7 1.25 AC. LOT 17 1.25 AC. 234.95 S62'41'01"E 127.27 312 B4, AMBERT LANE LOT B O.R.S A.C. 847615 827515 CLINGER GAOR LOCATION MAP 673 335 48, 133.58,23.E ₽ģ 255.78 55. on ಲೈ LOT 3.24,45.E 9 30 1 13345 235 9 30 2 13345 335 .19%12 257.2750°W 215.00° 12726°20°E HATCH JINE 3.25 AC. 285.34 10T 10 383 AC. 192.00' 191.17 29 بالخذ