SUBDIVISION REVIEW SHEET

CASE NO:

C8-2008-0014.03

ZAP DATE: March 01, 2011

SUBDIVISION NAME: Wolf/Hester Preliminary Plan (Revision #3)

AREA:

.802 acres

(Matt Harris)

LOTS: (1)

APPLICANT: 183 BLW LP

AGENT: Consort, Inc.

(Bryan Moore)

ADDRESS OF SUBDIVISION: S US 183 Highway

GRIDS: F40

COUNTY: Travis

WATERSHED: Lake Creek

JURISDICTION: Full Purpose

AP N. O.S. S. E. ...

EXISTING ZONING: DR, GR, CS

NEIGHBORHOOD PLAN: N/A

PROPOSED LAND USE: Commercial-Retail

ADMINISTRATIVE WAIVERS:

VARIANCES:

SIDEWALKS:

Sidewalks will be provided on both sides of all internal streets and the subdivision side of all boundary streets.


DEPARTMENT COMMENTS:

The request is for disapproval of the Wolf/Hester Preliminary Plan (Revision #3). The subdivision is composed of (1) lots on .802 acres.

STAFF RECOMMENDATION:

The staff recommends disapproval of the Wolf/Hester Preliminary Plan (Revision #3). The plat does not meet all applicable State and City of Austin LDC requirements. Staff will continue to work with the applicant to ensure compliance.

ZAP COMMISSION ACTION:



SCALE: 1"= 100'

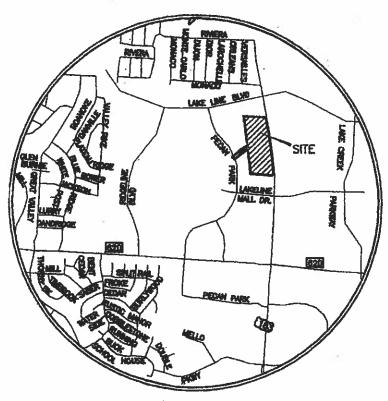
SCALE IN FEET

100 50 100

P, LP

DG 2

P.E.



LOCATION MAP N.T.S.

) WASTEWATER SYSTEM.

CORDANCE WITH THE CITY OF AUSTIN STANDARDS. PLANS AND SPECIFICATIONS

IES.

. CONSTRUCTED AND INSTALLED TO CITY OF AUSTIN STANDARDS.

SHALL NOT PROHIBIT ACCESS BY GOVERNMENTAL AUTHORITIES.

THE FAMILY AND DUPLEX CONSTRUCTION, PURSUANT TO CHAPTER 25-8-181.

IN BOTH SIDES AS SHOWN BY A DOTTED LINE ON THE FACE OF THE PLAT. RUCT THE REQUIRED SIDEWALKS MAY RESULT IN THE WITHHOLDING OF ITY COMPANY.


ELOPMENT PERMIT MUST BE OBTAINED FROM THE CITY OF AUSTIN.

iNS.



ENGINEERING AND CONSTRUCTION CONSULTANTS

P.O. BOX 18058 AUSTIN, TEXAS 78760 512-385-2911 512-385-5400 FAX info@amcdesigngroup.com



BLDG.