9

ZONING CHANGE REVIEW SHEET

CASE: C14-2010-0199 – C G & S Corral

Z.A.P. DATE: February 15, 2011

March 1, 2011 March 15, 2011

ADDRESS: 402 Corral Lane

OWNER: C G & S Construction, Inc.

(C. Wm. "Billy" Guerrero)

AGENT: Jim Bennett Consulting

(Jim Bennett)

ZONING FROM: SF-2

TO: CS-MU-CO

AREA: 1.58 acres

SUMMARY STAFF RECOMMENDATION:

The Staff's recommendation is to deny general commercial services – mixed use – conditional overlay (CS-MU-CO) combining district zoning and to maintain single family residence standard lot (SF-2) district zoning.

If zoning that is <u>less restrictive</u> than SF-3 is granted for this site, then 35 feet of right-of-way from the existing centerline of Corral Lane should be dedicated in accordance with the Transportation Criteria Manual. LDC 25-6-55(b) and (c).

ZONING & PLATTING COMMISSION RECOMMENDATION:

February 15, 2011: MEETING CANCELLED; CASE RE-NOTIFIED FOR MARCH 1, 2011

March 1, 2011: APPROVED A POSTPONEMENT BY THE APPLICANT TO MARCH 15, 2011

[C. BANKS; G. BOURGEOIS - 2ND] (6-0) 1 VACANCY ON THE COMMISSION

March 15, 2011:

ISSUES:

The Staff is requesting a postponement of the case until April 19, 2010 in order to further examine the issue of an amnesty Certificate of Occupancy.

A valid petition of 59.96% has been filed by the adjacent property owners in opposition to this rezoning request. Petition material is provided at the back of the packet.

On February 1, 2010, the Applicant submitted a site development exemption request for an amnesty certificate of occupancy for the construction sales and service use. (The purpose of an amnesty Certificate of Occupancy is to verify that the use existed prior to annexation in December 1975.) In the absence of official documentation that the use existed prior to annexation, the exemption request was denied by Staff on February 26, 2010. Several



affidavits from persons familiar with the Guerrero family and their construction business dating back to the 1960's and 1970's are attached at the back of the Staff report.

On April 19, 2010, the property owner received a Notice of Violation for lacking a Certificate of Occupancy and using SF-2 zoned property for commercial purposes.

The Applicant would like to discuss the Staff recommendation.

DEPARTMENT COMMENTS:

The subject rezoning area consists of two platted lots located approximately mid-block on Corral Lane within the Circle S Ridge subdivision. Development on the property includes a three-unit apartment building, a contractor's office, construction sales and service use, and a warehouse (SF-2). The lots to the east and west on Corral Lane consist of single family residences (SF-2; SF-3). The land across Corral Lane to the south consists of undeveloped land, a general contracting company, a class ring company and accessory parking areas (LI). To the north there are single family residences and manufactured homes (SF-2) that front on Chaparral Road. The corner lots of Chaparral Road and Corral Lane at the IH 35 service road are developed with an automobile sales business and a convenience storage use, respectively. Please refer to Exhibits A and A-1.

The Applicant has requested general commercial services – mixed use – conditional overlay (CS-MU-CO) combining district zoning as a step towards clearing the Notice of Violation. A site plan showing the improvements and customer parking areas is a subsequent step in the development process. The construction sales and services use is first permitted as a conditional use in the warehouse / limited office (W/LO) district and allowed by right in the CS district.

In consideration of the Applicants' request, the Staff examined the existing land use character, Travis County Appraisal District (TCAD) records, aerial photography and reviewed previous rezoning cases on Chaparral Road and Corral Lane from the late 1970's forward. TCAD records indicate that a single family residence was constructed on the east lot in 1963, and a second, two-story residence (presently the three-unit apartment building) was constructed on the west lot in 1974, prior to annexation. (Aerial photography and zoning maps indicate that there was a residence on the west lot by the mid-1980's although it is unclear if it contained more than one unit.) TCAD records also indicate that the warehouse structure and a detached storage structure were built in 1977.

CS zoning was requested in ten of the twelve cases as summarized in the Case Histories table that begins on Page 3. With the exception of the two corner lots located at the IH-35 frontage road and Chaparral Road / Corral Lane, all other requests for CS zoning have not been recommended by Staff on the basis that it would introduce intensive commercial zoning into an established single family residential neighborhood. To this end, Staff is unable to recommend the Applicant's request for CS zoning because the zoning and use is incompatible with the adjacent single family residences to the west and north, and would set precedent. The Circle "S" Ridge subdivision that contains the rezoning area was originally



platted for residential development, and proposes some challenges in order to redevelop with commercial uses. If CS zoning is granted, this site will have to comply with CS site development standards, which includes a 25 feet setback from SF-6 or more restrictive district and any single family residence.

The Staff recommends maintaining SF-2 zoning on the basis that any additional residential units which can be proven to have existed prior to annexation would be considered a non-conforming use. Based on TCAD records, an office / construction sales and services use may have been located on the property shortly after annexation, but the type of development, associated activities, including truck traffic and vehicle trip generation are incompatible with the surrounding residences.

EXISTING ZONING AND LAND USES:

	ZONING	LAND USES
Site	SF-2	Three-unit apartment building; Warehouse; Office; Construction sales and services
North	SF-2	Single family residences; Manufactured homes
South	LI	Class Ring company; General contractor; Parking areas
East	SF-2	Single family residences
West	SF-2	Single family residences

AREA STUDY: N/A

TIA: Is not required

WATERSHED: South Boggy Creek

DESIRED DEVELOPMENT ZONE: Yes

CAPITOL VIEW CORRIDOR: No

SCENIC ROADWAY: No

NEIGHBORHOOD ORGANIZATIONS:

26 - Far South Austin Community Association 511 - Austin Neighborhoods Council

627 - Onion Creek Homeowners Association 742 - Austin Independent School District

786 - Home Builders Association of Greater Austin

1037 - Homeless Neighborhood Association 1075 - League of Bicycling Voters

1113 - Austin Parks Foundation

1200 - Super Duper Neighborhood Objectors and Appealers Organization

1224 – Austin Monorail Project

1228 - Sierra Club, Austin Regional Group

1236 - The Real Estate Council of Austin, Inc.

SCHOOLS:

Pleasant Hill Elementary School

Bedichek Middle School

Crockett High School



CASE HISTORIES:

NUMBER	REQUEST	COMMISSION	CITY COUNCIL
C14-06-	SF-2; SF-3 to	Case withdrawn by the	Not Applicable
0135 —	CS	Applicant	
Private Mini			
Storage -			
604 and 700			
Corral Ln.;			<u>#</u>
7116 S IH			
35 Service			
Road SB			=======================================
C14-03-	SF-2; SF-3 to	To Grant LO-MU-CO with	Denied LO-MU-CO,
0092	LO-MU-CO,	the CO prohibiting access to	therefore SF-2 and SF-3 are
Hackney	as amended	Chaparral.	maintained (11-20-03).
No. 1 – 701	from CS		
Chaparral			
Road			
014.02	NO 107 CO	100 50 10 50	
C14-03-	NO-MU-CO;	Approved GR-CO with CO	Approved GR-CO for the
0091 –	SF-2 to GR-	prohibiting access to	easternmost lot only, with the
Hackney	CO, as	Chaparral Road and providing	CO for 2,000 trips and
No. 2 – 700	amended from	for a 2,000 trip limit (8-26-	prohibiting access to
Chaparral Rd., also rel.	CS	03).	Chaparral Road (11-20-03).
to C14-94-			
0084 and			
C14-99-			
0123			
C14-99-	SF-2 to CS-CO	Approved staff	Expired administratively on
0117 – 6	ST 2 to CB CO	recommendation to deny the	9-18-00.
contiguous		proposed request (Vote: 8-0-)-10-00.
lots on south	:	1, one abstention).	
side of		9-14-99.	
Chaparral			
Rd =			
C14-79-061	Interim "AA"	To Deny "C" Commercial,	Approved "AA" First Height
- 2 lots on	Residence,	First Height and Area, but to	and Area (5-17-79).
the south	First Height	Grant "A" Residence, First	
side of	and Area to	Height and Area	
Chaparral	"C"		₩
Rd.	Commercial,		
	First Height		
	and Area, as		
	amended		
C14-94-	SF-2 to NO-	Approved NO-MU-CO. The	Approved P.C.



1	NO-MU-CO to CS		
lots on the north side of Chaparral Rd., also rel. to C14-94- 0084 and C14-03- 0091		Approved staff recommendation to deny the proposed request (Vote: 8-0). (10-26-99)	Expired administratively on 11-13-00.
	NO-MU-CO; SF-2 to CS	Approved GR-CO with CO prohibiting access to Chaparral Road and providing for a 2,000 trip limit (8-26-03).	Approved GR-CO for the easternmost lot only, with the CO for 2,000 trips and prohibiting access to Chaparral Road (11-20-03).
0184 – NW corner of IH-35 and Chaparral Rd.	SF-2 to CS	Granted CS zoning (1-9-96)	Approved CS zoning (2-1-96)
- Corner of RIH-35 and III Chaparral Rd. A	nterim First Height and Area to "C" Commercial, First Height and Area	Granted "C" Commercial, First Height and Area for all of property, save and except a 10 foot strip along the westernmost and northernmost boundaries that was approved for "A" Residence, First Height and Area	Approved PC recommendation (2-14-80) Approved "C" Commercial,



– Corner of IH-35 and Corral Ln.	Residence, Interim First Height and Area to "C" Commercial, First Height and Area		First Height and Area, save and except the western 10' and the southern 25' which was approved for A" Residence, First Height and Area (5-3-79).
C14-84-232 - 304 and 308 Corral Lane	Interim "AA" First Height and Area to "A" Residence, First Height and Area, as amended	Approved "A" Residence, First Height and Area (9/5/84)	Approved "A" Residence, First Height and Area (11/15/84).

RELATED CASES:

The property is platted as Lots 32 and 33, Block A of the Circle "S" Ridge Section 1 subdivision, recorded on September 1946 (C8-1946-1780). Please refer to Exhibit B.

The property was annexed on December 21, 1975.

ABUTTING STREETS:

							Bike
Į	Name	ROW	Pavement	Class	Sidewalk?	Bus Route?	Route?
Į	Corral Lane	50 feet	20 feet	Local	No	No	No

CITY COUNCIL DATE: March 24, 2011

ACTION:

ORDINANCE READINGS: 1*

2nd

3rd

ORDINANCE NUMBER:

CASE MANAGER: Wendy Rhoades

e-mail: wendy.rhoades@ci.austin.tx.us


PHONE: 974-7719





WENDY RHOADES MANAGER:





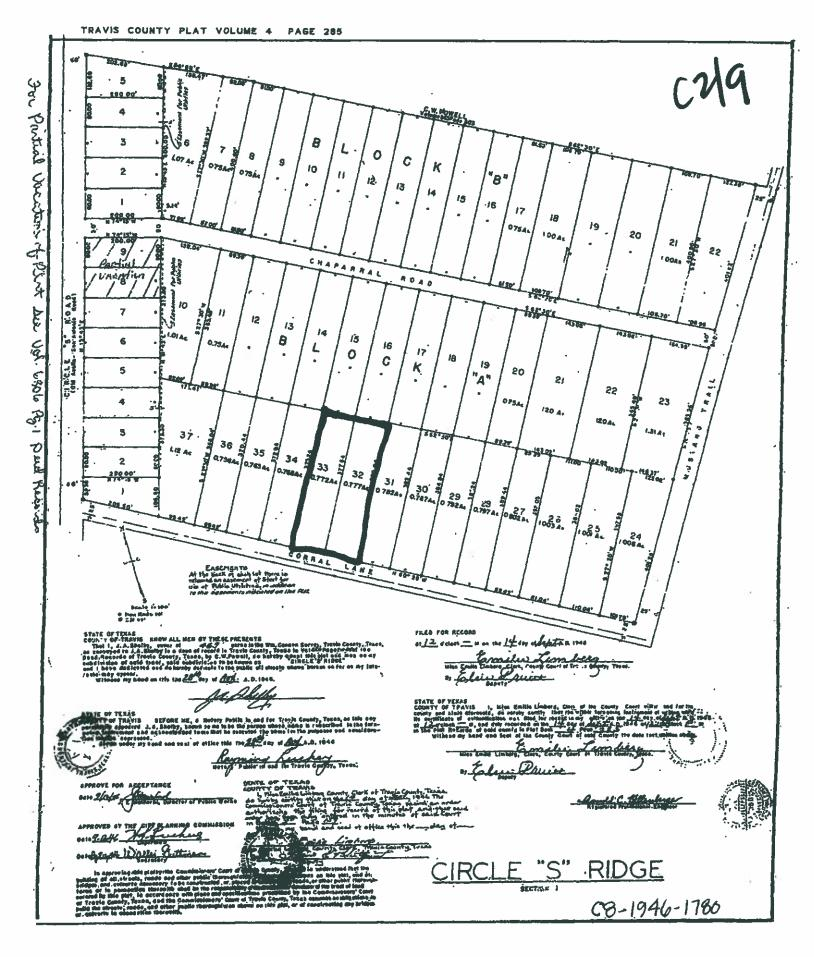


EXHIBIT B RECORDED PLAT



SUMMARY STAFF RECOMMENDATION:

The Staff's recommendation is to deny general commercial services – mixed use – conditional overlay (CS-MU-CO) district zoning and to maintain single family residence standard lot (SF-2) district zoning.

If zoning that is less restrictive than SF-3 is granted for this site, then 35 feet of right-of-way from the existing centerline of Corral Lane should be dedicated in accordance with the Transportation Criteria Manual. LDC 25-6-55(b) and (c).

BASIS FOR LAND USE RECOMMENDATION (ZONING PRINCIPLES)

1. The proposed zoning should be consistent with the purpose statement of the district sought.

Applicant's Request: The general commercial services (CS) district is intended predominantly for commercial and industrial activities of a service nature having operating characteristics or traffic service requirements generally incompatible with residential environments. The CS district is best suited for uses located at intersections of arterial roadways or arterials with collector status. The intention is to promote safe and efficient use of transportation facilities. MU – Mixed Use combining district is intended for combination with selected base districts, in order to permit any combination of office, retail, commercial, and residential uses within a single development.

Staff recommendation: The single family residence standard lot (SF-2) district is intended for a moderate density single-family residential use on a lot that is a minimum of 5,750 square feet. This district is appropriate for existing single-family neighborhoods having moderate sized lots or to new development of single-family housing areas with minimum land requirements.

2. Zoning changes should promote compatibility with adjacent and nearby uses.

The Staff recommends maintaining SF-2 zoning on the basis that any additional residential units which can be proven to have existed prior to annexation would be considered a non-conforming use. Based on TCAD records, an office / construction sales and services use may have been located on the property after annexation, but the type of development, associated activities, including truck traffic and vehicle trip generation are incompatible with the surrounding residences.

EXISTING CONDITIONS

Site Characteristics

The site consists of a three-unit apartment building, an office and construction sales and service use, and a warehouse.



Impervious Cover

Within the South Boggy Creek watershed, the maximum impervious cover allowed by the CS zoning district would be 80%, which is based on the more restrictive watershed regulations.

Environmental

The site is not located over the Edwards Aquifer Recharge Zone. The site is in the Desired Development Zone. The site is in the South Boggy Creek Watershed of the Colorado River Basin, which is classified as a Suburban Watershed by Chapter 25-8 of the City's Land Development Code. Under current watershed regulations, development or redevelopment on this site will be subject to the following impervious cover limits:

Development Classification	% of Net Site Area	% with Transfers
Single-Family	50%	60%
(minimum lot size 5750 sq. ft.)		
Other Single-Family or Duplex	55%	60%
Multifamily	60%	70%
Commercial	80%	90%

According to flood plain maps there is no floodplain within or adjacent to the project boundary.

Standard landscaping and tree protection will be required in accordance with LDC 25-2 and 25-8 for all development and/or redevelopment.

Trees will likely be impacted with a proposed development associated with this rezoning case. Please be aware that an approved rezoning status does not eliminate a proposed development's requirements to meet the intent of the tree ordinances. If further explanation or specificity is needed, please contact the City Arborist at 974-1876. At this time, site specific information is unavailable regarding other vegetation, areas of steep slope, or other environmental features such as bluffs, springs, canyon rimrock, caves, sinkholes, and wetlands.

Under current watershed regulations, development or redevelopment on this site will be subject to the following water quality control requirements:

 Structural controls: Sedimentation and filtration basins with increased capture volume and 2 year detention.

Transportation

Dedicate 35 feet of right-of-way from the existing centerline of Corral Lane in accordance with the Transportation Criteria Manual. LDC, 25-6-55(b),(c). Provide a set of sealed field notes showing right-of-way to be dedicated. Field notes must be verified before the deed is recorded.



A traffic impact analysis was waived for this case because the applicant agreed to limit the intensity and uses for this development. If the zoning is granted, development should be limited through a conditional overlay to less than 2,000 vehicle trips per day. [LDC, 25-6-117]

Water and Wastewater

The landowner intends to serve the site with City of Austin water and wastewater utilities. The landowner, at own expense, will be responsible for providing any water and wastewater utility improvements, offsite main extensions, utility relocations and or abandonments required by the land use. The water and wastewater utility plan must be reviewed and approved by the Austin Water Utility for compliance with City criteria. All water and wastewater construction must be inspected by the City of Austin. The landowner must pay the City inspection fee with the utility construction. The landowner must pay the tap and impact fee once the landowner makes an application for a City of Austin water and wastewater utility tap permit.

Site Plan and Compatibility Standards

After rezoning, the abutting lot lines for properties zoned or used for single family use will trigger compatibility setbacks and will limit height of any proposed projects.

The site is subject to compatibility standards. Along the north, east and west property lines, the following standards apply:

- · No structure may be built within 25 feet of the property line.
- \cdot No structure in excess of two stories or 30 feet in height may be constructed within 50 feet of the property line.
- · No structure in excess of three stories or 40 feet in height may be constructed within 100 feet of the property line.
- · No parking or driveways are allowed within 25 feet of the property line.
- · In addition, a fence, berm, or dense vegetation must be provided to screen adjoining properties from views of parking, mechanical equipment, storage, and refuse collection.

Additional design regulations will be enforced at the time a site plan is submitted.

Any new development is subject to Subchapter E. Design Standards and Mixed Use. Additional comments will be made when the site plan is submitted.

THE STATE OF TEXAS	}
COUNTY OF TRAVIS	}

That I LESTER CONLEY, being the chief financial officer for Capital Company, located at 8723 North Lamar Blvd, Austin, TX 78753 which has been in business since 1960, on my oath deposes and say that:

"I am very familiar with the use and history of the property located at 402 Corral Lane, Austin, Travis County, Texas 78745.

I have known the Guerrero family and the current CG&S Construction, Inc. remodeling business since 1963 through the present time being 2010. Since 1963 to the present I have supplied sheet metal supplies to the Guerrero family and their business at their present location at 402 Corral Lane which they used as their construction and remodeling business.

They continue to this date to use the property and the improvements to store construction supplies, equipment and all other items necessary for the business, including working from this property.

To my knowledge by my doing business with the Guerrero family that they openly did and still use the property for the pursuance of the construction sales and service business since I started doing business with them in 1964"


Dated: August

2010.

LESTER CONLEY

SWORN TO AND SUBSCRIBED BEFORE ME by LESTER CONLEY this ______ day of August, 2010 to certify which witness my hand and seal of office.

Notary Public in and for the State of Texas



THE STATE OF TEXAS	}	
COUNTY OF TRAVIS	}	

<u>AFFIDAVIT</u>

That I, RICHARD J. LaFUENTE, presently residing at 6106 Club Terrace, Austin, Texas 78741 on my oath deposes and say that:

"I am very familiar with the use and history of the property located at 402 Corral Lane, Austin, Travis County, Texas 78745.

From the years 1972 through 1980 I was the lead carpenter for the Guerrero family that operated their construction and remodeling business from the property at 402 Corral Lane.

When I stared working as a lead carpenter in 1972 they were operating their construction sales and service business as sole proprietors from this property. They used the property and the improvements to store construction supplies, equipment and all other items necessary for the business, including working from this property. When I lest in 1980 the use of the property at 402 Corral Lane had not changed.

To my knowledge by my working for the Guerrero family that they openly did and still use the property since 1972 for the pursuance of the construction sales and service business."

Dated: August 13th b 201

RICHARD J. LARUENCE

SWORN TO AND SUBSCRIBED BEFORE ME by RICHARD J.

LaFUENTE this day of August, 2010 to certify which witness my hand

and seal of office.

Notary Public in and for the State of Texas

OOLORES G. DAVIS MY COMMISSION EXPIRES CUTTOBER 27, 2010



THE STATE OF TEXAS	}
COUNTY OF TRAVIS	}

<u>AFFIDAVIT</u>

That I JERRY BYRUM, being the sales director for Ferguson Enterprises, Inc., located at 700 St. Elmo Road, Austin, Texas 78745 on my oath deposes and say that:

"I am very familiar with the use and history of the property located at 402 Corral Lane, Austin, Travis County, Texas 78745.

I have known the Guerrero family and the current CG&S Construction, Inc. remodeling business since 1963 through the present time being 2010. Since 1963 I have supplied plumbing supplies to the Guerrero family and their business at their present location at 402 Corral Lane which they used as their construction and remodeling business.

They continue to this date to use the property and the improvements to store construction supplies, equipment and all other items necessary for the business, including working from this property.

To my knowledge by my doing business with the Guerrero family that they openly did and still use the property for the pursuance of the construction sales and service business since I started doing business with them in 1964"

Dated: August _____/Z____, 2010.

JERRY BYRUM

SWORN TO AND SUBSCRIBED BEFORE ME by JERRY BYRUM this day of August, 2010 to certify which witness my hand and seal of office.

Notary Public in and for the State of Texas

DOLORES G. DAVIS
MY COMMISSION EXPIRES
OUTGOIN 27, 2010

THE STATE OF TEXAS	}
COUNTY OF TRAVIS	}

That I STEVE SCHUTZE, being the owner of The Schutze Agency, an insurance business, located at 1101 South Congress Avenue, Austin, Texas on my oath deposes and say that:

"I am very familiar with the use and history of the property located at 402 Corral Lane, Austin, Travis County, Texas 78745.

From the years 1970 through 1995 I placed general liability insurance for the Guerrero's and their company CG& S Construction, Inc. which was owned by the Guerrero family that operated their construction and remodeling business from the property at 402 Corral Lane.

In or about 1970 to my knowledge they were operating their construction sales and service business as sole proprietors from this property. They used the property and the improvements to store construction supplies, equipment and all other items necessary for the business, including working from this property. In 1987 they incorporated into CG& S Construction, Inc., with the CG&S standing for Clarence Guerrero and sons.

To my knowledge by my doing business with the Guerrero family that they openly did and still use the property for the pursuance of the construction sales and service since I started doing business with them in 1970. "

Dated: August 10th, 2010.

Stan Schutze

SWORN TO AND SUBSCRIBED BEFORE ME by STEVE SCHUTZE this 10^{1/2} day of August, 2010 to certify which witness my hand and seal of office.

Notary Public in and for the State of Texas

THE STATE OF TEXAS	}
COUNTY OF TRAVIS	}

That we GENE BLUMEYER and JOYCE BLUMEYER, presently residing at 508 Corral Lane, Austin, Travis County, Texas 78745 on our oath deposes and say that:

"We have been residing at 508 Corral Lane, Austin, Travis County, Texas 78745 continuously since the year 1967.

We are familiar with the Guerrero family and their construction businesses that they have operated continuously from and at 402 Corral Lane since we have been their neighbors since 1967. This included the use of the residence that was on the property in 1967, as well as their continued use of the property since 1967 to the present to use the property and the improvements to store construction supplies, equipment, other items necessary for the business, including working from this property as construction offices.

We are aware of the fact that an application of amnesty is being applied for by The Warrior Company, a Texas limited partnership owned by William and Mary Guerrero of this Guerrero family. We also have no objection as a neighbor residing by the subject property of such application.

Therefore to our knowledge as stated in this Affidavit from 1967 to the present the property at 402 Corral Lane has always been owned and operated openly by the Guerrero family for the pursuance of the construction sales and sorvice business."


Dated: August 10

/ c

GENE BLUMEYER

JOYCE BLUMEYER

SWORN TO AND SUBSCRIBED BEFORE ME by GENE B this day of August, 2010 to certify which witness my han	
office.	ia ana segi oi
Dolnes & Davis	
Notary Public in and for the State of Texas	
DOLORES G, DAVIS MY COMMISSION EXPIRES OCTOBER 27, 2010	
CONTRACTOR STATE STATE OF THE S	
SWORN TO AND SUBSCRIBED BEFORE ME by BLUMEYER this day of August, 2010 to certify which hand and seal of office.	JOYCE witness my
Notary Public in and for the State of Texas	
rotary rupite in and for the Blate of Texas	



THE STATE OF TEXAS	}
COUNTY OF TRAVIS	}

On this day CLARENCE GUERRERO and STELLA GUERRERO, being husband and wife ("Affiants"), whose present address is at 1401 Rich Lanc, Buda, Hays County, Texas 78610 on our oath deposes and says that:

"We are the original owners of the property known as 402 Corral Lane, Austin, Travis County, Texas for which an application of amnesty is being applied for by The Warrior Company., a Texas limited partnership.

That we purchased the property on October 22, 1959, with a certified copy of the Deed attached hereto as Exhibit Λ .

That in 1963 we built a residence on the property and at that time we started a construction sales and service business as sole proprietors from this residence. We used the property and the improvements thereafter to store construction supplies, equipment and all other items necessary for the business, including working from this property. In 1987 on the advice of Theodore E. Comsudi, Attorney at Law, whose present address is at 5806 Mesa Drive, Suite 330, Austin, Texas 78731, after reviewing our personal income returns and this sole proprietorship listed on Schedule C of our return he advised us that it would be better if we incorporated this business located at 402 Corral Lane, Austin, Travis County, Texas 78745.

The business was incorporated on July 1, 1987 with us and our sons as the owners as CG&S Construction, Inc., being for Clarence Guerrero & Sons,

From 1963 to the present the property has always been owned and operated openly by our family for the pursuance of the construction sales and service. The use of this property for these purposes has been continuance since 1963 and well before the City of Austin annexation date of December 31, 1975.

Furthermore we had an employee being RICHARD LAFUENTE, who worked for us at this business property in this construction business from 1963 until 1975, who is still alive and residing at 4106 Club Terrace Montopolis. "Dated: May August 11, 2010. Aushu, \$\overline{\pi}\$. 76741

CLARENCE GUERRERO STELLA GUERRERO
SWORN TO AND SUBSCRIBED BEFORE ME by CLARENCE GUERRERO this day of May, 2010 to certify which witness my hand and seal of office. Low Jan Low My COMMISSION EXPIRES OCTOBER 27, 8010 Notary Public in and for the State of Texas
SWORN TO AND SUBSCRIBED BEFORE ME by STELLA GUERRERO this



THE STATE OF TEXAS }
COUNTY OF TRAVIS }

AFFIDAVIT

That I DARLENE MERCER presently residing at 6801 Circle S Road, Austin, Travis County, Texas 78745 on my oath deposes and say that:

"I have been residing at 6801 Circle S Road, Austin, Travis County, Texas 78745 continuously since 1959 and am a neighbor to the property located at 402 Corral Lanc, Austin, Texas 78745.

I am familiar with the Guerrero family and their construction business that they have operated continuously from and at 402 Corral Lane since I have been their neighbor since the 1950's. This included the use of the residence that was on the property in 1963, as well as their continued use of the property since 1963 to the present to use the property and the improvements to store construction supplies, equipment, other items necessary for the business.

Furthermoro I have hired them on several occasions for remodeling projects.

I am aware of the fact that an application of amnesty is being applied for by The Warrior Company, a Texas limited partnership owned by William and Mary Guerrero of this Guerrero family. I also have no objection as a neighbor residing by the subject property of such application.

Therefore to my knowledge as stated in this Affidavit that prior to 1975 and to the present the property at 402 Corral Lane has always been owned and operated openly by the Guerrero family for the pursuance of the construction sales and service business."


Dated: August 16, 2010.

Darlene Mercer

DARLENE MERCER

SWORN TO AND SUBSCRIBED BEFORE ME by DARLENE MERCER this // day of August, 2010 to certify which witness my hand and seal of office.

Notary Public in and for the State of Texas



THE STATE OF TEXAS	}
COUNTY OF TRAVIS	}

That I ELSIE THEIM presently residing at 504 Corral Lane, Austin, Travis County, Texas 78745 on my oath deposes and say that:

"I have been residing at 504 Corral Lane, Austin, Travis County, Texas 78745 continuously since the 1950's.

I am familiar with the Guerrero family and their construction business that they have operated continuously from and at 402 Corral Lanc since I have been their neighbor since the 1950's. This included the use of the residence that was on the property in 1963, as well as their continued use of the property since 1963 to the present to use the property and the improvements to store construction supplies, equipment, and other items necessary for the business.

I am aware of the fact that an application of amnesty is being applied for by The Warrior Company, a Texas limited partnership owned by William and Mary Guerrero of this Guerrero family. I also have no objection as a neighbor residing by the subject property of such application.

Therefore to my knowledge as stated in this Affidavit from 1963 to the present the property at 402 Corral Lane has always been owned and operated openly by the Guerrero family for the pursuance of the construction sales and service business."

Dated: August 16, 2010.

SWORN TO AND SUBSCRIBED BEFORE ME by ELSIE THEIM this day of August, 2010 to certify which witness my hand and seal of

office.

Notary Public in and for the State of Texas

DOLORES G. DAVIS
MY COMMISSION EXPIRES
OCTOBRIS, 2019

THE STATE OF TEXAS	}
COUNTY OF TRAVIS	}

That we TOMMIE HAFFELDER, being a former member of the Austin, Texas police department from 1971 through 1995, and MARGARET HAFFELDER, presently residing at 265 Union Chapel Road, Codar Creek, Texas 78612 on our oath deposes and say that:

"We are familiar with the Guerrero family and their construction businesses that they have operated continuously from and at 402 Corral Lane since we have known them prior to 1975. This included the use of the residence that was on the property in 1967, as well as their continued use of the property since 1967 to the present to use the property and the improvements to store construction supplies, equipment, other items necessary for the business, including working from this property as construction offices.

We are aware of the fact that an application of amnesty is being applied for by The Warrior Company, a Texas limited partnership owned by William and Mary Guerrero of this Guerrero family.


Therefore to our knowledge as stated in this Affidavit from 1967 to the present the property at 402 Corral Lane has always been owned and operated openly by the Guerrero family for the pursuance of the construction sales and service business."

Dated: August /6 , 2010.

MARGARET HAFFELDER	
SWORN TO AND SUBSCRIBED BEFORE ME by TOMMI 16 day of August, 2010 to certify which witness my hand and so Notary Public in and for the State of Texas	CE HAFFELDER this all of office. OOLORES G. DAVIS MY COMMUNION EXPIRES DISTORDER P. AD10

SWORN TO AND SUBSCRIBED BEFORE ME by MARGARET HAFFELDER this day of August, 2010 to certify which witness my hand and scal of office.

Notary Public in and for the State of Texas



This zoning/rezoning request will be reviewed and acted upon at two public hearings: before the Land Use Commission and the City Council. Although applicants and/or their agent(s) are expected to attend a public hearing, you are not required to attend. However, if you do attend, you have the opportunity to speak FOR or AGAINST the proposed development or change. You may also contact a neighborhood or environmental organization that has expressed an interest in an application affecting your neighborhood.

During its public hearing, the board or commission may postpone or continue an application's hearing to a later date, or may evaluate the City staff's recommendation and public input forwarding its own recommendation to the City Council. If the board or commission announces a specific date and time for a postponement or continuation that is not later than 60 days from the announcement, no further notice is required.

During its public hearing, the City Council may grant or deny a zoning request, or rezone the land to a less intensive zoning than requested but in no case will it grant a more intensive zoning.

However, in order to allow for mixed use development, the Council may add the MIXED USE (MU) COMBINING DISTRICT to certain commercial districts. The MU Combining District simply allows residential uses in addition to those uses already allowed in the seven commercial zoning districts. As a result, the MU Combining District allows the combination of office, retail, commercial, and residential uses within a single development.

For additional information on the City of Austin's land development process, visit our website:

www.ci.austin.tx.us/development

comments should include the board or commission's name, the scheduled Sam in favor Written comments must be submitted to the board or commission (or the date of the public hearing, and the Case Number and the contact person contact person listed on the notice) before or at a public hearing. Your Public Hearing: Mar. 1, 2011, Zoning and Platting Commission If you use this form to comment, it may be returned to: Mar. 24, 2011, City Council Planning & Development Review Department gted by this appliqation Contact: Wendy Rhoades, 974-7719 Case Number: C14-2010-0199 ignature Maytime Telephone 5/2 Your Name (please print) Austin, TX 78767-8810 listed on the notice. Your address(es) aff) JANET Wendy Rhoades City of Austin P. O. Box 1088 Comments:

Rhoades, Wendy

From: Jose

Jose Antu-

Sent:

Sunday, December 19, 2010 12:24 PM

To:

Rhoades, Wendy

Cc:

Will Larson

Subject: Rezoning at 402 cirral Ln.

Wendy Rhoades.

I have concerns with this rezoning, the streets around here are narrow and do not have sidewalks. Guerrero has a construction company and I have seen dump trucks go through our streets (I do not know if they are related to his business) and an increase number of other vehicles trying to avoid wm Cannon and Congress during traffic rush hours. Unfortunately this is usually the same time that some of our children are walking to school at Pleasant Hill Elementary or others that live in the duplexes walking to the bus stop at Circle S and Wm. Cannon. Circle S is already too dangerous for pedestrians (Too narrow, no sidewalks and speeding traffic; speed limit is 30mph few obey the limit police do not police) so any additional traffic will only add to the problems we already have. The narrow streets around this area do lend themselves for any additional traffic. Please do not allow this zoning change with the infrastructure the way it is.

Jose Antu 7103 Circle S Road Austin, TX 78745 C2/25

This zoning/rezoning request will be reviewed and acted upon at two public hearings: before the Land Use Commission and the City Council. Although applicants and/or their agent(s) are expected to attend a public hearing, you are not required to attend. However, if you do attend, you have the opportunity to speak FOR or AGAINST the proposed development or change. You may also contact a neighborhood or environmental organization that has expressed an interest in an application affecting your neighborhood.

During its public hearing, the board or commission may postpone or continue an application's hearing to a later date, or may evaluate the City staff's recommendation and public input forwarding its own recommendation to the City Council. If the board or commission announces a specific date and time for a postponement or continuation that is not later than 60 days from the announcement, no further notice is required.

During its public hearing, the City Council may grant or deny a zoning request, or rezone the land to a less intensive zoning than requested but in no case will it grant a more intensive zoning.

However, in order to allow for mixed use development, the Council may add the MIXED USE (MU) COMBINING DISTRICT to certain commercial districts. The MU Combining District simply allows residential uses in addition to those uses already allowed in the seven commercial zoning districts. As a result, the MU Combining District allows the combination of office, retail, commercial, and residential uses within a single development.

For additional information on the City of Austin's land development process, visit our website:

www.ci.austin.tx.us/development

Austin, TX 78767-8810

or commission (or the public hearing. Your n's name, the scheduled and the contact person ng Commission	☐ I am in favor	2/9/U	is the alles by	CNI
written comments must be submitted to the board or commission (or the contact person listed on the notice) before or at a public hearing. Your comments should include the board or commission's name, the scheduled date of the public hearing, and the Case Number and the contact person listed on the notice. Case Number: C14-2010-0199 Contact: Wendy Rhoades, 512-974-7719 Public Hearing: Feb. 15, 2011, Zoning & Platting Commission Mar. 24, 2011, City Council	HRACH Sovertond St. Your Name (please print) Tool (wile S Ref. Your address(es) affected by this application	Daytime Telephone: 470-4230	comments: This wielput mue parties warrand hoads This has energy business (I home by and the weight	If you use this form to comment, it may be returned to: City of Austin Planning & Development Review Department Wendy Rhoades P. O. Box 1088

This zoning/rezoning request will be reviewed and acted upon at two public hearings: before the Land Use Commission and the City Council. Although applicants and/or their agent(s) are expected to attend a public hearing, you are not required to attend. However, if you do attend, you have the opportunity to speak FOR or AGAINST the proposed development or change. You may also contact a neighborhood or environmental organization that has expressed an interest in an application affecting your neighborhood.

During its public hearing, the board or commission may postpone or continue an application's hearing to a later date, or may evaluate the City staff's recommendation and public input forwarding its own recommendation to the City Council. If the board or commission announces a specific date and time for a postponement or continuation that is not later than 60 days from the announcement, no further notice is required.

During its public hearing, the City Council may grant or deny a zoning request, or rezone the land to a less intensive zoning than requested but in no case will it grant a more intensive zoning.

However, in order to allow for mixed use development, the Council may add the MIXED USE (MU) COMBINING DISTRICT to certain commercial districts. The MU Combining District simply allows residential uses in addition to those uses already allowed in the seven commercial zoning districts. As a result, the MU Combining District allows the combination of office, retail, commercial, and residential uses within a single development.

For additional information on the City of Austin's land development process, visit our website:

www.ci.austin.tx.us/development

Written comments must be submitted to the board or common contact person listed on the notice) before or at a public hearners should include the board or commission's nam date of the public hearing, and the Case Number and the clisted on the notice. Case Number: C14-2010-0199 Contact: Wendy Rhoades, 512-974-7719 Public Hearing: Feb. 15, 2011, Zoning & Platting Common: War. 24, 2011, City Council Mar. 24, 2011, City Council Mar. 24, 2011, City Council Mar. 24, 2011, City Council Cour Name (please print) All Chapanael PE Comments: Mis application Comments: Mis Livel See Mar. Comments: Mis Common to comment, it may be returned to: City of Austin Planning & Development Review Department Planning & Development Review Department Wendy Rhoades P. O. Box 1088 Austin, TX 78767-8810	mission (or the earing. Your e, the scheduled ontact person	J am in favor Ø I object	2/9/11 Date	on Just	Cयस
	Written comments must be submitted to the board or commission (or the contact person listed on the notice) before or at a public hearing. Your comments should include the board or commission's name, the scheduled date of the public hearing, and the Case Number and the contact person listed on the notice. Case Number: C14-2010-0199 Contact: Wendy Rhoades, 512-974-7719 Public Hearing: Feb. 15, 2011, Zoning & Platting Commission Mar. 24, 2011, City Council		1 hr. 30	This will put these Man this will be the long and this will be the long extrain.	If you use this form to comment, it may be returned to: City of Austin Planning & Development Review Department Wendy Rhoades P. O. Box 1088 Austin, TX 78767-8810

This zoning/rezoning request will be reviewed and acted upon at two public hearings: before the Land Use Commission and the City Council. Although applicants and/or their agent(s) are expected to attend a public hearing, you are not required to attend. However, if you do attend, you have the opportunity to speak FOR or AGAINST the proposed development or change. You may also contact a neighborhood or environmental organization that has expressed an interest in an application affecting your neighborhood.

During its public hearing, the board or commission may postpone or continue an application's hearing to a later date, or may evaluate the City staff's recommendation and public input forwarding its own recommendation to the City Council. If the board or commission announces a specific date and time for a postponement or continuation that is not later than 60 days from the announcement, no further notice is required.

During its public hearing, the City Council may grant or deny a zoning request, or rezone the land to a less intensive zoning than requested but in no case will it grant a more intensive zoning.

However, in order to allow for mixed use development, the Council may add the MIXED USE (MU) COMBINING DISTRICT to certain commercial districts. The MU Combining District simply allows residential uses in addition to those uses already allowed in the seven commercial zoning districts. As a result, the MU Combining District allows the combination of office, retail, commercial, and residential uses within a single development.

For additional information on the City of Austin's land development process, visit our website:

Planning & Development Review Department

Wendy Rhoades

P. O. Box 1088

City of Austin

Austin, TX 78767-8810

www.ci.austin.tx.us/development

Written comments must be submitted to the board or commission (or the contact person listed on the notice) before or at a public hearing. Your comments should include the board or commission's name, the scheduled date of the public hearing, and the Case Number and the contact person listed on the notice.	Case Number: C14-2010-0199 Contact: Wendy Rhoades, 512-974-7719 Public Hearing: Feb. 15, 2011, Zoning & Platting Commission Mar. 24, 2011, City Council	Heart Suse Rord 5R. I am in favor Your Name (please print)	s(es) affected by this application	Davine Telembone 40-423	Comments: The will put in much the	has manow hoads - This mes week	order and this will just and to the	0	
> 0 0 d ii	202	To The Control of the	Your		Com	37	308		144

0429

February 10, 2011 To: City Council Re: C14-2010-0199

We, the undersigned owners of property affected by the requested zoning change descirbed in the referenced file, do hereby protest against any change of the Land Development Code which would zone the property to any classification other than SF-2.

Currently there is an ongoing commercial business(es) and rental property at this address that is in court/ violation with Code Compliance. There have been several calls to 911 regarding the traffic and

the noise generated by the business and the tenants. Since this is already a business and rental property, we ask that they be made to comply with the current zoning of SF-2 and that it remain that way.

Thank you, Mary Saucedo 308 Corral Ln. Austin, Texas 78745 512-443-2077

<u>N</u>	ame Address	Signature
1.	Liene Blumayer 508 Consa	Jen & lument
<u>2.</u>	Joy Ce Blumeyer Spur	
<u>3.</u>	Hindrew hompson Hadeway U.C.	goo Gorrallado
4-	JEERS ANKEENEUR GREALLANE	the fan onger
<u>5.</u>	ANT MASTA CAIS MARGOOT CORRELIN	
<u>6.</u>	Stepen Cover Cover 700 Cornel W	
<u>7</u> ,	Jaile (non 300 Cornel	In Frik Cross
<u> 8.</u>	ELSIE E THIEM 504	COARAL LANE Elsie & Threm
9	Ook Mouther 200 Coval	in our Houthland
10	Dan OGraby 315 Chapa	really. Thent Braky
11.	Mary Saucedu 308 Corral	May Savelo
Alamo Title Comp	Jeonie O Brady 305 Chaparral 401 Joto 13+14	
	She owns bath properties	

This zoning/rezoning request will be reviewed and acted upon at two public hearings: before the Land Use Commission and the City Council. Although applicants and/or their agent(s) are expected to attend a public hearing, you are not required to attend. However, if you do attend, you have the opportunity to speak FOR or AGAINST the proposed development or change. You may also contact a neighborhood or environmental organization that has expressed an interest in an application affecting your neighborhood.

During its public hearing, the board or commission may postpone or continue an application's hearing to a later date, or may evaluate the City staff's recommendation and public input forwarding its own recommendation to the City Council. If the board or commission announces a specific date and time for a postponement or continuation that is not later than 60 days from the announcement, no further notice is required.

During its public hearing, the City Council may grant or deny a zoning request, or rezone the land to a less intensive zoning than requested but in no case will it grant a more intensive zoning.

However, in order to allow for mixed use development, the Council may add the MIXED USE (MU) COMBINING DISTRICT to certain commercial districts. The MU Combining District simply allows residential uses in addition to those uses already allowed in the seven commercial zoning districts. As a result, the MU Combining District allows the combination of office, retail, commercial, and residential uses within a single development.

For additional information on the City of Austin's land development process, visit our website:

www.ci.austin.tx.us/development

☐ I am in favor comments should include the board or commission's name, the scheduled Written comments must be submitted to the board or commission (or the date of the public hearing, and the Case Number and the contact person contact person listed on the notice) before or at a public hearing. Your #Tobject Public Hearing: Mar. 1, 2011, Zoning and Platting Commission 1-17-Mar. 24, 2011, City Council Your address(es) affected by this application Contact: Wendy Rhoades, 974-7719 185-14h Case Number: C14-2010-0199 Signatu me 302 Chapacca Vour Name (please print) listed on the notice. Daytime Telephone: Comments: 24,

If you use this form to comment, it may be returned to: City of Austin
Planning & Development Review Department
Wendy Rhoades
P. O. Box 1088
Austin, TX 78767-8810



This zoning/rezoning request will be reviewed and acted upon at two public hearings: before the Land Use Commission and the City Council. Although applicants and/or their agent(s) are expected to attend a public hearing, you are not required to attend. However, if you do attend, you have the opportunity to speak FOR or AGAINST the proposed development or change. You may also contact a neighborhood or environmental organization that has expressed an interest in an application affecting your neighborhood.

During its public hearing, the board or commission may postpone or continue an application's hearing to a later date, or may evaluate the City staff's recommendation and public input forwarding its own recommendation to the City Council. If the board or commission announces a specific date and time for a postponement or continuation that is not later than 60 days from the announcement, no further notice is required.

During its public hearing, the City Council may grant or deny a zoning request, or rezone the land to a less intensive zoning than requested but in no case will it grant a more intensive zoning.

However, in order to allow for mixed use development, the Council may add the MIXED USE (MU) COMBINING DISTRICT to certain commercial districts. The MU Combining District simply allows residential uses in addition to those uses already allowed in the seven commercial zoning districts. As a result, the MU Combining District allows the combination of office, retail, commercial, and residential uses within a single development.

For additional information on the City of Austin's land development process, visit our website:

If you use this form to comment, it may be returned to:

Planning & Development Review Department

Wendy Rhoades

P. O. Box 1088

City of Austin

Austin, TX 78767-8810

www.ci.austin.tx.us/development

Comments: need hond now by and to marrow Ormuletia comments should include the board or commission's name, the scheduled ☐ I am in favor Written comments must be submitted to the board or commission (or the date of the public hearing, and the Case Number and the contact person contact person listed on the notice) before or at a public hearing. Your 11-12-8 ☐ I object Public Hearing: Feb. 15, 2011, Zoning & Platting Commission Mar. 24, 2011, City Council Contact: Wendy Rhoades, 512-974-7719 Your address(es) affected by this application Thellie 444 536 Signature Case Number: C14-2010-0199 Kinda Voungblood 302 Chaparra Commencelles Your Name (please prind listed on the notice. Daytime Telephone:

This zoning/rezoning request will be reviewed and acted upon at two public hearings: before the Land Use Commission and the City Council. Although applicants and/or their agent(s) are expected to attend a public hearing, you are not required to attend. However, if you do attend, you have the opportunity to speak FOR or AGAINST the proposed development or change. You may also contact a neighborhood or environmental organization that has expressed an interest in an application affecting your neighborhood.

During its public hearing, the board or commission may postpone or continue an application's hearing to a later date, or may evaluate the City staff's recommendation and public input forwarding its own recommendation to the City Council. If the board or commission announces a specific date and time for a postponement or continuation that is not later than 60 days from the announcement, no further notice is required.

During its public hearing, the City Council may grant or deny a zoning request, or rezone the land to a less intensive zoning than requested but in no case will it grant a more intensive zoning.

However, in order to allow for mixed use development, the Council may add the MIXED USE (MU) COMBINING DISTRICT to certain commercial districts. The MU Combining District simply allows residential uses in addition to those uses already allowed in the seven commercial zoning districts. As a result, the MU Combining District allows the combination of office, retail, commercial, and residential uses within a single development.

For additional information on the City of Austin's land development process, visit our website:

www.ci.austin.tx.us/development

or commission (or the public hearing. Your n's name, the scheduled nd the contact person	ing Commission I am in favor	2/2/4 Date	Marone Well brown	C2/32
Written comments must be submitted to the board or commission (or the contact person listed on the notice) before or at a public hearing. Your comments should include the board or commission's name, the scheduled date of the public hearing, and the Case Number and the contact person listed on the notice. Case Number: C14-2010-0199 Contact: Wendy Rhoades, 974-7719	Public Hearing: Mar. 1, 2011, Zoning and Platting Commission Mar. 24, 2011, City Council Mar. 24, 2011, City Council Mar. 1, 2011, City Council Mar. 1, 2011, Zoning and Platting Commission Mar. 24, 2011, City Council Mar. 25, 2011, City Council Mar.	Your address(es) affected by this application Your address(es) affected by this application Signature Signature HULL 2024	Comments: These roads are to	If you use this form to comment, it may be returned to: City of Austin Planning & Development Review Department Wendy Rhoades P. O. Box 1088 Austin, TX 78767-8810

This zoning/rezoning request will be reviewed and acted upon at two public hearings: before the Land Use Commission and the City Council. Although applicants and/or their agent(s) are expected to attend a public hearing, you are not required to attend. However, if you do attend, you have the opportunity to speak FOR or AGAINST the proposed development or change. You may also contact a neighborhood or environmental organization that has expressed an interest in an application affecting your neighborhood.

During its public hearing, the board or commission may postpone or continue an application's hearing to a later date, or may evaluate the City staff's recommendation and public input forwarding its own recommendation to the City Council. If the board or commission announces a specific date and time for a postponement or continuation that is not later than 60 days from the announcement, no further notice is required.

During its public hearing, the City Council may grant or deny a zoning request, or rezone the land to a less intensive zoning than requested but in no case will it grant a more intensive zoning.

However, in order to allow for mixed use development, the Council may add the MIXED USE (MU) COMBINING DISTRICT to certain commercial districts. The MU Combining District simply allows residential uses in addition to those uses already allowed in the seven commercial zoning districts. As a result, the MU Combining District allows the combination of office, retail, commercial, and residential uses within a single development.

For additional information on the City of Austin's land development process, visit our website:

www.ci.austin.tx.us/development

mmission (or the hearing. Your me, the scheduled e contact person	O I am in favor	Huzhii Date	mano		C43
Written comments must be submitted to the board or commission (or the contact person listed on the notice) before or at a public hearing. Your comments should include the board or commission's name, the scheduled date of the public hearing, and the Case Number and the contact person listed on the notice. Case Number: C14-2010-0199 Contact: Wendy Rhoades, 974-7719 Public Hearing: Mar 1 2011 Zoning and Platting Contacts	Mars 1 = Swafferd Your Name (please print) 211 Chaparral Pd	Your address(es) affected by this application Moussia (Lulu) Estimature Daytime Telephone: 444-2129	Comments: These has do are to		If you use this form to comment, it may be returned to: City of Austin Planning & Development Review Department Wendy Rhoades P. O. Box 1088 Austin, TX 78767-8810

This zoning/rezoning request will be reviewed and acted upon at two public hearings: before the Land Use Commission and the City Council. Although applicants and/or their agent(s) are expected to attend a public hearing, you are not required to attend. However, if you do attend, you have the opportunity to speak FOR or AGAINST the proposed development or change. You may also contact a neighborhood or environmental organization that has expressed an interest in an application affecting your neighborhood.

During its public hearing, the board or commission may postpone or continue an application's hearing to a later date, or may evaluate the City staff's recommendation and public input forwarding its own recommendation to the City Council. If the board or commission announces a specific date and time for a postponement or continuation that is not later than 60 days from the announcement, no further notice is required.

During its public hearing, the City Council may grant or deny a zoning request, or rezone the land to a less intensive zoning than requested but in no case will it grant a more intensive zoning.

However, in order to allow for mixed use development, the Council may add the MIXED USE (MU) COMBINING DISTRICT to certain commercial districts. The MU Combining District simply allows residential uses in addition to those uses already allowed in the seven commercial zoning districts. As a result, the MU Combining District allows the combination of office, retail, commercial, and residential uses within a single development.

For additional information on the City of Austin's land development process, visit our website:

www.ci.austin.tx.us/development

I am in favor comments should include the board or commission's name, the scheduled Written comments must be submitted to the board or commission (or the contact person listed on the notice) before or at a public hearing. Your date of the public hearing, and the Case Number and the contact person Public Hearing: Mar. 1, 2011, Zoning and Platting Commission If you use this form to comment, it may be returned to: Mar. 24, 2011, City Council Planning & Development Review Department 1007 Cruele 5 V. Il Your address(es) affected by this application Contact: Wendy Rhoades, 974-7719 Marcie Sinofferd Daytime Telephone: 144-2124 Case Number: C14-2010-0199 Signature Austin, TX 78767-8810 listed on the notice. Wendy Rhoades Comments: City of Austin P. O. Box 1088

February 10, 2011 To: City Council Re: C14-2010-0199



We, the undersigned owners of property affected by the requested zoning change descirbed in the referenced file, do hereby protest against any change of the Land Development Code which would zone the property to any classification other than SF-2.

Currently there is an ongoing commercial business(es) and rental property at this address that is in court/ violation with Code Compliance. There have been several calls to 911 regarding the traffic and

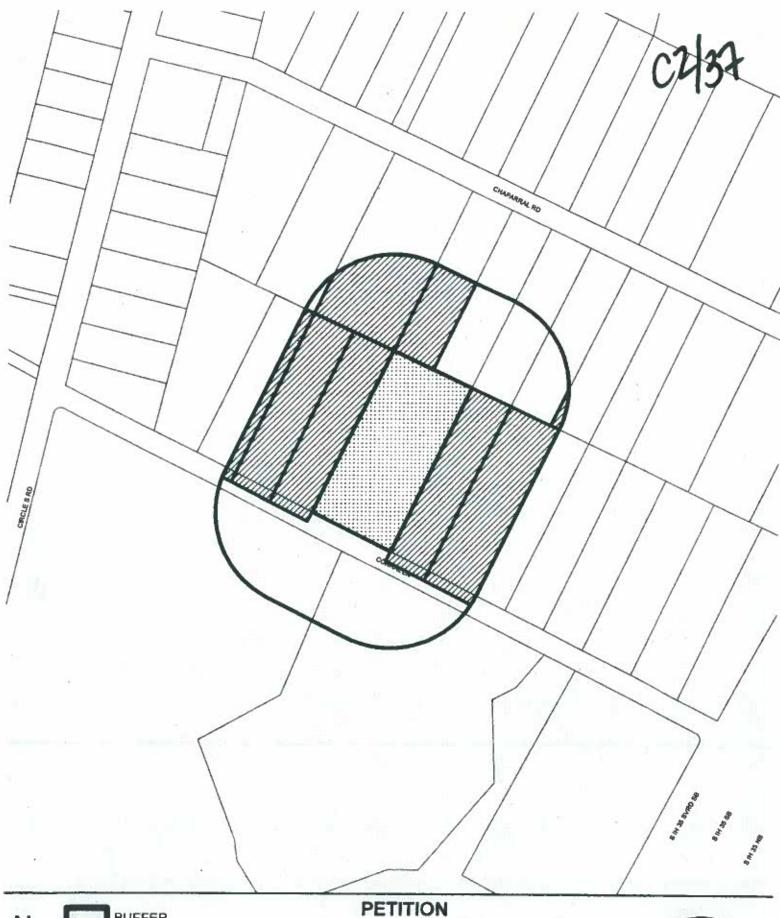
the noise generated by the business and the tenants. Since this is already a business and rental property, we ask that they be made to comply with the current zoning of SF-2 and that it remain that way.

Thank you, Mary Saucedo 308 Corral Ln. Austin, Texas 78745 512-443-2077

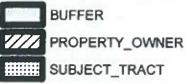
Name	Address	Signature /
1. Een	e Blumeyer 508 Com	Signature with Burninger
2.	4 ie Blumeyer Stu	uanile)600 Carrel Jane
3. 1 nd	Hew Vompsun Hallewy V	400 Corralla Jan Engles
4.	3/5 ANKETAKUFF CORPALIANE	- the fancinger
5. AM	MASTA (41) Massoch COLLE LN	A CONTRACTOR OF THE PARTY OF TH
6. Sters	ex Cinon Com. 700 Comal las	N May 1
1. /2	ich Cross 300 Cornel	11 hick Close
		4 COARAL LANE Elsie & Threm
5: Ook	Mouthle 200 Corral	in our Hotthlash
10.	a C Grady 305 Chape	paralled. Thunk is naky
I Was	ra Sandal 1 208 Com	de Park Land
$(\Delta \cdot \cup L)$	ARRE SMONICA THINKING 4030	The Dalley // 1 Cill . Jikin
13 WIL	L LACSON 402 CHAPACTIAL TOP.	· O M 1
14 30	L LACSON 402 CHAPACTURE TOD.	andre Williams
1	$\bigcup_{i=1}^{n}$	Com Jones

PETITION

Case Number:		C14-2010-0199	Date:	March 2, 201
Total A	rea Within 200' of Sul	402 CORRAL LN	0.47000.04	
TOTAL A	rea within 200 of 501	oject Tract	347802.91	
		THOMPSON ANDREW		
1 _	0424070210	R & SLOAN A	35121.67	10.10%
2	0424070208	THIEM ELSIE	35607.35	10.249
		BLUMEYER GENE R &		
3	0424070206	JUANITA J	44985.00	12.939
		ENGLER JERRY J &		
4 _	0424070212	JANICE K APT 8	8197.03	2.36%
		SAUCEDO HECTOR &		
5	0424070211	MARY A	35,075.49	10.08%
6	0424070225	O GRADY JEAN T	30,332.20	8.729
7	0424070226	HAMMOND MONICA	18,152.17	5.229
8	0424070229	GONZALES ARTHUR C	1,081.35	0.31%
9				0.00%
10				0.00%
11				0.00%
12	<u> </u>			0.00%
13				0.00%
4 _				0.00%
15				0.00%
16				0.00%
17 _				0.00%
8				0.00%
9				0.00%
20				0.00%
21				0.00%
22				0.00%
23				0.00%
4				0.00%
/alidated By:		Total Area of Petitioner:		Total %
Stacy Meeks			208,552.25	59.96%







CASE#: C8-2010-0199 ADDRESS: 402 CORRAL LN

GRID: G15

CASE MANAGER: WENDY RHOADES



Rhoades, Wendy

From: Terry Irion [tirion@tinonlaw.com]

Sent: Tuesday, March 01, 2011 12:05 PM

To: Rhoades, Wendy

Cc: stewart.davis@cgsdb.com; willywerks@sbcglobal.net; clarke.hammond@gmail.com;

jb.rbconsulting@yahoo.com

Subject: Postponement at ZAPCO

Dear Wendy:

This is to request a two week postponement of C14 2010-0199 (402 Corral Lane) on the March 1, 2011 ZAPCO agenda. Please confirm by replying to "all" that this item will be marked for a 2-week postponement on tonight's agenda. Thank you for your attention to this matter.

Sincerely,

Terrence L. Irion
Law Office of Terrence L. Irion
1250 S. Capital of Texas Highway
3 Cielo Center, Suite 601
Austin, Texas 78746
(512) 347-9977
(512) 306-8903-fax
tirion@tirionlaw.com



To: Chairman Baker and Members of the Zoning and Platting Commission

From: Clarke Hammond, Circle S Ridge Neighborhood Association Representative

Subject: Postponement Request from CG&S Design/Build (Case #2)

Date: March 1, 2011

As a representative of the Circle S Ridge Neighborhood Association, I am writing to confirm that our neighborhood has no objections to the postponement request from CG&S Design/Build. They are requesting a 2 week postponement and this seem reasonable.

Thank you for your service to the citizens of Austin as a Commissioner and we will be present on March 15 to present our best arguments for not changing the zoning on this site on Corral Road in South Austin.

Sincerely,

Clarke Hammond