Rhoades, Wendy

From:

A. Ron Thrower ----

Sent:

Thursday, April 28, 2011 1:14 PM

To:

Rhoades, Wendy

Subject: Stablewood

Wendy,

Pursuant to our conversations, please accept this email as a postponement request to June 7, 2011.

Ron Thrower

7krower Design

P.O. Box 41957 Austin, Texas 78704

CONFIDENTIALITY NOTICE: This communication is intended only for the use of the individual or entity to which it is addressed and may contain information that is privileged, confidential, and exempt from disclosure under applicable law. If you are not the intended recieptient, you are notified that any use, dissemination, distribution, or copying of this communication or any attachment is strictly prohibited. In such an event, please contact the sended immediately and delete all copies of this communication and any attachment.



ZONING CHANGE REVIEW SHEET

<u>CASE</u>: C14-2010-0111 – 10301 Old San Antonio <u>Z.A.P. DATE</u>: October 5, 2010

November 2, 2010

Road Rezone

May 3, 2011

ADDRESS: 10301 Old San Antonio Road

OWNER: Sheldon Stablewood, LP

(Rick Sheldon)

AGENT: Thrower Design

(Ron Thrower)

ZONING FROM: MF-2-CO

TO: MF-2-CO

AREA: 18.198 acres

to change a condition of zoning

SUMMARY STAFF RECOMMENDATION:

The Staff's recommendation is to deny the Applicant's request to remove the Conditional Overlay that prohibits access to Old San Antonio Road.

ZONING & PLATTING COMMISSION RECOMMENDATION:

October 5, 2010: APPROVED A POSTPONEMENT REQUEST BY THE STAFF TO NOVEMBER 2, 2010.

[S. BALDRIDGE; T. RABAGO – 2ND] (7-0)

November 2, 2010: APPROVED AN INDEFINITE POSTPONEMENT REQUEST BY THE APPLICANT.

[G. BOURGEOIS; P. SEEGER - 2ND] (7-0)

May 3, 2011:

ISSUES:

On April 19, 2011, the Applicant requested that the case be re-notified for Zoning and Platting Commission.

DEPARTMENT COMMENTS:

The subject tract is undeveloped and was zoned multi-family residence - low density conditional overlay (MF-2-CO) district in August 2000. The Conditional Overlay limits development to 2,000 vehicle trips per day, states that there shall be no vehicular access to Old San Antonio Road, and that access must be taken from other adjacent public streets or adjacent property. Please refer to Exhibit B. The tract has frontage along Old San Antonio Road, a two-lane roadway, and directly east is a low water crossing. There are two single family residences, and the South Park Meadows shopping center to the north (GR-MU-CO; GR-CO; GR-MU-H-CO; CS-CO); undeveloped property to the east and southeast that is proposed for CS-MU zoning; and Akins High School, the football field, and two single



family residences to the southwest and west (I-RR). The rezoning tract surrounds one single family residence (SF-2). Please refer to Exhibits A (Zoning Map) and A-1 (Aerial View).

The Applicant proposes to change the item in the conditional overlay which prohibits access to Old San Antonio Road. As background information, this tract was part of the Stablewood at Slaughter Creek Preliminary Plan that included the adjacent land to the east and south. Please refer to Exhibit C. A collector road extending between FM 1626 and the IH 35 southbound frontage road, known as Stablewood Drive bordered the tract's southeast property line. Therefore, at the time of the original zoning, the tract would have the ability to access the loop road as shown on the Preliminary Plan. The Preliminary Plan has since expired and therefore, the Stablewood property does not currently have any vehicular access. The zoning approved on an adjacent property, Double Creek Village – C14-2008-0220, included the dedication of right-of-way for the new loop road at the time the zoning was finalized by City Council, on November 18, 2010.

The Staff has concerns about multifamily residential development taking access to Old San Antonio Road which is a narrow, two-lane roadway and the nearby low water crossing which could create public safety issues in the event of an emergency, and therefore, recommends denial of the Applicant's request to remove the conditional overlay pertaining to vehicular access placed on the tract in 2000. The right-of-way is available to the subject property, and if the subject tract develops before Double Creek Village, then the owner could build a driveway from the property to the southbound IH 35 service road.

EXISTING ZONING AND LAND USES:

	ZONING	LAND USES
Site	MF-2-CO	Undeveloped
North	I-RR; GR-CO; GR- MU-H-CO; CS-CO	Two single family residences; Theater; Restaurant; Auto repair within the South Park Meadows shopping center
South	I-RR	Football field for Akins High School; Undeveloped (proposed for CS-MU zoning by C14-2008-0220)
East	I-RR	Undeveloped (proposed for CS-MU zoning by C14-2008-0220)
West	I-RR	Two single family residences; Akins High School

AREA STUDY: N/A

TIA: Is not required

WATERSHED: Slaughter Creek

DESIRED DEVELOPMENT ZONE: Yes

CAPITOL VIEW CORRIDOR: No

SCENIC ROADWAY: No

NEIGHBORHOOD ORGANIZATIONS:

26 - Far South Austin Community Association 627 - Onion Creek Homeowners Association

742 - Austin Independent School District

786 - Home Builders Association of Greater Austin



1037 - Homeless Neighborhood Association

1075 - League of Bicycling Voters

1113 – Austin Parks Foundation

1200 - Super Duper Neighborhood Objectors and Appealers Organization

1224 - Austin Monorail Project

1228 - Sierra Club, Austin Regional Group

SCHOOLS:

Menchaca Elementary School

Paredes Middle School

Akins High School

CASE HISTORIES:

NUMBER	REQUEST	COMMISSION	CITY COUNCIL
C14-2008-0220 -	I-RR; CS to CS-	Approved CS-MU-CO	Approved CS-MU-CO
Double Creek	MU	with the CO for list of	with RC for conditions
Village – 10200-	<u> </u>	prohibited uses, RC for	of the TIA and Street
10614 South IH 35		conditions of the TIA,	Deed for r-o-w for new
Service Road	,	and Street Deed for r-o-	loop road as ZAP
Southbound		w for the new loop	recommended (11-18-
	· · = =	road between FM 1826	10).
	,	and IH 35 is part of	
	. 🖫	TIA approval and	
		required to be	
		dedicated at the time of	
	. "	zoning.	
C14-04-0160	I-RR to CS-MU-	To Grant CS-MU-CO	Approved CS-MU-CO
Harrell Tract #5 -	co	with CO prohibiting	as Commission
10184 – 10224		certain uses and	recommended (12-2-
South IH-35		limiting development	04).
Service Road		to 2,000 daily trips	
Southbound; 10101			
- 10139 Old San	40		
Antonio Road			, .
C14-04-0126 -	I-RR to CS-CO	To Grant CS-CO with	Approved CS-CO as
Harrell Tract #4		CO for list of	Commission
10100-10182 South		prohibited uses, RC for	recommended (12-2-
IH-35 Service Road		the TIA and establish	04).
Southbound; 10100	,	that the minimum size	
- 10128 Old San		for a stand-alone	
Antonio Road		restaurant is 300 square	
		feet	
C14-04-0125 -	I-RR to MF-2-	To Grant MF-2-CO	Approved MF-2-CO
Harrell Tract #3 -	CO	with the CO for 17	with RC as
10000-10450 South		u.p.a. and a RC for the	recommended by ZAP
First Street	·	TIA	(12-2-04).
C14-04-0124 -	I-RR to GR-MU-	To Grant GR-MU-CO	Approved GR-MU-CO
Harrell Tract #1 -	CO for Tract 1A	for Tract 1A and CS-	for Tract 1A and CS-



	and CS-CO for	CO for Tract 1B with	CO for Tract 1B with
71	Tract 1B	the CO for a list of	RC for the TIA and
	- 20	prohibited uses with	establish that the
		RC for the TIA and	minimum size for a
10		establish that the	stand-alone restaurant
		minimum size for a	is 300 square feet as
		stand-alone restaurant	recommended by ZAP
		is 300 square feet	(12-2-04).
C14-02-0052 -	I-RR to GR-MU-	To Grant GR-MU-CO	Approved GR-MU-CO
Wedding Facility,	CO	with CO limiting	with RC as
Catering and		development of the	Commission
Restaurant – 10300		property to bed and	recommended (8-22-
Old San Antonio		breakfast residential,	07).
Road		indoor and outdoor	
		entertainment and	
		restaurants, 200 trips	
		per day, height of 35	
		feet and 50% building	
		coverage. RC	
		specifying types of	
		events and reservation	
. 361		of r-o-w on Old San	
C14II 01 0104	I DD 4 CD 1 GI	Antonio Road	
C14H-01-0104 -	I-RR to GR-MU-	To Grant GR-MU-CO-	Approved GR-MU-H-
Wedding/Catering	CO-H for Tract	H for Tract 1; GR-MU-	CO for Tract 1; GR-
Facility (Matthew Brown Homestead)	1; GR-MU-CO for Tract 2	CO for Tract 2, with	MU-CO for Tract 2,
- 10140 Old San	for Tract 2	CO for 35' height,	with CO and RC as
Antonio Road		1,000 trips per day,	Commission
Allollo Road		50% building coverage,	recommended, with
,		60% impervious cover, uses limited to bed and	additional permitted
	, and a	breakfast. RC to define	uses of indoor and
		the types of gatherings	outdoor entertainment, and restaurants except
		that would occur; r-o-w	t(11/29/01).
		on Old San Antonio	u(11/25/01).
		Road	
C14-00-2031 -	I-RR to MF-2	To Grant MF-2-CO	Approved MF-2-CO as
Stablewood	- AND TO AVAIL 'As	w/CO prohibiting	PC recommended (8-
Apartments – Old		access to Old San	17-00).
San Antonio Road		Antonio Road, 15'	1, -uuj.
		wide vegetative buffer	
	,	adjoining SF-2 zoned	
		property, and 2,000	
		trips per day	



RELATED CASES:

The subject property was annexed into the City limits on December 31, 1997 and assigned I-RR district zoning. On August 17, 2000, the property was zoned MF-2-CO with the Conditional Overlay prohibiting vehicular access to Old San Antonio Road (and requiring that access shall be from adjacent public streets or through adjacent property), establishing a 15-foot wide vegetative buffer where adjacent to SF-2 zoning, and limiting trips to 2,000 vehicles per day (C14-00-2031).

As shown in Exhibit C, the subject property as well as adjacent surrounding properties were originally part of a 397.46 acre preliminary plan known as the Stablewood at Slaughter Creek Preliminary Plan Revision #1, approved on August 31, 1999 (C8-95-0211.02). The plan included a mix of retail, office/commercial, single family residences, recreation center and open space uses. The portion covering this property provided for 80 single family—standard lot residential lots. The Preliminary Plan included a loop road known as Stablewood Drive extending between the IH-35 frontage road and FM 1826 (in a similar configuration to that proposed with the subject application). This eastern portion of the Stablewood Preliminary Plan did not proceed to the final plat stage, and has expired.

There are no site plan applications on the property.

ABUTTING STREETS:

Name	ROW	Pavement	Classification	Sidewalks	Bike Route	Capital Metro
Old San Antonio Road	56 feet	21.5 feet	Local	No	No	No

CITY COUNCIL DATE: November 4, 2010

ACTION: Approved a

Postponement request by Staff to

November 18, 2010 (7-0)

November 18, 2010

Approved an Indefinite

Postponement request by the

Applicant (7-0).

ORDINANCE READINGS: 1st

2nd

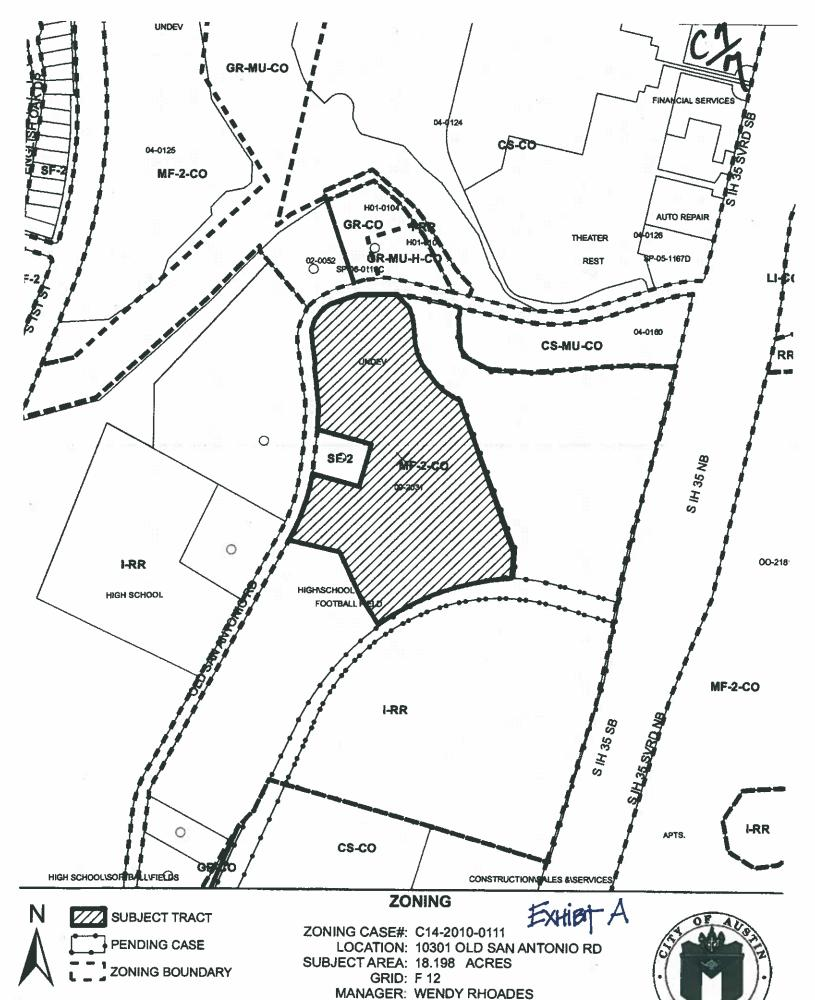
3rd

ORDINANCE NUMBER:

CASE MANAGER: Wendy Rhoades


e-mail: wendy.rhoades@ci.austin.tx.us

PHONE: 974-7719





PONDED



ORDINANCE NO. 000817-77

Cyg

AN ORDINANCE ESTABLISHING INITIAL PERMANENT ZONING AND CHANGING THE ZONING MAP ACCOMPANYING CHAPTER 25-2 OF THE CITY CODE AS FOLLOWS:

AN 18.198 ACRE TRACT OF LAND OUT OF THE STEPHEN F. SLAUGHTER LEAGUE SURVEY NO. 1 AND SANTIAGO DEL VALLE GRANT, FROM INTERIM RURAL RESIDENCE (I-RR) DISTRICT TO MULTI-FAMILY RESIDENCE LOW DENSITY-CONDITIONAL OVERLAY (MF-2-CO) COMBINING DISTRICT, LOCALLY KNOWN AS THE PROPERTY LOCATED ALONG OLD SAN ANTONIO ROAD, IN THE CITY OF AUSTIN, TRAVIS COUNTY, TEXAS.

BE IT ORDAINED BY THE CITY COUNCIL OF THE CITY OF AUSTIN:

PART 1. The zoning map established by Section 25-2-191 of the City Code is amended to change the base district from interim rural residence (I-RR) district to multi-family residence low density-conditional overlay (MF-2-CO) combining district on the property described in File C14-00-2031, as follows:

An 18.198 acre tract of land out of the Stephen F. Slaughter League Survey No. 1 and Santiago del Valle Grant, the tract of land being more particularly described by metes and bounds in Exhibit "A" incorporated into this ordinance, (the "Property")

locally known as the property located along Old San Antonio Road, in the City of Austin, Travis County, Texas, and as more particularly identified in the map attached as Exhibit "B".

PART 2. The Property within the boundaries of the conditional overlay combining district established by this ordinance is subject to the following conditions:

- 1. There shall be no vehicular access from the Property to Old San Antonio Road. All vehicular access to the Property shall be from other adjacent public streets or through other adjacent property.
- 2. A site plan or building permit for the Property may not be approved, released, or issued, if the completed development or uses of the Property, considered cumulatively with all existing or previously authorized development and uses, generate traffic that exceeds 2,000 trips per day.

EXHIBIT B

C/10

3. A 15-foot wide vegetative buffer shall be provided along the property lines that border the adjacent single family residence district. Improvements permitted on the vegetative buffer zone shall be limited to drainage, underground utility improvements or those improvements that may be otherwise required by the City of Austin or specifically authorized in this ordinance.

Except as specifically restricted under this ordinance, the Property may be developed and used in accordance with the regulations established for the multi-family residence low density (MF-2) base district and other applicable requirements of the City Code.

PART 3. The Council waives the requirements of Section 2-2-3, 2-2-5, and 2-2-7 of the City Code for this ordinance.

PART 4. This ordinance takes effect on August 28, 2000.

PASSED AND APPROVED

August 17 , 2000

§ 1/w Natural Kirk Watson

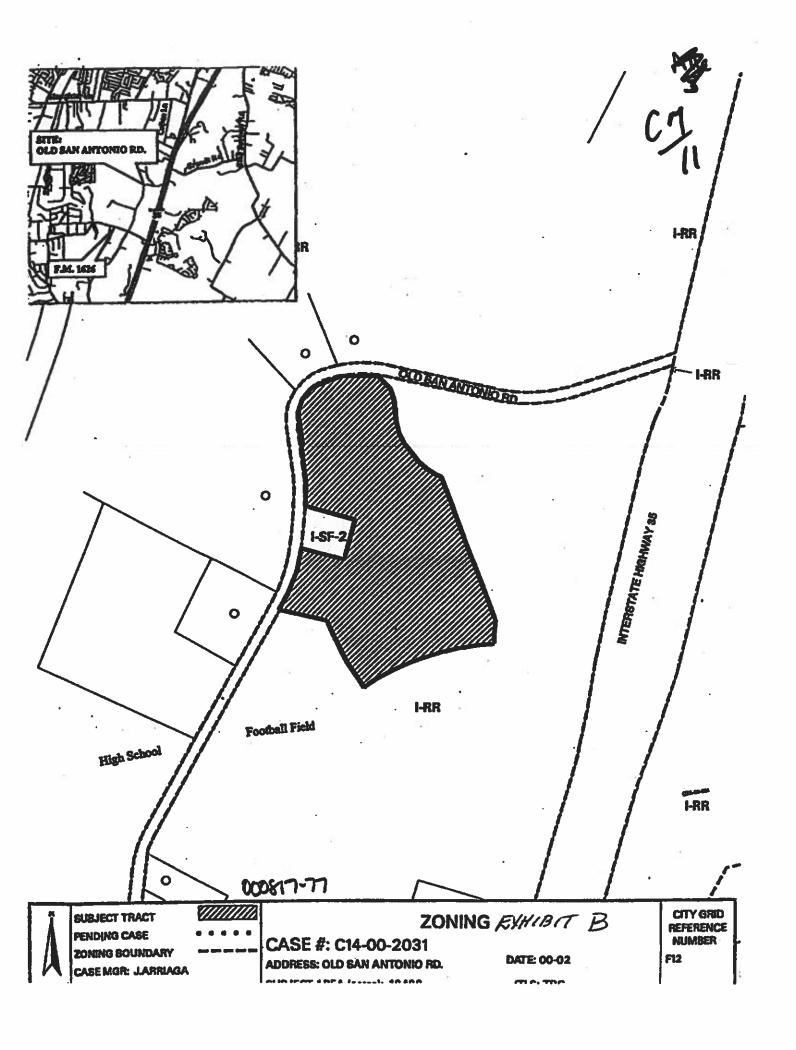
Kirk Watson Mayor

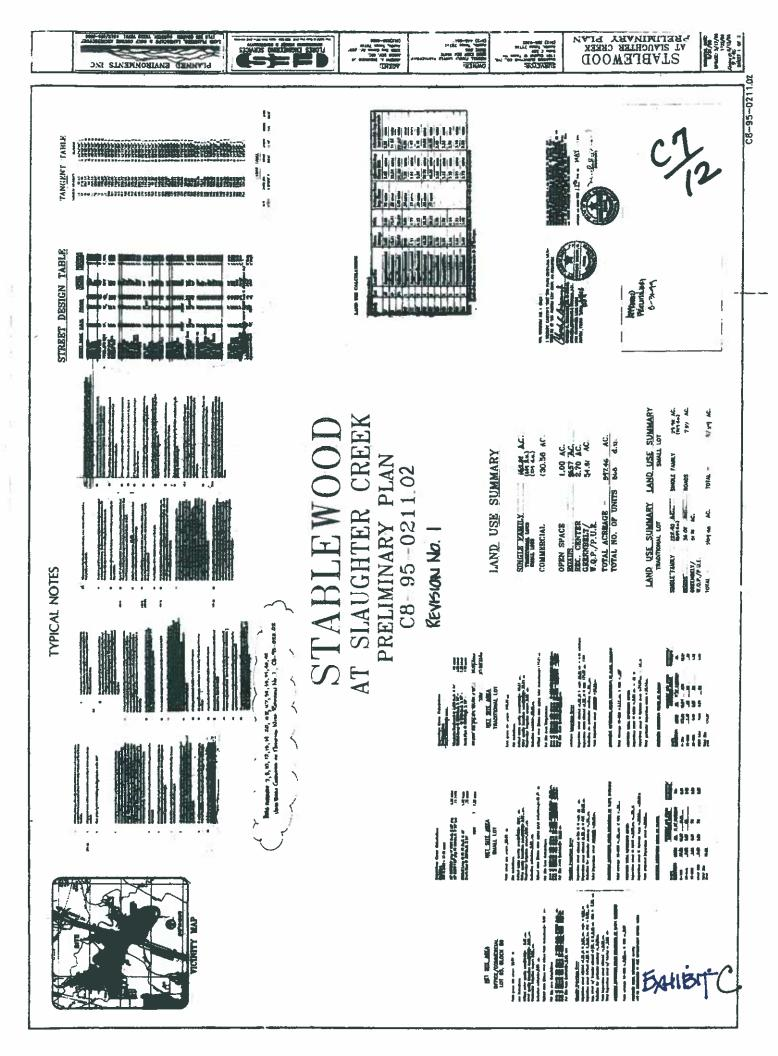
APPROVED:

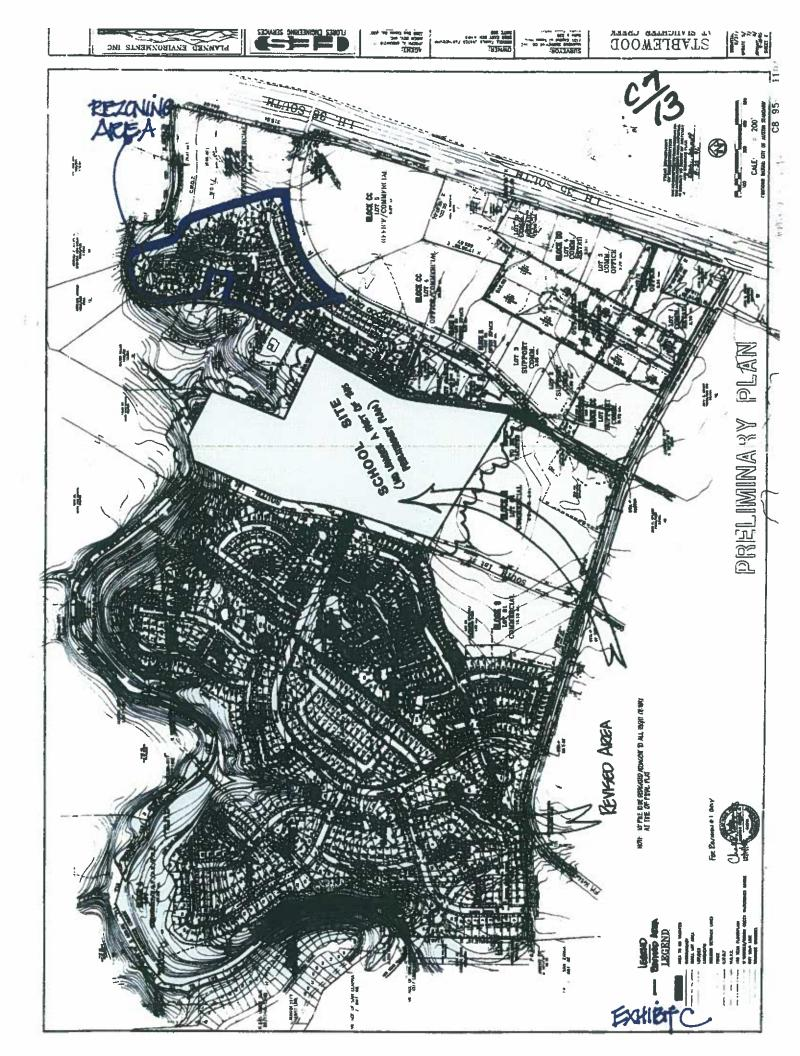
Andrew Martin City Attorney

Shirley A. Brown

City Clerk









SUMMARY STAFF RECOMMENDATION:

The Staff's recommendation is to deny the Applicant's request to remove the Conditional Overlay that prohibits access to Old San Antonio Road.

BASIS FOR LAND USE RECOMMENDATION (ZONING PRINCIPLES)

1. The proposed zoning should be consistent with the purpose statement of the district sought.

The multi-family residence low density (MF-2) district is intended to accommodate multifamily use with a maximum density of 23 units per acre, depending on unit size. This district is appropriate for multifamily residential areas located near single family neighborhoods or in an area for which low density multifamily use is desired.

2. Zoning changes should promote compatibility with adjacent and nearby uses.

The Staff has concerns about multifamily residential development taking access to Old San Antonio Road which is a narrow, two-lane roadway and the nearby low water crossing which could create public safety issues in the event of an emergency, and therefore, recommends denial of the Applicant's request to remove the conditional overlay pertaining to vehicular access placed on the tract in 2000. The right-of-way will become available to the subject property, and if the subject tract develops before Double Creek Village, then the owner could build a driveway from the property to the southbound IH 35 service road.

EXISTING CONDITIONS

Site Characteristics

The site is undeveloped, significantly treed and slopes gently towards Slaughter Creek, to the north. Based on information shown on the expired Preliminary Plan, the 100-year flood plain generally forms the northwest property line along Old San Antonio Road.

Impervious Cover

Within the Slaughter Creek watershed, the maximum impervious cover allowed by the MF-2 zoning district would be 60%, which is based on the more restrictive watershed regulations.

Environmental

The site is not located over the Edwards Aquifer Recharge Zone. The site is in the Desired Development Zone. The site is in the Slaughter Creek Watershed of the Colorado River Basin, which is classified as a Suburban Watershed by Chapter 25-8 of the City's Land Development Code. Under current watershed regulations, development or redevelopment on this site will be subject to the following impervious cover limits:



Development Classification	% of Net Site Area	% with Transfers
Single-Family	50%	60%
(minimum lot size 5750 sq. ft.)	100	43
Other Single-Family or Duplex	55%	60%
Multifamily	60%	70%
Commercial	80%	90%

According to flood plain maps, there is a floodplain within the project boundary. Based upon the close proximity of flood plain, offsite drainage should be calculated to determine the exact location of the boundaries. No development is permitted in the Critical Water Quality Zone, while impervious cover is limited to 30% in the Water Quality Transition Zone.

Standard landscaping and tree protection will be required in accordance with LDC 25-2 and 25-8 for all development and/or redevelopment.

Numerous trees will likely be impacted with a proposed development associated with this rezoning case. Please be aware that an approved rezoning status does not eliminate a proposed development's requirements to meet the intent of the tree ordinances. If further explanation or specificity is needed, please contact the City Arborist at 974-1876. At this time, site specific information is unavailable regarding other vegetation, areas of steep slope, or other environmental features such as bluffs, springs, canyon rimrock, caves, sinkholes, and wetlands.

Under current watershed regulations, development or redevelopment on this site will be subject to the following water quality control requirements:

 Structural controls: Sedimentation and filtration basins with increased capture volume and 2 year detention.

At this time, no information has been provided as to whether this property has any preexisting approvals that preempt current water quality or Code requirements.

Transportation

This property has been previously zoned MF-2 with the zoning case #C14-00-2031. The property was subject to the following condition, "There shall be no vehicular access from the Property to Old San Antonio Road. All vehicular access to the Property shall be from adjacent public streets or through adjacent property." Staff had recommended prohibiting access to site from Old San Antonio Road due to its sub-standard condition and flooding hazard.

Staff recommends that the applicant work with the adjacent property owners to the east of this property to take access from future "Stablewood Drive".

A traffic impact analysis was waived for this case because the applicant agreed to limit the intensity and uses for this development. If the zoning is granted, development should be



limited through a conditional overlay to less than 2,000 vehicle trips per day. [LDC, 25-6-117]

Water and Wastewater

The landowner intends to serve the site with City of Austin water and wastewater utilities. The landowner, at his own expense, will be responsible for providing any water and wastewater utility improvements, offsite main extensions, utility relocations and or abandonments required by the land use. The water and wastewater utility plan must be reviewed and approved by the Austin Water Utility for compliance with City criteria. All water and wastewater construction must be inspected by the City of Austin. The landowner must pay the City inspection fee with the utility construction. The landowner must pay the tap and impact fee once the landowner makes an application for a City of Austin water and wastewater utility tap permit.

Site Plan and Compatibility Standards

The site is subject to compatibility standards. Along the west and east property line, the following standards apply:

- · No structure may be built within 25 feet of the property line.
- · No structure in excess of two stories or 30 feet in height may be constructed within 50 feet of the property line.
- · No structure in excess of three stories or 40 feet in height may be constructed within 100 feet of the property line.
- No parking or driveways are allowed within 25 feet of the property line.
- · In addition, a fence, berm, or dense vegetation must be provided to screen adjoining properties from views of parking, mechanical equipment, storage, and refuse collection.

Additional design regulations will be enforced at the time a site plan is submitted.

Any new development is subject to Subchapter E. Design Standards and Mixed Use.

Additional comments will be made when the site plan is submitted.

PUBLIC HEARING INFORMATION

This zoning/rezoning request will be reviewed and acted upon at two public hearings: before the Land Use Commission and the City Council. Although applicants and/or their agent(s) are expected to attend a public hearing, you are not required to attend. However, if you do attend, you have the opportunity to speak FOR or AGAINST the proposed development or change. You may also contact a neighborhood or environmental organization that has expressed an interest in an application affecting your neighborhood.

During its public hearing, the board or commission may postpone or continue an application's hearing to a later date, or may evaluate the City staff's recommendation and public input forwarding its own recommendation to the City Council. If the board or commission announces a specific date and time for a postponement or continuation that is not later than 60 days from the announcement, no further notice is required.

During its public hearing, the City Council may grant or deny a zoning request, or rezone the land to a less intensive zoning than requested but in no case will it grant a more intensive zoning.

However, in order to allow for mixed use development, the Council may add the MIXED USE (MU) COMBINING DISTRICT to certain commercial districts. The MU Combining District simply allows residential uses in addition to those uses already allowed in the seven commercial zoning districts. As a result, the MU Combining District allows the combination of office, retail, commercial, and residential uses within a single development.

For additional information on the City of Austin's land development process, visit our website:

www.ci.austin.tx.us/development

Austin, TX 78767-8810

Rhoades, Wendy

From: A

A. Ron Thrower

Sent:

Monday, November 01, 2010 10:45 AM

To:

bbaker5@austin.rr.com; Gregory Bourgeois; trabago@austin.rr.com; Sandra Baldridge;

prseeger@austin.rr.com; crbanks@hotmail.com; donna.zap@gmail.com

Cc: Rhoades, Wendy

Subject: Items 2 & 3

Commissioners,

I am representing the landowners of the property covered under Item 3 – 10301 Old San Antonio Road. The current ordinance for this property entail a restriction to prohibit access to OSR and all access must be through abutting property. Essentially, the property is landlocked. We had tried to work with the adjoining property owner which had filed the case for Item # 2 – Double Creek Village. The Double Creek property owner was not willing to dedicate right-of-way at the time of their rezoning so that my client could have a legal point to construct access. This is what necessitated the filing of the rezoning on my client's property to address access. Since we filed the case, the Double Creek owners have agreed to dedicate right-of-way with the Double Creek Zoning case which provides us with the legal point of access.

As such, my request is that the dedication of right-of-way for the Double Creek Village zoning case, be specifically read into the record. Provided that this is performed, then we will request an indefinite postponement to the 10301 Old San Antonio Road zoning case and not sign in opposition to the Double Creek Village zoning case and not have it pulled for discussion.

Ron Thrower

Thrower Design

P.O. Box 41957

Austin, Texas 78704

512/476-4456

C7/8