05

TOTAL VACATION SUBDIVISION REVIEW SHEET

<u>CASE NO.</u>: C8-2008-0205.0A(VAC) <u>ZAP DATE</u>: 05-03-11

SUBDIVISION NAME: Lakewood Village Resubdivision of Lot 71-A, amended Plats of Lots

70-71, Block F, Total Plat Vacation

AREA: .502 acre approx LOT(S): 2

OWNER/APPLICANT: David Hoffman AGENT: n/a

(354-6650)

ADDRESS OF SUBDIVISION: 5509 Lemonwood

GRIDS: MG30 COUNTY: Travis

WATERSHED: Bull Creek JURISDICTION: Full

EXISTING ZONING: SF-2

NEIGHBORHOOD PLAN: n/a

PROPOSED LAND USE: single family

ADMINISTRATIVE WAIVERS: None

VARIANCES: None

DEPARTMENT COMMENTS: The request is for approval of the Lakewood Village Resubdivision of Lot 71-A, Amended Plats of Lots 70-71, Block F, Total Plat Vacation. This two lot resubdivision was created by resubdividing one lot into two lots in November of 2009. The property has since sold and the new owner's desire to totally vacate the 2009 resubdivision in order to return the property to one single-family lot. All required easements are retained in the underlying amended plat the owners are vacating to.

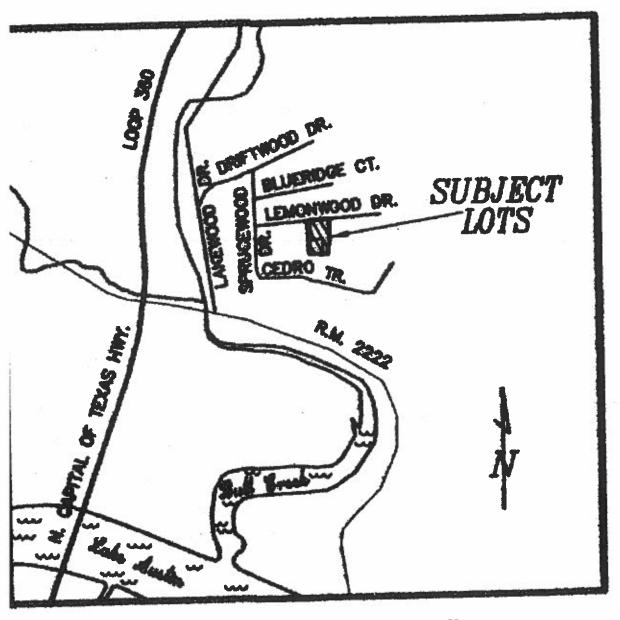
STAFF RECOMMENDATION: The staff recommends approval of the total plat vacation.

ZONING AND PLATTING COMMISSION ACTION:

CITY STAFF: Don Perryman PHONE: 974-2786

e-mail: don.perryman@ci.austin.tx.us

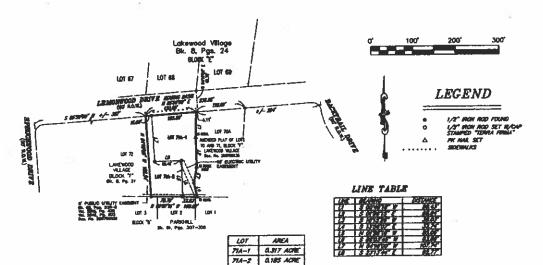
200900170

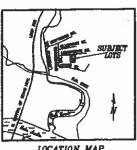


LOCATION MAP
(N.T.S.)

RESUBDIVISION OF LOT 71A, AMENDED PLAT OF LOTS 70 AND 71. BLOCK "F", LAKEWOOD VILLAGE

CITY OF AUSTIN, TRAVIS COUNTY, TEXAS September 2008





LOCATION MAP

STATE OF TEXAS X

KNOW ALL MEN BY THESE PRESENTS:

COUNTY OF TRAVIS)

That Fleiding Construction LLC, acting herein by and through Tim Fielding. President, owner of Lot 71A, Amended Plot of Lots 70 and 71, Block F. Lakewood Village, a subdivision as recorded in Document No. 200700125 of the Official Public Records of Travic County, Texas, as conveyed to it by serrority deed with vendor's fien recorded in Document No. 2007094886 of the Official Public Records of Travic County, Texas, said authorities in the Tail County of County, Texas, and subdivision having been approved for resultabilities pursuant to the public notification and hearing provisions of Section 212.015 of the Texas Local Government Codes, de hereby resubdivide 0,502 cere of land in occordance with this plot, to be known as RESUBBINISSION OF LOT 71A, AMENICED PLAT OF LOTS 70 AND 71, BLOCK Pr. LAKENOOD VILLAGE, and do hereby dedicate to the public the use of the accentents shown hereon, subject to any excernents, covenants or restrictions heretofore granted and not released.

WITNESS MY HAND, this the 29 day of May 2009 AD.

STATE OF TEXAS X COUNTY OF TRAVIS X Before me, the undersigned outhority on this day personally appeared. The Fielding, known to me to be the person whose name is subscribed to the foregoing instrument, and he acknowledged to me that he secuted the effor the purpose and consideration therein expressed and in the capacity therein stated.

Notary Public, State of Texas

Print Notary's Name
My Commission Expires: 10/2/2012



then O. Nobles, orm outhorized under the love of the bittle or restricted the profession of surveying, and hareby certify that this plot se with Chapter 25 of the Austin City Code, as amended, is true a to the best of my oblisity, and was prepared from an actual surve property made under my supervision on the ground.

TERRA FIRMA LAND SURVEYING 1701 Directors Boulevard, Suite 400 Austin, Texas 78744

FLOOD PLAIN NOTE:

No portion of this subdivision is within a special flood hazard area as identified by the Federal Emergency Management Agency as shown on the Federal Flood Insurance Rote Map No. 48453C0435N, Travis County, Texas, dated September 25, 2008.

Sergio N. Lozuno Sanchez, em authorized under the laws of the zone to practice the profession of engineering, and hereby certify at in feasible from an engineering standpoint and complies with if the Austin City Code, as amended, and is true and correct to investment of the contract to investment of the c

LOC CONSULTANTS 1000 E. Ceedr Chave Austin, Texas 78702

H. Lozano Sand 5/15/01



SHEET 1 OF 2

RESUBDIVISION OF LOT 71A AMENDED PLAT OF LOTS 70 AND 71, BLOCK "F", LAKEWOOD VILLAGE

terra LAND SURVEYING