ZONING CHANGE REVIEW SHEET

 $\frac{C7}{1}$

CASE: C14-2011-0046 (6207 McNeil)

Z.A.P. DATE: June 7, 2011

ADDRESS: 6702 Mc Neil Drive

OWNER/APPLICANT: Terry Armstrong and M&M Interests (Terry Armstrong)

AGENT: The Faust Group (Bill Faust)

ZONING FROM: RR

TO: W/LO

AREA: 0.297 acres

SUMMARY STAFF RECOMMENDATION:

The staff's recommendation is to grant W/LO-CO, Warehouse Limited Office-Conditional Overlay District, zoning. The proposed conditional will maintain a 40-foot buffer/ building setback along the north property line of the site.

ZONING AND PLATTING COMMISSION RECOMMENDATION:

DEPARTMENT COMMENTS:

The property in question is currently developed with an office-warehouse use (DAC International). There is a single-family residential neighborhood behind the property to the north. The lots to the south, across McNeil Drive, are developed with industrial uses (Northwest Techniplex: IREX, Texas Instruments, etc.). There is a Daycare Services-Commercial use (Stepping Stone School) and a General Retail Sales-Convenience use (Thrifty Nifty Donation and Resale Shop) to the east. The tract of land to the west contains a multifamily complex (Madison at Stone Creek Apartments). The applicant is requesting W/LO, Warehouse Limited Office, district zoning to bring the existing uses on this site into conformance with into conformance with the City of Austin Land Development Code use regulations.

The staff is recommending W/LO-CO, Warehouse Limited Office-Conditional Overlay District, zoning for this site. The proposed W/LO-CO zoning will allow for limited office and warehouse uses on a lot that fronts onto an arterial roadway, McNeil Drive. The zoning will provide a transition from the industrial uses (LI zoning) to the south, across McNeil Drive, to the residential uses to the north (The Cove at Los Indios neighborhood). The proposed conditional overlay will maintain the existing 40-foot buffer/building setback along the northern property line. The 40-foot buffer/building setback will provide a physical separation from the office/warehouse uses on this site and the single family residential uses to the north.

The applicant agrees with the staff's recommendation.

0/2

EXISTING ZONING AND LAND USES:

	ZONING	LAND USES
Site	RR	Office/Warehouse (DAC International)
North	SF-1	Single-Family Residences (The Cove at Los Indios neighborhood)
South	LI	Office/Warehouse/Distribution (Northwest Techniplex-IREX)
East	RR, LR	Day Care (Stepping Stone School), General Retail Sales- Limited (Nifty Thrift Donation and Resale Shop)
West	RR, SF-2	Multifamily (Madison at Stone Creek Apartments), Restaurant- Limited (Sonic Drive-Thru)

AREA STUDY: N/A

TIA: Not Required

WATERSHED: Rattan Creek

DESIRED DEVELOPMENT ZONE: Yes

CAPITOL VIEW CORRIDOR: N/A

HILL COUNTRY ROADWAY: N/A

NEIGHBORHOOD ORGANIZATIONS:

Austin Monorail Project
Austin Parks Foundation
Home Builders Association of Greater Austin
Homeless Neighborhood Association
League of Bicycling Voters
Sierra Club, Austin Regional Group
Super Duper Neighborhood Objectors and Appealers Organization
The Real Estate Council of Austin, Inc.

CASE HISTORIES:

NUMBER	REQUEST	COMMISSION	CITY COUNCIL
C14-2008-0098	SF-3 to LI	7/01/08: Approved staff's	8/07/08: Approved LI-CO district
(12205 Pecan		recommendation of LI-CO	zoning by consent (7-0); B.
Street Rezoning)		zoning, with added condition to	McCracken-1st, S. Cole-2 nd .
		prohibit Adult Oriented	
		Businesses, by consent (6-0, J.	
		Martinez, K. Jackson-absent) T.	
<u> </u>		Rabago-1 st , J. Shieh-2 nd .	
C14-2008-0069	I-RR to MF-3	6/17/08: Approved SF-6-CO	7/24/08: Approved the ZAP
(IABA Phase 1 -		district zoning with conditions	Commission's recommendation of
12460 Los		of: 1)Restricting to no duplexes,	SF-6-CO zoning, with restrictions as
Indios Trail)		multi-family, town homes or	follows: no attached single family
		condominiums; 2) Maximum of	dwellings and 35' height limitation
3.	34	30 units; 3) 25' undisturbed	with exceptions allowed under the
		vegetative setback and a 50'	Code up to 40'. The parking will be
	i	building setback from the	agreed upon by involved parties. (7-
		northern property line; 4) 300	0); Council Member Cole-1 st ,
		vehicle trips per day;	Council Member Martinez-2 nd ; 1 st
		Was approved by Commissioner	reading

C	73
---	----

Commissioner Joseph Martinez second the motion on a vote of 8-0, with 1 vacancy on this commission. C14-05-0086 (McNeil House Apartments: 6280 McNeil Drive) C14-03-0107 (Los Indios Lift Station - 12507) Oro Valley Trail) C14-03-0074 (Gateway Community Church - 7014 McNeil Drive) SF-6-CO to GO district uses (prohibit the development intensity on the site to less than 2.000 vehicle trips per day. 2.) Allow GO, General Office district, zoning height (60 feet) and impervious cover (80%) standards. Limit all other site development regulations to LO, Limited Office district, zoning standards. 3) Permit LO district uses (prohibit the following GO district uses): Business or Trade School, Business Support Services, College and University Facilities, Off-Site Accessory Parking, Personal Services, Restaurant (Limited); 4) Provide a 25-foot setback (buffer zone) from the North property line for the area that is zoned SF-1. 5) Provide a 25-foot setback				
(McNeil House Apartments: 6280 McNeil Drive) C14-03-0107 (Los Indios Lift Station - 12507 Oro Valley Trail) C14-03-0074 (Gateway Community Church - 7014 McNeil Drive) SF-6-CO to GO district, zoning height (60 feet) and impervious cover (80%) standards. Limit all other site development regulations to LO, Limited Office district, zoning standards. 3) Permit LO district uses (prohibit the following GO district uses) (prohibit the following GO district uses): Business or Trade School, Business Support Services, College and University Facilities, Congregate Living, Hospital Services (General), Hospital Services (General), Hospital Services (General), Private Secondary Education Facilities, Off-Site Accessory Parking, Personal Services, Restaurant (Limited); 4) Provide a 25-foot setback (buffer zone) from the North property line for the area that is zoned SF-1. 5) Provide a 25-foot setback	34		second the motion on a vote of 8-0; with 1 vacancy on this commission.	7/23/09: Approved SF-6-CO zoning on consent on 2 nd /3 rd readings (7-0); Morrison-1 st , Martinez-2 nd .
CLos Indios Lift Station - 12507	(McNeil House Apartments: 6280 McNeil	I-RR to MF-2	recommendation for MF-2 zoning by consent (8-0, K. Jackson- absent); J. Gohil-1 st ,	9/29/05: Approved MF-2 zoning by consent (7-0); all 3 readings
Go zoning, with the following conditions: 1) Limit the development intensity on the site to less than 2,000 vehicle trips per day. 2) Allow GO, General Office district, zoning height (60 feet) and impervious cover (80%) standards. Limit all other site development regulations to LO, Limited Office district, zoning standards. 3) Permit LO district uses (probibit the following GO district uses): Business or Trade School, Business Support Services, College and University Facilities, Congregate Living, Hospital Services (General), Hospital Services (General), Private Secondary Education Facilities, Off-Site Accessory Parking, Personal Services, Restaurant (Limited); 4) Provide a 25-foot setback (buffer zone) from the North property line for the area that is zoned SF-1. 5) Provide a 25-foot setback	(Los Indios Lift Station - 12507 Oro Valley Trail)		recommendation of 'P' zoning by consent (8-0, K. Jackson- absent); J. Martinez-1 st , J. Gohil-	9/25/03: Granted 'P' (7-0); all 3 readings
the area that is zoned SF-1 and the lot zoned SF-2.	C14-03-0074 (Gateway Community Church - 7014		6/3/03: Approved GO-CO zoning, with the following conditions: 1) Limit the development intensity on the site to less than 2,000 vehicle trips per day. 2) Allow GO, General Office district, zoning height (60 feet) and impervious cover (80%) standards. Limit all other site development regulations to LO, Limited Office district, zoning standards. 3) Permit LO district uses (prohibit the following GO district uses): Business or Trade School, Business Support Services, College and University Facilities, Congregate Living, Hospital Services (General), Hospital Services (Limited), Private Secondary Education Facilities, Off-Site Accessory Parking, Personal Services, Restaurant (Limited); 4) Provide a 25-foot setback (buffer zone) from the North property line for the area that is zoned SF-1. 5) Provide a 25-foot setback from the East property line for the area that is zoned SF-1 and	prohibiting vehicle access to Lobelia

C74

	_11		•
C14-03-0059 (McNeil Deal - 6917 McNeil Drive)	SF-3 to CS	5/6/03:Approved staff's rec. of CS-CO zoning with condition to prohibit the following uses: • Drop-off Recycling Collection Facility • Scrap and Salvage • Convenience Storage • Pawnshop Services	6/5/03: Approved CS-CO (7-0); all 3 readings
		(8-0, K. Jackson-absent)	
C14-01-0063 (Baunach Neighborhood Office - 12719 Dakota Lane)	SF-3 to LO	6/26/01: Approved staff's alternate rec. of NO-MU-CO zoning, with a CO to limit the permitted uses to Administrative and Professional Office and Software Development, allow for a rollback provision to SF-1 if the office use ceases, and limit the site to 20 trips per day; by consent (8-0)	8/02/01: Approved PC rec. of NO-MU (6-0); all 3 readings

RELATED CASES: N/A

ABUTTING STREETS:

Name	ROW	Pavement	Classification	Sidewalks	Bike Route	Capital Metro
McNeil Drive	90'	60'	Arterial	No	No	No

CITY COUNCIL DATE: June 23, 2011

ACTION:

 2^{nd}

ORDINANCE READINGS: 1st

3rd

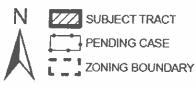
ORDINANCE NUMBER:

CASE MANAGER: Sherri Sirwaitis

PHONE: 974-3057,

sherri.sirwaitis@ci.austin.tx.us





1"= 400"

ZONING

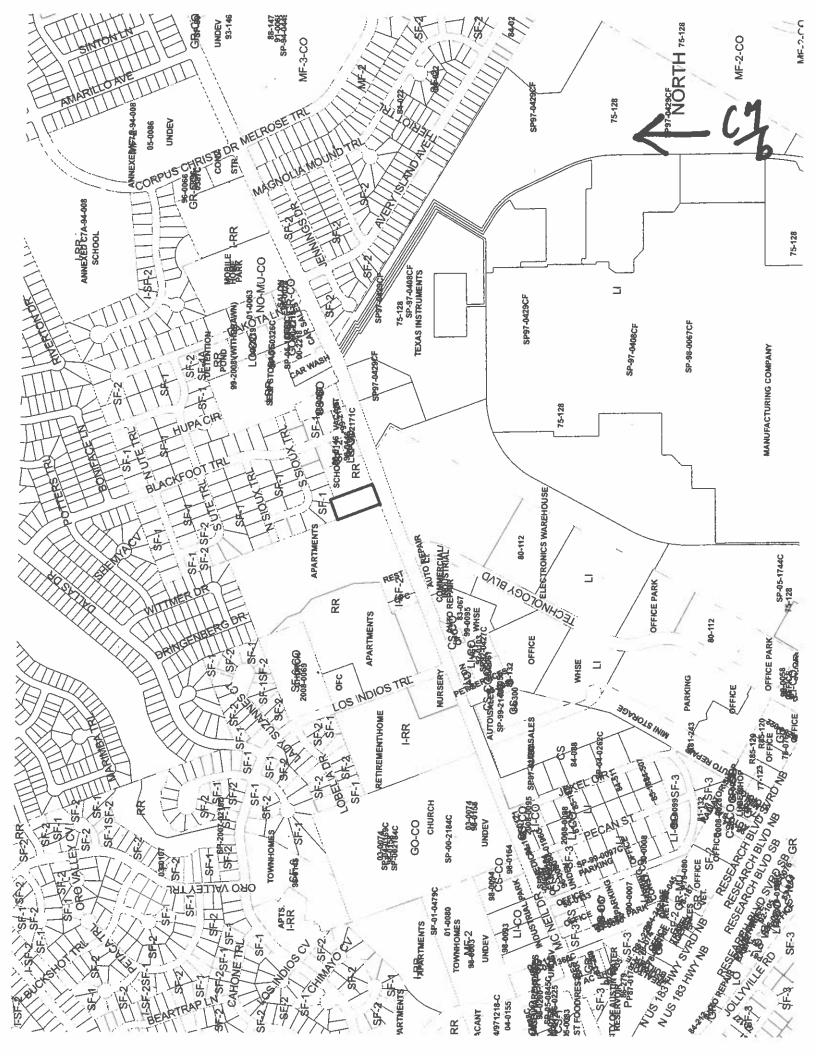
ZONING CASE#: C14-2011-0046 LOCATION: 6702 MC NEIL DR SUBJECT AREA: 0.927 ACRES


GRID: H37

MANAGER: SHERRI SIRWAITIS

This map has been produced by the Communications Technology Management Dept. on behalf of the Planning Development Review Dept. for the sole purpose of geographic reference. No warranty is made by the City of Austin regarding specific accuracy or completeness.









STAFF RECOMMENDATION

The staff's recommendation is to grant W/LO-CO, Warehouse Limited Office-Conditional Overlay District, zoning. The proposed conditional will maintain a 40-foot buffer/ building setback along the north property line of the site.

BASIS FOR RECOMMENDATION

1. The proposed zoning should be consistent with the purpose statement of the district sought.

Warehouse/limited office (W/LO) district is the designation for an office or warehouse use for a building trade or other business that does not require a highly visible location or generate substantial volumes of heavy truck traffic, that generates low or moderate vehicular trips, and that requires less access than a retail use. A W/LO district use may require special measures to be compatible with adjacent uses. A W/LO district use may be located on a site that is adjacent to or near an arterial or major nonresidential collector street, adjacent to a rail line, or near existing or proposed employment uses. A W/LO district use may also be located on a site that functions as a transition between commercial and industrial uses. A W/LO district use may be located adjacent to a residential use only if the density of the residential development is higher than a typical single-family density or if the physical conditions of the site allow for buffering and project design to mitigate potential adverse effects.

2. The proposed zoning should promote consistency and orderly planning.

The proposed W/LO-CO zoning will promote consistency and orderly planning as it will allow for limited office and warehouse uses on a site that fronts onto an arterial roadway, McNeil Drive. The zoning will provide a transition from the industrial uses (LI zoning) to the south, across McNeil Drive, to the residential uses to the north (The Cove at Los Indios neighborhood).

3. The proposed zoning should allow for a reasonable use of the property.

The proposed W/LO-CO zoning will allow the applicant to bring the existing uses on this site into conformance with the City of Austin Land Development Code land use regulations.

EXISTING CONDITIONS

Site Characteristics

The site under consideration is developed with a two-story office building, with an adjacent warehouse structure (DAC International). There is a single-family residential neighborhood behind the property to the north. The lots to the south, across McNeil Drive, are developed with industrial uses (Northwest Techniplex: IREX, Texas Instruments, etc.). There is a Daycare Services-Commercial use (Stepping Stone School) and a General Retail Sales-Convenience use (Thrifty Nifty Donation and Resale Shop) to the east. The tract of land to the west contains a multifamily complex (Madison at Stone Creek Apartments).

Environmental

The site is located over the North Edwards Aquifer Recharge Zone. It is in the Desired Development Zone. The site is in the Rattan Creek Watershed, which is classified as a Suburban Watershed by Chapter 25-8 of the City's Land Development Code.



According to flood plain maps there is no floodplain within or adjacent to the project boundary.

Standard landscaping and tree protection will be required in accordance with LDC 25-2 and 25-8 for all development and/or redevelopment.

Numerous trees will likely be impacted with a proposed development associated with this rezoning case. Please be aware that an approved rezoning status does not eliminate a proposed development's requirements to meet the intent of the tree ordinances. If further explanation or specificity is needed, please contact the City Arborist at 974-1876. At this time, site specific information is unavailable regarding other vegetation, areas of steep slope, or other environmental features such as bluffs, springs, canyon rimrock, caves, sinkholes, and wetlands.

Under current watershed regulations, development or redevelopment on this site will be subject to the following water quality control requirements:

 Structural controls: Sedimentation and filtration basins with increased capture volume and 2 year detention.

At this time, no information has been provided as to whether this property has any pre-existing approvals that preempt current water quality or Code requirements.

Impervious Cover

The maximum impervious cover allowed by the W/LO zoning district would be 70%. However, because the watershed impervious cover is more restrictive than the zoning district's allowable impervious cover, the impervious cover is limited by the watershed regulations.

Under current watershed regulations, development or redevelopment on this site will be subject to the following impervious cover limits:

Development Classification	% of Net Site Area	% NSA with Transfers	
Single-Family Residential	45%	50%	
(min. lot size 5750 sq. ft.)	1		
One or Two Family Residential	55%	60%	
(lot size < 5750 sq. ft.)			
Multifamily Residential	60%	65%	
Commercial	65%	70%	

In the Water Quality Transition Zones, impervious cover is limited to 30%.

Site Plan Comments

Any new development is subject to Subchapter E Design Standards and Mixed Use. Additional comments relating to Subchapter E design criteria will be made when the site plan is submitted.

The site is subject to compatibility standards. Along the three sides of the property adjoining RR and SF-1-zoned properties, the following standards apply:

- No structure may be built within 25 feet of the property line.
- No structure in excess of two stories or 30 feet in height may be constructed within 50 feet of the property line.



- No structure in excess of three stories or 40 feet in height may be constructed within 100 feet of the property line.
- No parking or driveways are allowed within 25 feet of the property line.
- In addition, a fence, berm, or dense vegetation must be provided to screen adjoining properties from views of vehicle parking, mechanical equipment, storage, and refuse collection.

Further comments will be provided upon submittal of the site plan.

Stormwater Detention

At the time a final subdivision plat, subdivision construction plans, or site plan is submitted, the developer must demonstrate that the proposed development will not result in additional identifiable flooding of other property. Any increase in stormwater runoff will be mitigated through on-site stormwater detention ponds, or participation in the City of Austin Regional Stormwater Management Program if available.

Transportation

The Austin Metropolitan Area Transportation Plan calls for 140 feet of right-of-way for McNeil drive. Additional right-of-way dedication will be required at the time of subdivision or site plan application. [LDC, Sec. 25-6-51 and 25-6-55].

A traffic impact analysis was not required for this case because the traffic generated by the proposed zoning does not exceed the threshold of 2,000 vehicle trips per day. [LDC, 25-6-113]

Existing Street Characteristics:

Name	ROW	Pavement	Classification	Sidewalks	Bike Route	Capital Metro
McNeil Drive	90'	60'	Arterial	No	No	No

Water and Wastewater

The landowner intends to serve the site with City of Austin water and wastewater utilities. The landowner, at own expense, will be responsible for providing any water and wastewater utility improvements, offsite main extensions, utility relocations and or abandonments required by the land use. The water and wastewater utility plan must be reviewed and approved by the Austin Water Utility for compliance with City criteria. All water and wastewater construction must be inspected by the City of Austin. The landowner must pay the City inspection fee with the utility construction. The landowner must pay the tap and impact fee once the landowner makes an application for a City of Austin water and wastewater utility tap permit.

FYI. City wastewater service is currently not available to serve the site, and will require a Service Extension Request to extend wastewater service to the site if On-Site Sewage Facilities are not utilized. For more information pertaining to the Service Extension Request process and submittal requirements contact James Grabbs with the Austin Water Utility, Utility Development Services at 625 E. 10th St., 7th floor. Ph: 512-972-0207. For more information pertaining to the On-Site Sewage

Facilities process and submittal requirements contact Loan Nguyen with the Austin Water Utility, Utility Development Services at 625 E. 10th St., 7th floor. Ph. 512-972-0261.

