NEIGHBORHOOD PLAN AMENDMENT REVIEW SHEET

NEIGHORHOOD PLAN: Dawson Neighborhood Plan

<u>CASE#</u>: NPA-2011-0001.01

PC DATE: July 12, 2011 June 28, 2011 (hearing cancelled)

ADDRESS/ES: 141 West Oltorf Street

SITE AREA: 0.1472 acres

<u>APPLICANT/OWNER</u>: Kathleen Pixley

AGENT: Kathleen Pixley

TYPE OF AMENDMENT:

Change in Future Land Use Designation

From: Single Family

To: Mixed Use or Mixed Use/Office

Base District Zoning Change

Related Zoning Case: C14-2011-0015 From: SF-3-NP To: GO-MU-CO-NP

NEIGHBORHOOD PLAN ADOPTION DATE: August 27, 1997

PLANNING COMMISSION RECOMMENDATION: Pending.

STAFF RECOMMENDATION: Not Recommended

BASIS FOR STAFF'S RECOMMENDATION: The plan amendment and zoning change request does not meet the following Goals, Objectives, and Action Items:

Neighborhood Character

- 1. Preserve the character of the Dawson Neighborhood.
 - Objective: Preserve the residential character of the interior of the neighborhood and the commercial character of South First Street and South Congress Avenue.
 - Objective: Preserve the quiet nature of the Dawson neighborhood.
 - Objective: Preserve the friendly, family-oriented atmosphere.


Action Items:

- The Planning Commission and City Council should uphold and preserve the residential zoning of the interior of the neighborhood. They should not allow lots outside the Congress and South First Street corridors to be zoned for commercial or more intensive uses.
- The Dawson Neighborhood Association will publicize through its newsletter the requirements and restrictions on home based businesses to support very small businesses while still maintaining the residential integrity of the interior of the neighborhood.
 - The Development Review and Inspection Department should aid this effort by increasing the enforcement of existing ordinances regarding home-based businesses, with either additional staff, or a reallocation of existing staff.

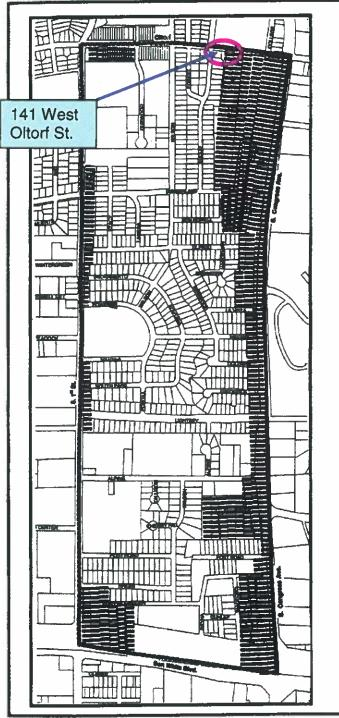
Business and Commerce

- 4. Encourage appropriate business development.
 - Objective: Form a Dawson business coalition.
 - Objective: Encourage types of new businesses and building types that are compatible with the neighborhood and its other existing businesses.

 Objective: Improve aesthetics along the neighborhood perimeter.



• Objective: Increase awareness of the businesses in the Dawson neighborhood.





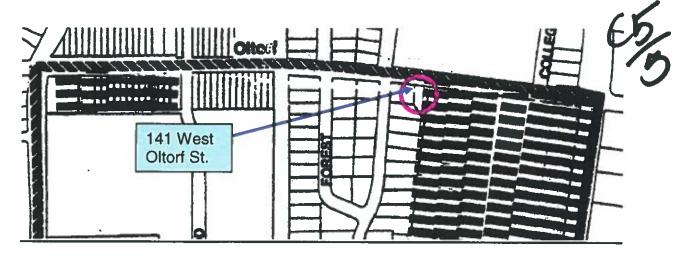
Dawson Neighborhood Plan

Figure 3: Dawson Neighborhood Commercial Corridors

The shaded areas represent the commercial corridors of the Dawson neighborhood, South First Street and South Congress Avenue. Located along major streets, and within easy walking distances of the neighborhood's houses and apartments, these corridors house a mix businesses serving the needs of the neighborhood and the City as a whole.

Compatibility is important to the continued success the existing businesses in the Dawson neighborhood. New businesses should not be of a type that will detract from established businesses, or the neighborhood as a whold. Compatibility will be especially important as the proposed light rail line along South Congress brings additional development pressures to the area.

N



<u>Staff Analysis:</u> When the Dawson Plan was adopted, the participants clearly intended to include this tract within the residential portion of the plan and to not add it to the commercial corridor. The lot was platted specifically as part of the residential development and the stakeholders do not want the property to transition to commercial losing the buffer that exists between the HEB parking lot to the east and the residential property immediately adjacent to the property to the west.

BACKGROUND: The plan amendment case was filed on February 28, 2011, which is within the open filing period for City Council-approved neighborhood plans located on the west side of I.H.-35.

The associated zoning case is C14-2011-0015. The zoning request is to change the zoning from SF-3-NP (Family Residence – Neighborhood Plan) to GO-MU-CO-NP (General Office-Mixed Use-Conditional Overly-Neighborhood Plan) to operate a hair salon. The conditional overly is for LR-Neighborhood Commercial uses and development standards but with one GO use for personal services, which a beauty salon is categorized as such.

The proposed future land use map change is from Single Family to either Mixed Use, which is consistent with the land use directly to the east (HEB tract) or to mixed use/office, which could serve as a lower-intensity buffer to the residential land use to the west.

The owner is currently operating a beauty salon out of her home under the Home Occupation Ordinance. A copy of the ordinance is located at the back of this report. She would like to rezone the property primarily so she can advertise her business, which she is not allowed to do under the Home Occupation Ordinance. Specifically, she would like to post a business sign in her front yard. The Home Occupation Ordinance allows signs to be posted but only if the property located on a Core Transit Corridor or a Future Core Transit Corridor. Oltorf Street is an Urban Roadway, but is not a Core Transit Corridor or a Future Core Transit Corridor. The Dawson Neighborhood Plan was completed under the City of Austin's Neighborhood Planning Program and was adopted as part of the Austin Tomorrow Comprehensive Plan on August 27, 1997. The boundaries of the planning area are:

<u>PUBLIC MEETINGS</u>: The plan amendment meeting was held on April 20, 2011. One hundred forty meeting notices were mailed to property owners and utility account holders within 500 feet of the property, in addition to members of the Dawson Planning Contact Team and to environmental groups and neighborhood organizations registered on the City's Community Registry. Nine stakeholders attended the meeting, in addition to the applicant and one city staff member.

After Ms. Pixley's presentation, the following questions were asked:

Will your site have to comply with Commercial Design Standards?

Neither the applicant nor City staff were able to answer the question at the meeting; however, below is the response to the question from Amber Mitchell in the Development Assistance Center:

Ms. Pixley may be able to qualify for a site plan exemption if the improvements are less than 1,000 sq ft of new impervious cover. If not and assuming this is subject to design standards she would likely have to have some type of alternative compliance since they are only adding parking, but I'm a little concerned about your applicant's ability to get 3 parking spaces in front of her house; it doesn't appear that she can meet our dimensional requirements. I found an old building permit that stated her building is *1,114 s.f. If that's the case she only needs three spaces: 1114/275 * .80 (the urban core reduction). It still amounts to four because she'll have to have an access aisle for the accessible space. She'll probably exceed 1,000 square feet with three spaces plus the access aisle and drive aisle behind the parking spaces, unless she already has a lot of existing paving on her property. If this is the case she'd submit a D site plan (construction, no land use) with the Land Use Review division and request Alternative Equivalent Compliance for Commercial Design Standards. My guess is that the sidewalks would be required at a minimum.

*Note: TCAD has the building size at 888 square feet.

Will you have enough space on your property to provide the required parking?

Kathi Pixley said she spoke to a planner in the Development Assistance Center and was told, based on the size of her home of 888 square feet so she will need three parking spaces, plus one wheelchair accessible space. She believes she can fit the three spaces in her front yard, with the one accessible parking space near the rear of the home with a ramp leading to the back door.

<u>Before you purchased the house, you knew it was residentially zoned and that the</u> <u>Dawson Planning Contact Team would not support any upzoning. Why did purchase</u> <u>the property anyway?</u>

Kathi said she was fully aware of the situation because she spoke with members of the Dawson Planning Contact team prior to purchasing the home, but she said the home "talked to her" and she felt compelled to purchase it anyway.

If you were specifically looking for a commercial property for your beauty salon, why didn't you purchase a commercially-zoned property?

Kathi said the commercial properties were not within her price-range because it was at the peak of the house bubble.

After the discussion, members of the planning contact team and other attendees said it was not personal against Ms. Pixley, but they do not support her proposed changes. They are concerned about "commercial creep" into the established residential areas and have successfully fought against other single family homes along Oltorf from converting to commercial.

Letters in opposition from the Dawson Planning Contact with an informal petition against the case are on page 8. Other stakeholders' letters of opposition start on page 20.

On July 1, 2011, the applicant requested a 30-day postponement to the August 9, 2011 Planning Commission hearing date and the August 25, 2011 City Council hearing date. The postponement request letter is on page 8.

CITY COUNCIL DATE:July 28, 2011ACTION: (pending)CASE MANAGER:Maureen Meredith, Senior PlannerPHONE: 974-2695

EMAIL: Maureen.meredith@ci.austin.tx.us

Applicant's First Postponement Request

From: kathleen pixley

Sent: Friday, July 01, 2011 2:17 PM **To:** Meredith, Maureen **Subject:** NPA-2011-0001.01--141 W.Oltorf

hey Maureen,

I need to ask for a 30 day postponement please. Sorry to do that to you. I need to postpone both the July 12, 2011 planning commission and the July 28th, 2011 city council meeting.

kathleen pixley

Letter from the Dawson Planning Contact Team - Does not Support



To: Planning Commission and City Council Members Re: NPA-2011-0001.01 Date: 06/21/11

On June 13th, 2011 Dawson Neighborhood Planning Contact Team held a meeting in accordance with our bylaws to discuss the applicant's proposed future land use amendment from Single Family to Commercial for the property located at 141 Oltorf Street. Several members of the contact team attended the community meeting on April 20th, 2011 and relayed feedback from surrounding neighbors which was taken into consideration by the contact team. The contact team voted unanimously in opposition to the applicant's request for a Commercial land use designation. This vote was made with the following considerations:

- Page 14 of our <u>Dawson Neighborhood Plan</u> states, "Objectives: Preserve the residential character of the
 interior of the neighborhood ond the commercial character of South First Street and South Congress Avenue."
 And, "Action Items: The Planning Commission and City Council should uphold and preserve the residential
 zoning of the interior of the neighborhood. They should not allow lots autside the Congress and South First
 Street corridors to be zoned for commercial or more intensive uses."
- Also, historically, similar proposed changes to properties on this section of Oltorf were opposed and not approved. Since that time these properties have been improved as single family homes.
- The change would set a precedent for more commercial applications and expansion, "commercial creep", along Oltorf.
- Residents who live within 500 feet of this property have indicated their opposition to the change. See Attached list.
- Page 27 of the adjacent <u>Bouldin Neighborhood Plan</u> states "OBJECTIVE 3.2 A survey of homeowners on Oltorf determined that a majority did not support developing the street as a commercial corridor. However, the planning team recognizes that development pressure will continue to be a reality on Oltorf. The BCNPT recommends giving property owners the option to develop their properties as higher-density single-family uses such as townhouses and condominiums. Commercial development should only be accommodated at the major intersections with S. Congress, S. 1st, and S. 5th, and the Union Pacific Railroad Tracks. Additionally, new development on Oltorf should respect the recommendations in the adopted Dawson Neighborhood Plan."

in addition, we do not support the GO-CO-MU-NP rezoning request. The contact team requests that the Planning Commission and City Council retain SF-3-NP because it is consistent with our Plan as referenced above.

Rebecca Sheiler, Secretary Dawson Neighborhood Planning Contact Team (512) 496-9939 shellerr@southwestern.edu

-
~
121
0
Date:

Regarding Case Number: NPA-2011-0001.01

Address of Rezoning Request: 141 Oltorf Street, Austin, Texas 78704

To the Austin City Council,

We the undersigned owners of property within 500 feet of the requested zoning change described in the referenced case, do hereby protest against any change of the Land Development Code which would zone the property to any classification other than the current coning classification of SF3.

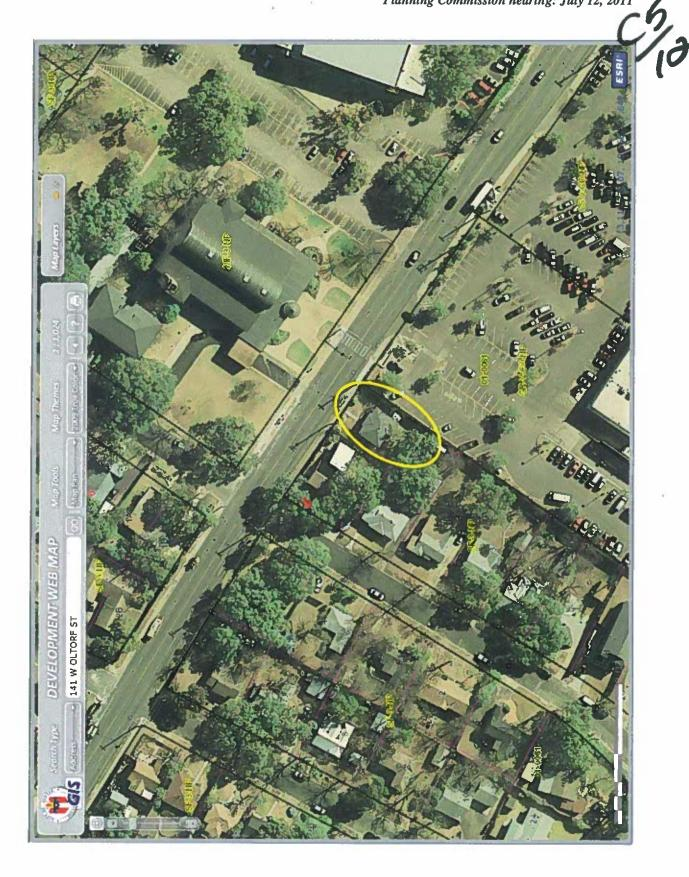
Reasons for filing this protest include :

- The change would violate the Dawson Neighborhood Plan.
- The change would violate adjacent Neighborhood Plans.
- The change would set a precedent for further applications (commercial creep) through lot by lot changes.
- Dawson FLUM has adopted VMU on the Core transit Corridors of South Congress and South First Streets. Ottorf Is not a core transit corridor × and is single family zoning for this section. This application would expand the VMU to a new street. •
 - This part of Oltorf is part of a continuous section of SF zoning from Ben White Boulevard to School for the Deaf. .
- The property would never be able to provide adequate permanent parking.

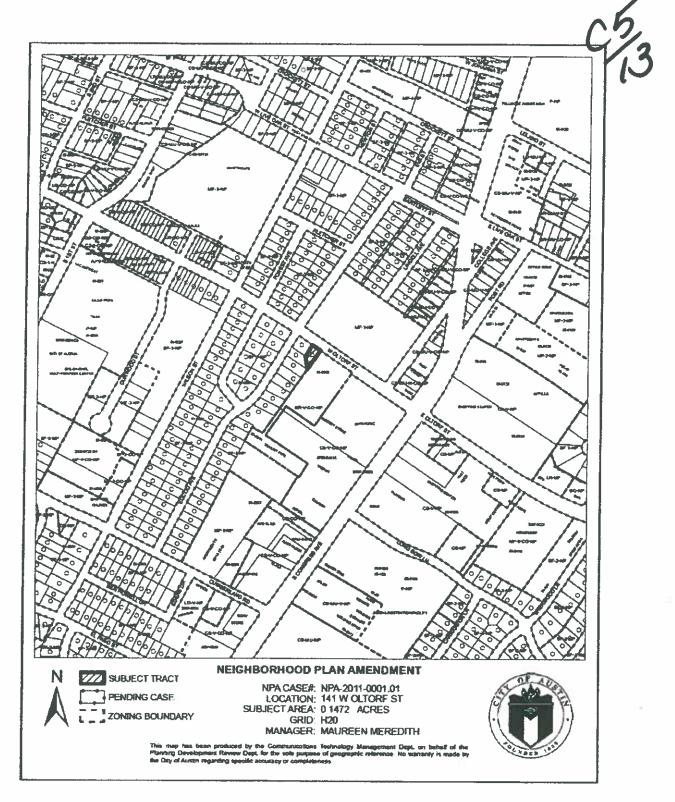
¹ A. A. Buadin A. M. Banayita 2403 Euclit AVE Topilium t a preader ² Ani Bonan AVE BORNY 2425 Freest Ani & Apilium t a preader ³ S. B. R. Ave BORNY 2425 Freest Ani & Apilium t a preader ⁴ S. M. B. D. M. Deth Brown 2409 Euclid X. Env residential neighborhood blad		Signature	Printed name	Address	Additional Comment
Aur Benar Bruch Bran		A. A. Bralin A	- 11.1 Ba + DU 18	2403 Euclan Aue	
Canolyn Mg	~~~	And Bonan		2425 Forest M.	I dout um ta preadai
Bright Bro Carolyn Mi egarding Case Number: Ni		al Bar	ALON 1365A	2419 1- acort Hu	
Carolyn M.	-	20th Bar	Beth Brann	2409 Euclide	BO NOT Marie & EUGITHERON V
	\sim	Janhun Miller	CAROL MILLER	3406 Fuero Ave	DO NOT CHANNO AVEIDANTHAND
tegarding Case Number: NPA-2011-0001.01		J D			
	čegai	rding Case Number: NPA-2011-	0001.03		

5/0

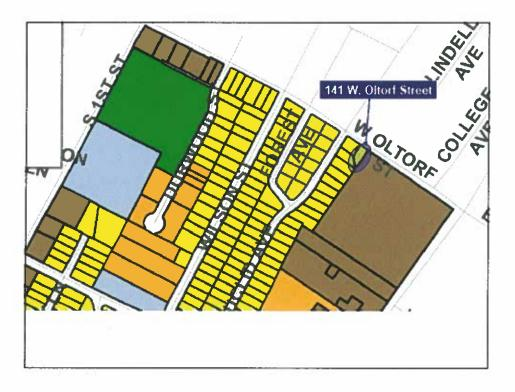
£	hal	•	tae f	82												kş.	05	
Additional Comments	Like to remen noisten		Leaflert Deuxon N'hoad Plan, 1200	•			Please been the current	10 0										
Anderess	MERAN PALAN 2404 Euched Are	CHESTER EITHE SYDE FURNIS THE	In Sindra Mc Rillan 2401 Euclid Are Ditition	OMNIEL & ORDINE 2403 FOREST AVE	PETER R DAVIS 2401 EURONDAVE	J401 Forest Ave	2421 Enelid AJE											
Prind- hance	MELLY PALAN	CHESTER EITHE	Sandra Mc Ruil In	DANIEL & OPTHE	REPER R OAVIS	Judan Voxler		dica Julia Apudara									10.1000	
signature		Clear Si	" Amelan Durillan	" Vid Brow	in his a constant or		12 but Romed Bordace	13 Malia Phyce and hodie	14 / 2 /	15	16	17	18	19 *	20	21	Regarding Case Number: NPA-2011-0001.01	
and the			<u> </u>		L <u></u>		-			17	1	<u> </u>		17	1.4] ~	

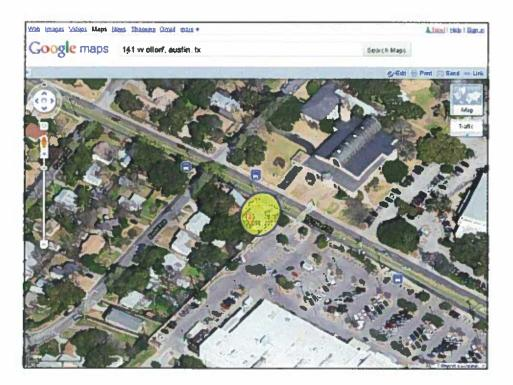


12



























C5/7














Letters in Opposition



From: Sheila Fox Sent: Tuesday, May 10, 2011 8:21 AM To: Meredith, Maureen Subject:

Dear Maureen,

1 am a homeowner in the Dawson neighborhood and a member and officer of the Dawson Neighborhood Association. 1 am also a member of

the Dawson Neighborhood Plan Team. I would like here to state my disapproval of plans related to Kathi Pixley's wanting to get a zoning and FLUM change so she can grow her home-based salon business, those changes would go against our neighborhood plan, which has been in place for something like 14 or more years. The Dawson neighborhood plan is readily available, and I know that when Ms. Pixley was first looking at the property and considering buying it, she was informed that properties on Oltorf in the Dawson neighborhood are zoned residential and that a change to commercial zoning would violate the provisions of the neighborhood plan. Many of us in the neighborhood worked long and hard in coordination with the City to develop our neighborhood plan, and we now expect City staff to uphold that Plan. In my opinion, invoking the Dawson Neighborhood Plan should end this discussion.

Sincerely,

Sheila Fox 115 Havana Austin, Tx 78704

65

From: Merubia, Sonia M Sent: Monday, May 09, 2011 5:03 PM To: Meredith, Maureen Cc: Sandy McMillan Subject: 141 W.Oltorf NPA and zoning change

Dear Ms. Meredith:

Re: NPA-2011-0001.01 & C14-2011-0015

l am against the zoning change because it is not in keeping with the Dawson Neighborhood Plan p. 14.

Thank you,

Sonia Merubia

From: Julie Woods
Sent: Tuesday, May 10, 2011 12:07 PM
To: Meredith, Maureen; Rye, Stephen; Sandy McMillan
Subject: NPA-2011-0001.01 & C14-2011-0015: 141 W. Oltorf zoning change



Dear Ms Meredith and Mr. Rye,

I would like to join with my neighbors who have expressed their opposition to the proposed zoning and neighborhood plan changes for 141 W. Oltorf. As I am sure you are aware, the neighborhood has consistently opposed efforts to bring commercial development into areas that have been residential. We have been concerned that residents of our neighborhood would be subjected to the annoyances that go with businesses operating next to their homes, including increased noise and traffic.

It is my understanding that when Ms. Pixley purchased the property she was fully aware of the restrictions placed on her use of the property and, while I sympathize with her efforts to earn a living on her property, I do not believe that the necessary zoning change would be in the best interests of the neighborhood.

Thanks for your work on this issue.

Julia Woods 2704 Wilson Street Austin, TX 78704 From: Julia Apodaca Sent: Wednesday, April 13, 2011 4:01 PM To: Meredith, Maureen Cc: Dani Apodaca Subject: Plan Amendment and Zoning Case



Dear Ms. Meredith:

Yesterday, we received a notice from the City of Austin regarding the proposed:

Plan Amendment Case Number: NPA-2011-0001.01 Zoning Case Number: C14-2011-0015

due to the proximity of our home to the proposed applications.

We will not be able to attend the community meeting about this case on April 20 because we will be out of the country. However, we would like to register our strong opposition to the proposed changes. We believe it would negatively impact the peaceful, quiet, residential nature of our beloved neighborhood. More importantly, we believe it will set a very bad precedent that would open the door for ever-increasing commercial encroachment into cherished residential neighborhoods in Dawson and nearby areas. It would also set a dangerous precedent for allowing people to turn their homes into businesses and then quickly sell them and leave without concern for how those changes affect those of us who choose to stay and live in our neighborhoods.

We respectfully request that you consider our concerns and that you register our opposition to this proposed plan amendment and zoning change request.

Sincerely, Julia and Dani Apodaca -----Original Message-----From: David Haun Sent: Tuesday, May 10, 2011 8:24 AM To: Meredith, Maureen; Rye, Stephen Subject: 141 W. Oltorf NPA and zoning change



Please put it on record that I am against the zoning change for 141 W. Oltorf. I am one of the founding officers for the Dawson Neighborhood Association and we have worked too hard to keep our neighborhood together.

Thank you,

David Haun 2700 La Mesa Dr. Austin, TX 78704 512-448-3771 -----Original Message-----From: genetitie Sent: Monday, May 09, 2011 11:17 PM To: Meredith, Maureen; Rye, Stephen Cc: Section Subject: 141 W. Oltorf, Dawson NP C5 25

Ms. Meredith and Mr. Rye: I was the original chair of the Dawson Neighborhood Plan Team in 1997 and served two terms as Dawson Neighborhood Association President and again as Chair of the Dawson NP/CT in recent years. I also served on the Planning Commission from 2000 to 2004. With my prior experience on the issue of the Dawson Plan let me add to what Sandy McMillan and Peter Davis have already sent you.

The issue of possibly rezoning of the properties that face onto Oltorf between HEB and Durwood has come up many time since our plan passed in 1998. The Dawson Plan and Contact Teams have never supported changes in zoning because of a legitimate concern of "commercial creep" which then cuts off the narrow residential heart of both our Dawson neighborhood and the contiguous Bouldin Creek residential center. Neither side of Oltorf support such rezonings. Some years ago our neighborhood church St Ignatius wanted to put an office in that same house. We likewise declined their request. Unlike Ms. Pixley they found another more suitable location. Which brings me to the point that Ms. Pixley could have leased or purchased one of the numerous small homes on South First St. that had already been rezoned and set her business up there. She instead bought a property she knew was zoned SF3 and defied her neighbors by operating a business that exceeded the home office stipulations. She has been told on numerous occasions that the Dawson Neighborhood Plan/Contact team does NOT support rezoning of this property. So might I add have we informed the members of the Planning Commission and the City Council when these issues have come up previously.

Finally, this house is in no way suitable for an office. A home office with very limited traffic maybe, but NO, GO, MU, absolutely not. In addition, the COA should not consider this a "grandfather situation" because Ms. Pixley did knowingly open a business at this location that she knew was not supported. I stand with my neighbors against this change. The COA has on too many occasions reinforced inappropriate "rezonings" based on the misguided notion that it should a) support any small business no matter what; and 2) that if you can sneak it in before code enforcement pops you it's "home safe". The COA should not continue to reward and thereby encourage this type of behavior. -- Cynthia Medlin, 2501 Wilson St., Austin, TX 78704

From: Ave Bonar Sent: Monday, May 16, 2011 2:29 PM To: Meredith, Maureen Subject: 141 W. Oltorf



Dear Ms. Meredith,

I am a homeowner in the neighborhood in which the property at 141 W. Oltorf is being considered for rezoning. I have been here since 1995 and at times have been involved with the Dawson Neighborhood Association. I was involved when the Dawson Neighborhood Plan Team worked with the city to draw up our neighborhood plan. The city gave us the opportunity to create a plan because they cared what we think.

Regarding the property at 141 W. Oltorf, it is my understanding that Kathi Pixley bought the property knowing that it was zoned residential and that there was a neighborhood plan in place that would preclude her changing the zoning to commercial. Regardless of whether she knew all of that or not, if the city allows the property to be rezoned commercial, it would set a precedent for any other residential property owner along that strip to do the same.

That part of Oltorf should not be allowed to go commercial for a number of reasons, not the least of which is that it would destroy the character of the neighborhood, which is what our neighborhood plan is intent on preserving.

That is my two cents.

Thank you,

Evelyn Bonar





Communication Recieved from citizens

March 20, 2011

Mr. Stephen Rye One Texas Center, 5th Floor 505 Barton Springs Road Austin, Texas

> Re: Case No. C14-2011-0015 Case No. NPA-2011-0001.01

Dear Sir:

Please be advised that I am Opposed to the applications for change in zoning and for amendment of the neighborhood Plan for the property in the above referenced cases. I own the property at 2403 Euclid Avenue which adjoins the west property line of applicant's property for 81.05 feet. The requested changes could materially alter the use and enjoyment of my property which I purchased in July, 2008 for my home. My wife and I will soon be 86 years of age and although she is presently in a nursing home I hope that she can be at home with me soon.

I would appreciate being informed by you of any hearing set in these cases as I would like to be heard regarding these matters.

John Brady, Jr.

cc Dawson Neighborhood Assn.

Private Restrictive Covenant Prohibits Commercial Uses

WHEREAS, said subdirs aish and desire to restrict the whi of said Addition at this time as follows:

NOW, THEREFORE, KNOW ALL MEN BY THESE PRESENTS: that we, MAY LAPRELLE PRICE, a widow, of Travis County, Texas, and MARTHA LAPRELLE EDENS, a widow, of New York City, New York, do make and publish the following restrictions to apply to all of sold lots in Extension of LaPrelle Place, as recorded in Plat Book 4, pers 247, of Travis County Plat hecords, viz:

1. All lots in suid intension of LaPrello Flace shall to known and described as residential lots, and no structure shall be erected on any of said lots other than one detached single family dwelling, having at least 800 source fast of ground floor space, evolusive of garage if said garage is a part of the residence proper.

2. No tent, shack, theiler or garage shell be cocupied as living quarters for any purpose whatsoaver on seid pramisse, prior to or after completion of a permanent dwelling, except servents' quarters may be provided.

3. No part of the Extension of LePrells Place shall ever be owned by, held for, or rented to Maximum or any person other than those of the Caucasian race; provided, however, that this clause shall not prevent the employment of such persons as domestic servants and providing customary accommodations for them on said premises.

4. All houses erected in said "stansion of LaPrelle Plase shall face either on Euclid Evenus or Forest Evenus, a cept Lot No. 7, in Block No. 1, which shall face on Oltorf Street.

5. Any violation or attempted violation of the covements or restrictions have in by any person owning a lot or lots in this Addition shall cause the title, to the lot or lots on which there is a violation or attempted violation, to revert to May Labralle Price and Martha Labralle idens, or to their heits and easigns, subjoot, however, to any valid existing liens,

6. Invalidation of any one of these covaments shall in no wise effect any of the other provisions which whe'll remain in full force and effect.

WITNESS OUR MERDS, this 4th day of Juns, A.D., 1946.

2

MAY LOPRELLA FRICE MARTHA LOPRELLA SDENS

THE STATE OF ISAAS, :

and.

BEFORE 12, the undersigned suthority, on this day personally oppeared MAY LAPERLLE PRICE, a widow, known to me to be the person whose name is subscribed to the foregoing instrument, and acknowledged to me that she excouted the sume for the purposes and consideration therein expressed.

GIVEN UNDER IT HAND AND SLAL OF OFFICE, this 5th day of June, A.D., 1946.

JAME SUMMER

Hotary Public, Travis County, Texas.

(Notary Seal) The STATE OF NEW YOEK, COUNTY OF B.Y.

BEFORS MS, the undersigned suthority, on this day personally appeared MARTHA LAPRELLI EDENS, a widow, known to me to be the person whose name is subscribed to the foregoing instrument, and ecknowledged to me that she executed the sum. for the purposes and considuration there in expressed.

(5) 29

Section 25-2-900 HOME OCCUPATIONS.

(A) A home occupation is a commercial use that is accessory to a residential use. A home occupation must comply with the requirements of this section.

(B) A home occupation must be conducted entirely within the dwelling unit or one accessory garage.

(C) Participation in a home occupation is limited to occupants of the dwelling unit, except that one person who is not an occupant may participate in a medical, professional, administrative, or business office if off-street parking is provided for that person.

(D) The residential character of the lot and dwelling must be maintained. A home occupation that requires a structural alteration of the dwelling to comply with a nonresidential construction code is prohibited. This prohibition does not apply to modifications to comply with accessibility requirements.

(E) A home occupation may not generate more than three vehicle trips each day of customer-related vehicular traffic.

(F) The sale of merchandise directly to a customer on the premises is prohibited.

(G) Equipment or materials associated with the home occupation must not be visible from locations off the premises.

(H) A home occupation may not produce noise, vibration, smoke, dust, odor, heat, glare, fumes, electrical interference, or waste run-off outside the dwelling unit or garage.

(I) Parking a commercial vehicle on the premises or on a street adjacent to residentially zoned property is prohibited.

(J) Advertising a home occupation by a sign on the premises is prohibited, except as provided under Section 25-10-156 (*Home Occupation Signs*). Advertising the street address of a home occupation through signs, billboards, television, radio, or newspapers is prohibited.

- (K) The following are prohibited as home occupations:
 - (1) animal hospitals, animal breeding;
 - (2) clinics, hospitals;
 - (3) hospital services;
 - (4) contractors yards;

C5 30

- (5) dance studios;
- (6) scrap and salvage services:

(7) massage parlors other than those employing massage therapists licensed by

the state;

- (8) restaurants;
- (9) cocktail lounges;
- (10) rental outlets;
- (11) equipment sales;
- (12) adult oriented businesses;
- (13) recycling centers;
- (14) drop-off recycling collection facilities:

(15) an activity requiring an H-occupancy under Chapter <u>25-12</u>, <u>Article 1</u> (Uniform Building Code);

(16) automotive repair services; and

(17) businesses involving the repair of any type of internal combustion engine, including equipment repair services.

Source: Section 13-2-260; Ord. 990225-70; Ord. 990520-38; Ord. 031211-11; Ord. 20090827-032.

C5 31

₿ 25-10-156 HOME OCCUPATION SIGNS.

(A) A home occupation that is allowed under Section <u>25-2-900</u> (*Home Occupations*) may display one on-premise sign bearing the name of the home occupation if the following requirements are met:

(1) The home occupation sign and the principal structure associated with the home occupation must both directly front a Core Transit Corridor or Future Core Transit Corridor.

(2) The home occupation sign may not exceed:

(a) for a sign that is placed on or attached directly to the ground, six square feet in area and three feet in height, as measured from the lower of natural or finished grade adjacent to the principal structure; or

(b) for a sign attached to a monopole of four feet in height and up to 12 inches in diameter, three square feet in area and four feet in height, with the height of both the pole and the sign measured from the lower of natural or finished grade adjacent to the principal structure.

- (3) If an electric home occupation sign is used, the sign must be:
 - (a) non-illuminated or externally illuminated;
 - (b) energy efficient, as determined by Austin Energy; and
 - (c) compliant with International Dark Sky standards for pollution reduction.

(B) A home occupation sign permitted under this section must be removed if the home occupation ceases to be used or fails to comply with the requirements of this section or Section <u>25-2-900</u> (*Home Occupations*).

Source: 20090827-032.