SUBDIVISION REVIEW SHEET



CASE NO.: C8-2012-0001.1A

Z.A.P. DATE: 2-7-12

SUBDIVISION NAME: Cearley Subdivision (Final Plat)

AREA: 3.799

LOT(S): 3

OWNER/APPLICANT: Jack Cearley

AGENT: Lenworth Consulting (Nash Gonzalez)

ADDRESS OF SUBDIVISION: CEDAR BEND DR

GRIDS: L34

WATERSHED: Walnut Creek

EXISTING ZONING:

NEIGHBORHOOD PLAN:

PROPOSED LAND USE: Commercial

ADMINISTRATIVE WAIVERS: None

VARIANCES: None

<u>SIDEWALKS</u>: Sidewalks will be provided on both sides of all internal streets and the subdivision side of boundary streets.

DEPARTMENT COMMENTS: The request is for approval of the Cearley Subdivision (Final Plat). The proposed plat is composed of 3 lots on 3.799 acres.


STAFF RECOMMENDATION: The staff recommends disapproval of the plat. This plat does not meet all applicable State and City of Austin LDC requirements.

ZONING AND PLATTING ACTION:

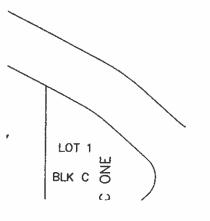
COUNTY:

JURISDICTION: Full Purpose

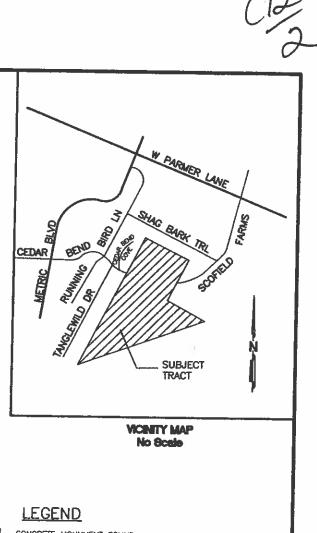
MUD: N/A



VISION



1



Clo

CONCRETE MONUMENT FOUND