AN ORDINANCE REZONING AND CHANGING THE ZONING MAP TO ADD A NEIGHBORHOOD PLAN COMBINING DISTRICT TO THE BASE ZONING DISTRICTS ON APPROXIMATELY 763 ACRES OF LAND GENERALLY KNOWN AS THE ST. JOHN NEIGHBORHOOD PLAN AREA AND TO CHANGE THE BASE ZONING DISTRICTS ON 58 TRACTS OF LAND.

BE IT ORDAINED BY THE CITY COUNCIL OF THE CITY OF AUSTIN:

PART 1. The zoning map established by Section 25-2-191 of the City Code is amended:

- i) to add a neighborhood plan (NP) combining district to each base zoning district within the property comprised of approximately 763 acres of land (the "Property"), and,
- ii) to change the base zoning districts within the Property on 58 tracts of land identified in the attached Exhibit "A" (the Tract Map),

as described in Zoning Case No. C14-2011-0115, on file at the Planning and Development Review Department and generally known as the St. John neighborhood plan combining district, locally known as the area bounded by U.S. Highway 183 on the north, U.S. Highway 290 on the south, Cameron Road to the east and Middle Fiskville Road to East Huntland Drive to Twin Crest Drive to East Croslin Street and generally along the lot line to U.S. Highway 183 on the west, in the City of Austin, Travis County, Texas, and identified in the map attached as Exhibit "B" (the Zoning Map).

- PART 2. Except as otherwise specifically provided in this ordinance, the existing base zoning districts and conditions remain in effect.
- PART 3. The base zoning districts for the 58 tracts of land are changed from commercial liquor sales (CS-1) district, commercial liquor sales-vertical mixed use building (CS-1-V) combining district, general commercial services (CS) district, community commercial (GR) district, community commercial-vertical mixed use building-conditional overlay (GR-V-CO) combining district, neighborhood commercial-vertical mixed use building (LR-V) combining district, neighborhood commercial-vertical mixed use building-conditional overlay (LR-V-CO) combining district, limited office (LO) district, limited office-conditional overlay (LO-CO) combining district, limited industrial service (LI) district, multifamily residence medium density (MF-3) district, family residence (SF-3) district to commercial-liquor sales-

neighborhood plan (CS-1-NP) combining district, commercial-liquor sales-mixed useneighborhood plan (CS-1-MU-NP) combining district, general commercial services-mixed use-neighborhood plan (CS-MU-NP) combining district, general commercial servicesmixed use-vertical mixed use building-neighborhood plan (CS-MU-V-NP) combining district, general commercial services-conditional overlay-neighborhood plan (CS-CO-NP) district, general commercial services-mixed use-conditional overlaycombining neighborhood plan (CS-MU-CO-NP) combining district, community commercial-mixed use-neighborhood plan (GR-MU-NP) combining district, community commercialconditional overlay-neighborhood plan (GR-CO-NP) combining district, neighborhood commercial-neighborhood plan (LR-NP) combining district, neighborhood commercialconditional overlay-neighborhood plan (LR-CO-NP) combining district, neighborhood commercial-mixed use-neighborhood plan (LR-MU-NP) combining district, limited officemixed use-conditional overlay-neighborhood plan (LO-MU-CO-NP) combining district, limited office-mixed use-neighborhood plan (LO-MUzNP) combining district, limited industrial service-conditional overlay-neighborhood plan (LI-CO-NP) combining district, multifamily residence medium density-neighborhood plan (MF-3-NP) combining district, multifamily residence moderate high density-neighborhood plan (MF-4-NP) combining district, family residence-neighborhood plan (SF-3-NP) combining district, publicneighborhood plan (P-NP) combining district as more particularly described and identified in the chart below:

Tract	TCAD#	COA Address	From	To (Proposed)
	234100 (portion) Approximately 5.753 acres, being a portion of LOT 1C CHEVY CHASE CENTER APARTMENTS, as recorded in Volume 45, Page 5, of the Official Plat Records of Travis County	7481 CHEVY CHASE DR	CS	CS-MU-NP
	368946	607 E ANDERSON LN		
	234109	7604 N INTERSTATE HY 35		
	234111	7616 N INTERSTATE HY 35		**
	426072 (portion) Approximately 2.879 acres, being a portion of LOT 3 CROW ADDN 1 SUBD, as recorded in Volume 96, Page 384-385, of the Official Plat Records of Travis County	7522 N INTERSTATE HY 35 A		

	426071	7522 N INTERSTATE HY 35 C		
	234110	7622 N INTERSTATE HY 35		:
2	426072 (portion) Approximately 0.175 acres, being a portion of LOT 3 CROW ADDN 1 SUBD, as recorded in Volume 96, Page 384-385, of the Official Plat Records of Travis County	7522 N INTERSTATE HY 35 A	CS-1	CS-1-MU-NP
3	234105 (portion) Approximately 2.939 acres, being a portion of LOT LOT 1C CHEVY CHASE CENTER APARTMENTS, as recorded in Volume 45, Page 5, of the Official Plat Records of Travis County	7481 CHEVY CHASE DR	CS	CS-MU-CO-NP
	426074	7522 N INTERSTATE HY 35 B	100 T	
	426073	7522 N INTERSTATE HY 35 D		
4	232582 (portion) Approximately 0.623 acres, being a portion of LOT 1-3 BLK 1 *-S 5FT OF LT 3 LOT 1-3 BLK 6 *LESS S 5FT ST JOHN'S HOME ADDN, as recorded in Volume 4, Page 42, of the Official Plat Records of Travis County and ABS 789 SUR 57.516AC JP WALLACE +PT VAC ST & ALLEY	700 DELMAR AVE	LO-CO	LO-MU-CO-NP
5	232582 (portion) Approximately 1.041 acres, being a portion of LOT 1-3 BLK 1 *-S 5FT OF LT 3 LOT 1-3 BLK 6 *LESS S 5FT ST JOHN'S HOME ADDN, as recorded in Volume 4, Page 42, of the Official Plat Records of Travis County and ABS 789 SUR 57 .516AC JP WALLACE +PT VAC ST & ALLEY	700 DELMAR AVE	CS	CS-MU-NP

6	232640	7400 N INTERSTATE HY 35	GR	GR-MU-NP
7	779030 (portion) Approximately 13.623 acres, being a portion of LOT 3 ST JOHN'S AT IH 35, as recorded in Document 200800342, of the Official Public Records of Travis County	500 E ST JOHNS AVE	CS	CS-MU-CO-NP
8	779030 (portion) Approximately 0.225 acres, being a portion of LOT 3 ST JOHN'S AT IH 35, as recorded in Document 200800342, of the Official Public Records of Travis County	500 E ST JOHNS AVE	CS-1	CS-1-MU-NP
	232657	704 E ST JOHNS AVE		
9	232658	7200 N INTERSTATE HY 35	CS	CS-MU-NP
	779029	7216 N INTERSTATE HY 35		
10	232660	614 E ST JOHNS AVE		
10	77 9 031	620.5 E ST JOHNS AVE	CS	CS-MU-NP
11	232697	7200 DUVAL ST	LO	LO-MU-NP
	231374	7100 N INTERSTATE HY 35	=_	
12	231372	7100 N INTERSTATE HY 35	CS	CS-MU-NP
42	231371	7114 N INTERSTATE HY 35		
	231373	712 E HUNTLAND DR		
13	231474	601 E ST JOHNS AVE	CS	CS-CO-NP
14	226753	816 TIRADO ST	CS	CS-MU-NP
	226757	803 TIRADO ST		
	226758	809 TIRADO ST		
15	226759	6010 N INTERSTATE HY 35	CS	CS-MU-NP
	226756	6001 MIDDLE FISKVILLE RD		
16	225458	811 CLAYTON LN	CS	CS-MU-NP
18	234123	7629 N INTERSTATE HY 35 2	LI	CS-MU-NP

24	426056 (portion) Approximately 2.709 acres, being a portion of LOT 2 BLK A CENTRAL FREIGHT LINES INC AUSTIN TERMINAL THE RESUB OF LOT 1, as recorded in Volume 96, Page 356-357, of the	907 E ST JOHNS AVE	CS; LI	CS-MU-CO-NP
23	230250	E 901 ST JOHNS AVE	CS; LI	LI-CO-NP
22	459 976	N 7105 INTERSTATE HY 35	LI	CS-MU-NP
21	231591	889 WILKS AVE	LI	P-NP
20	231592 (portion) Approximately 0.329 acres, being a portion of LOT 1 * LESS 4516 SQ FT CHRYSLER ADDN, as recorded in Volume 49, Page 1, of the Official Plat Records of Travis County	7309 N INTERSTATE HY 35	ro	LO-MU-NP
19	231592 (portion) Approximately 4.845 acres, being a portion of LOT 1 * LESS 4516 SQ FT CHRYSLER ADDN, as recorded in Volume 49, Page 1, of the Official Plat Records of Travis County	7309 N INTERSTATE HY 35	CS	CS-MU-NP
	234122	N 7623 INTERSTATE HY 35		W.
	231488 (portion) Approximately 8.134 acres, being a portion of ABS 789 SUR 57 WALLACE J P ACR 8.599	N 7513 INTERSTATE HY 35	LI	
	234121	N 7619 INTERSTATE HY 35		
	771912	7417 N INTERSTATE HY 35	CS	
	234125	7625.5 N INTERSTATE HY 35 2	П	
	231491	7509 N INTERSTATE HY 35	CS	
	771911	820 BLACKSON AVE		
(A)	234124	7635 N INTERSTATE HY 35 2		:

	Official Plat Records of Travis County			
25	230248 (portion) Approximately 7.469 acres, being a portion of ABS 789 SUR 57 WALLACE J P ACR 7.862	6901 N INTERSTATE HY 35	CS	CS-MU-NP
	230249	6937 N INTERSTATE HY 35 N 7023 INTERSTATE	Service Service	
	459974	HY 35	LI	A -
	228999	917 CAMINO LA COSTA		1997
	229002	807 CAMINO LA COSTA		100
	229001 (portion) Approximately 2.015 acres, being a portion of LOT 2 LA COSTA PHS 2 SEC 1-C, as recorded in Volume 135, Page 132D, of the Official Plat Records of Travis County	6711 N INTERSTATE HY 35		CS-MU-NP
	229004	6607 N INTERSTATE HY 35		
26	229000	6603 N INTERSTATE HY 35	CS	
	229005	6619 N INTERSTATE HY 35		
	228998 (portion) Approximately 3.853 acres, being a portion of RESUB OF LOT 1 BLOCK A, LA COSTA PHS 2 SEC 1-B, as recorded in Volume 82, Page 114C, of the Official Public Records of Travis County	6505 N INTERSTATE HY 35		
	228997	1016 LA POSADA DR		
	229003	6513 N INTERSTATE HY 35		
27	229001 (portion)	6711 N INTERSTATE	CS-1	CS-1-MU-NP

	Approximately 0.222 acres, being a portion of LOT 2 LA COSTA PHS 2 SEC 1-C, as recorded in Volume 135, Page 132D, of the Official Plat Records of Travis County	HY 35		54	
	228992	6319 N INTERSTATE HY 35			
	228994	935 LA POSADA DR	1		
28	226763 (portion) Approximately 5.652 acres, being a portion of LOT 1 LA COSTA PHS 1 SEC 1, as recorded in Volume 75, Page 224, of the Official Plat Records of Travis County	6121 N INTERSTATE HY 35	CS	CS-MU-NP	
	226764	1007 LA CALMA DR		18	
	228995	6300 LA CALMA DR	,		
	226765	6200 LA CALMA DR			
29	228996	1016 CAMINO LA COSTA	0"		
29	228177	1030 CÂMINO LA COSTA	CS	MF-3-NP	
30	228179	1044 CAMINO LA COSTA	CS	MF-4-NP	
31	228182	1114 CAMINO LA COSTA	CS	MF-3-NP	
32	228181	1130 CAMINO LA COSTA	CS	CS-MU-NP	
	377512	6221 LA CĂLMA DR			
	377513	1029 CAMINO LA COSTA			
	229006	1033 LA POSADA DR			
33	228185	105Î CAMINO LA COSTA	C C	00.10	
Ş	228184	6330 E U S HY 290	CS	CS-MU-NP	
	228183	6210 E U S HY 290			
	377516	6300 E U S HY 290			
	377515	6314 E U S HY 290			
34	228187	6420 E U S HY 290		00.3	
J 4	228186	6400 E U S HY 290	CS	CS-MU-NP	
36	231479	7514 BENNETT AVE	SF-3	P-NP	
37	231495	7506 CARVER AVE		·	
31	231506	7515 BENNETT AVE	SF-3	P-NP	
38	231520	7507 CARVER AVE	SF-3	P-NP	
	231519	7505 CARVER AVE	JA		

40	231532 231533 231531	928 BLACKSON AVE 7403 BENNETT AVE 7400 CARVER AVE	SF-3	P-NP
	231535 231535 231530	7407 BENNETT AVE 7402 CARVER AVE		
	230452	7401.5 MEADOR AVE	Vista Vista	
	230456 230455	7407 PROVIDENCE AVE 7405 PROVIDENCE AVE		
41	230450	7410 MEADOR AVE 7406 MEADOR AVE	SF-3	P-NP
	230454 230453	7403 PROVIDENCE AVE 7401 PROVIDENCE AVE		
	230463 230457	7400 BLESSING AVE 7409 PROVIDENCE AVE	(F)	
42	230468	7401 BLESSING AVE	SF-3	P-NP
43	230504	7314 BLESSING AVE	SF-3	P-NP
44	230284	7106 CARVER AVE	CS	SF-3-NP
45	230294	7007 BENNETT AVE	CS	SF-3-NP
46	230304	7104 BETHUNE AVE	CS	SF-3-NP
47	230306	7100 BETHUNE AVE	LO	SF-3-NP
48	229075	7200 GRAND CANYON DR	MF-3	SF-3-NP
49	229260	7201 GRAND CANYON DR	MF-3	SF-3-NP
50	230699	7610 CAMERON RD	GR	MF-3-NP
51	230589	7514 CAMERON RD	GR-V- CO	GR-CO-NP
52	230592	1308 MC KIE DR	LR	LR-MU-NP
	230591	7418 CAMERON RD		LIX-IVIU-INP
53	361659 (portion) Approximately 0.593 acres, being a portion of LOT 2 REAGAN HILL RESUB OF LOT 11, as recorded in Volume 92, Page 65, of the Official Plat	7400 CAMERON RD	LR-V	LR-NP

1	
2	
3	
4	
5	
2 3 4 5 6	
7	
7 8	

	Records of Travis County			
54	361659 (portion) Approximately 0.225 acres, being a portion of LOT 2 REAGAN HILL RESUB OF LOT 11, as recorded in Volume 92, Page 65, of the Official Plat Records of Travis County	7400 CAMERON RD	CS-1-V	CS-1-NP
55	230671	7316 CAMERON RD	LR-V- CO	LR-CO-NP
56	230669 (portion) Approximately 0.972 acres, being a portion of LOT 2 REAGAN HILL, as recorded in Volume 46, Page 39, of the Official Plat Records of Travis County	1319 MC KIE DR	2073	
30	230670 (portion) Approximately 0.432 acres, being a portion of LOT 1 REAGAN HILL SEC 3, as recorded in Volume 84, Page 83C, of the Official Plat Records of Travis County	7308 CAMERON RD	LR	LR-MU-NP
57	228207	7200 CAMERON RD	GR-V	GR-MU-CO-NP
58	228213	7110 CAMERON RD	GR-V	GR-MU-CO-NP
59	226791	1308 CAMINO LA COSTA	CS	CS-MU-V-NP
60	228214 772669	7000 CAMERON RD	GR-V	GR-MU-NP

PART 4. The following applies to a single-family residential use, a duplex residential use, or a two-family residential use within the boundaries of the NP:

- Front porch setback applies as set forth in Section 25-2-1602 of the Code. A.
- Mobile food establishment regulations apply as set forth in Sections 25-2-812 В. of the Code.

- C. Cottage special use is permitted on lots in residential districts within the boundaries of the NP combining district as set forth in Sections 25-2-1442 through 25-2-1444 of the Code.
- D. Urban home special use is permitted on lots in residential districts within the boundaries of the NP combining district as set forth in Sections 25-2-1421 through 25-2-1424 of the Code.
- E. Secondary apartment special use is permitted on lots in residential districts within the boundaries of the NP combining district as set forth in Sections 25-2-1461 and 25-2-1463 of the Code.
- F. Corner store special use is permitted on lots in residential districts within the boundaries of the NP combining district as set forth in Sections 25-2-1481 through 25-2-1485 of the Code.
- G. Affordable housing regulations apply in residential districts within the boundaries of the NP combining district as set forth in Sections 25-2-1407 of the Code.
- PART 5. The following applies to an existing legal lot with single-family residential use within the boundaries of the NP combining district:
 - A. The minimum lot area is 2,500 square feet.
 - B. The minimum lot width is 25 feet.
 - C. For a lot with an area of 4,000 square feet or less, the impervious coverage may not exceed 65 percent.
- PART 6. The following applies to property identified as Areas R, S, T, U and V within the St. John neighborhood plan as shown on Exhibit "C" (the Special Use Infill Tracts) and further described in the chart included in this Part.
 - Areas R, S, T, U and V may be developed as a residential infill special use as set forth in Sections 25-2-1521 through 25-2-1539 and Sections 25-2-1561 through 25-2-1569 of the Code.

Tract	TCAD Prop ID	Address
R	230699	7610 CAMERON RD

1
2
3
4
5
6
7
8
9

1	232775	1200 WHEATLEY AVE
	442507	7607 BLESSING AVE
	232774	7501 BLESSING AVE
	230541	1306 MC KIË DR
	230543	1304 MC KIE DR
	230544	1302 MC KIE DR
	230545	1300 MC KIE DR
	230546	1301 MC KIE DR
s	229276	7077 GRAND CANYON DR
3	229274	1212 WESTHEIMER DR
Т	229156	7020 GRAND CANYON DR
U	229279	1220 CAMINO LA COSTA
	228996	1016 CAMINO LA COSTA
v	228177	1030 CAMINO LA COSTA
· ·	228179	1044 CAMINO LA COSTA
	228182	1114 CAMINO LA COSTA

PART 7. The following applies to property identified as Areas A, B, C, D, E, F, G, H, I, J, K, L, M, N, O, P and Q within the St. John neighborhood plan as shown on Exhibit "C" (the Special Use Infill Tracts) and further described in the chart included in this Part.

Areas A, B, C, D, E, F, G, H, I, J, K, L, M, N, O, P and Q may be developed with the neighborhood urban center special use as set forth in Section 25-2-1521 through 25-2-1569 of the Code.

Tract	TCAD Prop ID	Address
A	234107	7745 CHEVY CHASE DR
	234106	7715 CHEVY CHASE DR
	234102	7700 CHEVY CHASE DR
	234104 (portion) Approximately 2.251 acres, being a portion of LOT B CHEVY CHASE CENTER AUSTIN, as recorded in Volume 43, Page 32, of the Official Plat Records of Travis County	7600 CHEVY CHASE
	234100 (portion)	7481 CHEVY CHASE DR
	Approximately 5.753 acres, being a portion of LOT 1C CHEVY CHASE CENTER APARTMENTS, as recorded in Volume 45, Page 5, of the Official Plat Records of Travis County	
	368946	607 E ANDERSON LN
	234109	7604 N INTERSTATE HY 35
	234111	7616 N INTERSTATE HY 35

	426072	7522 N INTERSTATE HY 35 A
	426071	7522 N INTERSTATE HY 35 C
8.4	234110	7622 N INTERSTATE HY 35
	234105 (portion)	7481 CHEVY CHASE DR
	Approximately 2.939 acres, being a portion of LOT LOT IC CHEVY CHASE CENTER APARTMENTS, as recorded in Volume 45, Page 5, of the Official Plat Records of Travis County	
	426074	7522 N INTERSTATE HY 35 B
	426073	7522 N INTERSTATE HY 35 D
	232582	700 DELMAR AVE
В	232640	7400 N INTERSTATE HY 35
	779030	500 E ST JOHNS AVE
	232657	704 E ST JOHNS AVE
_	232658	7200 N INTERSTATE HY 35
С	779029	7216 N INTERSTATE HY 35
	232660	614 E ST JOHNS AVE
	779031	E ST JOHNS AVE
D	232697	7200 DUVAL ST
	231374	7100:N INTERSTATE HY 35
	231372	7100 N INTERSTATE HY 35
F	231371	7114 N INTERSTATE HY 35
	231373	712 E HUNTLAND DR
E	231474	601 E ST JOHNS AVE
	234123	7629 N INTERSTATE HY 35 2
	234124	7635 N INTERSTATE HY 35 2
	771911	820 BLACKSON AVE
	231491	7509 N INTERSTATE HY 35
G	234125	7625 1/2 N INTERSTATE HY 35
	771912	7417 N INTERSTATE HY 35
	234121	N 7619 INTERSTATE HY 35
	231488	N 7513 INTERSTATE HY 35
	234122	N 7623 INTERSTATE HY 35
Н	231592 (portion) Approximately 4.845 acres, being a portion of LOT 1 * LESS 4516 SQ FT CHRYSLER ADDN, as recorded in Volume 49, Page 1, of the Official Plat Records of Travis County	7309 N INTERSTATE HY 35
I	459975	7101 N INTERSTATE HY 35
_	459976	N 7105 INTERSTATE HY 35
	230250	E 901 ST JOHNS AVE
	250250	TO SOT OF YOUNG WAE

1	
2	
3	
4	
5	

1	426056	907 E ST JOHNS AVE
	230248	6901 N INTERSTATE HY 35
	230249	6937 N INTERSTATE HY 35
	459974	N 7023 INTERSTATE HY 35
	228999	917 CAMINO LA COSTA
	229002	807 CAMINO LA COSTA
	229004	6607 N INTERSTATE HY 35
	229000	6603 N INTERSTATE HY 35
1	229005	6619 N INTERSTATE HY 35
	228998	6505 N INTERSTATE HY 35
	228997	1016 LA POSADA DR
	229003	6513 N INTERSTATE HY 35
	229001	6711 N INTERSTATE HY 35
	228993	6320 LA ĈALMA DR
	228992	6319 N INTERSTATE HY 35
к	228994	935 LA POSADA DR
	226763	6121 N'INTERSTATE HY 35
	226764	1007 LA CALMA DR
	228995	6300 LA CALMA DR
	226765	6200 LA CALMADR
	377512	6221 LA CALMA DR
	377513	1029 CAMINO LA COSTA
	229006	1033 LA POSADA DR
L	228185	1051 CAMINO LA COSTA
L	228184	6330 E U S HY 290
	228183	6210 E U S HY 290
250	37 7<u>5</u>1 6	6300 E U S HY 290
100000	377515	6314 E U S HY 290
	226766	6448 E U S HY 290
M	228187	6420 E U S HY 290
No.	228186	6400 E U S HY 290
N	228181	1130 CAMINO LA COSTA
0	228213	7110 CAMERON RD
	228214	7000 CAMERON RD
P	230669	1319 MC KIE DR
Q	230592	1308 MC KIE DR
ν [230591	7418 CAMERON RD

PART 8. The Property within the boundaries of the conditional overlay combining district established by this ordinance is subject to the following conditions:

A. The following conditions apply to Tract 3:

2

3

4

5

6

A 25-foot wide vegetative buffer shall be provided and maintained along the southern property line of the tract. Vegetative screening within the buffer zone must comply with the Screening Standards under Section 2.9.1 of the Environmental Criteria Manual. Improvements permitted within the vegetative buffer zone are limited to screening, drainage, underground utility improvements or those improvements that may be otherwise required by the City of Austin or specifically authorized in this ordinance.

- В. The following conditions apply to Tract 4:
 - 1. Vehicular access from the Property to Delmar Avenue is prohibited. All vehicular access to the Property shall be from other adjacent public streets or through other adjacent property.
 - 2. A site plan or building permit for the Property may not be approved, released, or issued, if the completed development or uses of the Property, considered cumulatively with all existing or previously authorized development and uses, generate traffic that exceeds 2,000 trips per day.
- C. The following conditions apply to Tract 7:

A 25-foot wide vegetative buffer shall be provided and maintained along the northern property line of the tract. Vegetative screening within the buffer zone must comply with the Screening Standards under Section 2.9.1 of the Environmental Criteria Manual. Improvements permitted within the vegetative buffer zone are limited to screening, drainage, underground improvements or those improvements that may be otherwise required by the City of Austin or specifically authorized in this ordinance.

D. The following conditions apply to Tracts 13 and 58:

> A 25-foot wide vegetative buffer shall be provided and maintained along the western property line of the tract. Vegetative screening within the buffer zone must comply with the Screening Standards under Section 2.9.1 of the Environmental Criteria Manual. Improvements permitted within the vegetative zone are limited to screening, drainage, underground utility improvements or those improvements that may be otherwise required by the City of Austin or specifically authorized in this ordinance.

E. The following conditions apply to Tract 23:

1. The following uses are prohibited uses of the property:

Resource extraction Basic industry

Recycling center

F. The following conditions apply to Tract 24:

A 25-foot wide vegetative buffer shall be provided and maintained along the eastern property line of the tract. Vegetative screening within the buffer zone must comply with the Screening Standards under Section 2.9.1 of the Environmental Criteria Manual. Improvements permitted within the vegetative buffer zone are limited to screening, drainage, underground utility improvements or those improvements that may be otherwise required by the City of Austin or specifically authorized in this ordinance.

G. The following conditions apply to Tract 57:

A 25-foot wide vegetative buffer shall be provided and maintained along the northern and western property lines of the tract. Vegetative screening within the buffer zone must comply with the Screening Standards under Section 2.9.1 of the Environmental Criteria Manual. Improvements permitted within the vegetative buffer zone are limited to screening, drainage, underground utility improvements or those improvements that may be otherwise required by the City of Austin or specifically authorized in this ordinance.

- H. The following conditions apply to Tract 51:
 - 1. A site plan or building permit for the Property may not be approved, released, or issued, if the completed development or uses of the Property, considered cumulatively with all existing or previously authorized development and uses, generate traffic that exceeds 2,000 trips per day.
 - 2. The following uses of the Property are prohibited:

Commercial off-street parking Pawn shop services Exterminating services

Business or trade school

Business support services

Outdoor sports and recreation

Drop-off recycling collection facility

Personal improvement services

Theater

Restaurant (general)

Communications services
General retail sales (general)
Funeral services
Hotel-Motel
Indoor entertainment
Indoor sports and recreation
Outdoor entertainment

Automotive sales
Automotive rentals
Automotive repair services
Automotive washing (of any type)
Hospital services (limited)
Hospital services (general)
Research services

- 3. Drive-in services is prohibited as an accessory use to a restaurant (general) use and a restaurant (limited) use.
- 4. A 25-foot wide vegetative buffer shall be provided and maintained along the eastern property line of the tract. Vegetative screening within the buffer zone must comply with the Screening Standards under Section 2.9.1 of the Environmental Criteria Manual. Improvements permitted within the vegetative buffer zone are limited to screening, drainage, underground utility improvements or those improvements that may be otherwise required by the City of Austin or specifically authorized in this ordinance.
- I. The following conditions apply to Tract 55:
 - 1. A food sales use is a prohibited use of the Property.

Except as otherwise specifically restricted under this ordinance, the Property may be developed and used in accordance with the regulations established for the respective base districts, the mixed use combining district, and other applicable requirements of the City Code.

PASSED AND APPROVED				
, 20	§ § 012 §			
		Lee Leffingwell Mayor		
PPROVED:	ATTES	Γ:		
Karen M. Kennar City Attorney	rd	Shirley A. Gentry City Clerk		
	A STATE OF THE STA			

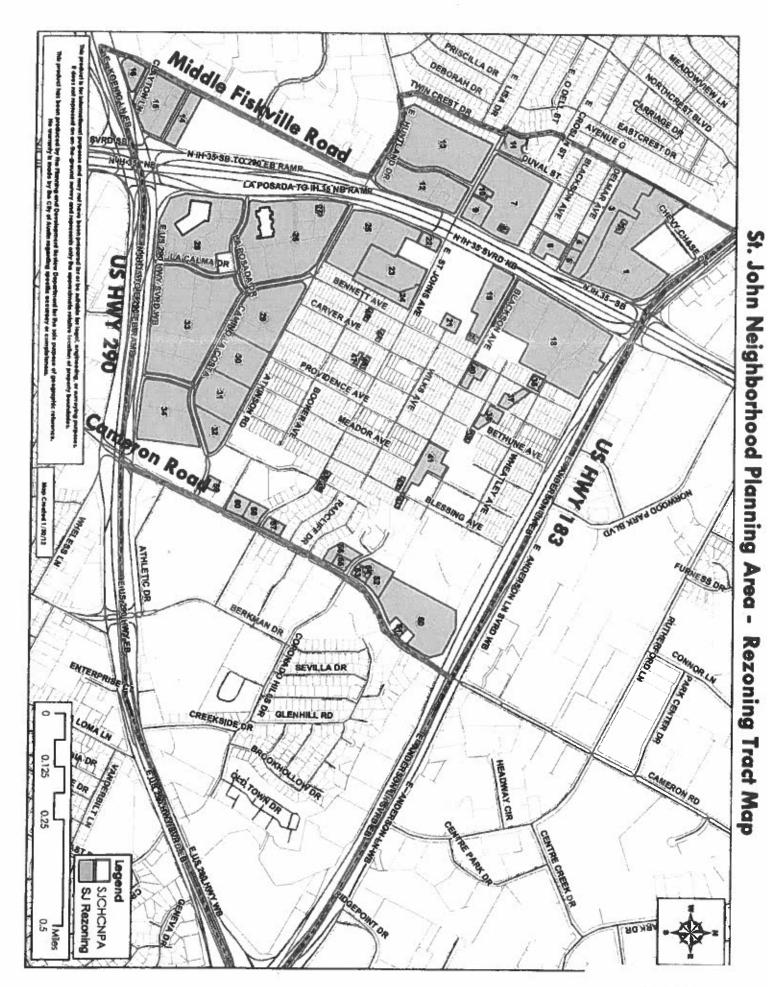
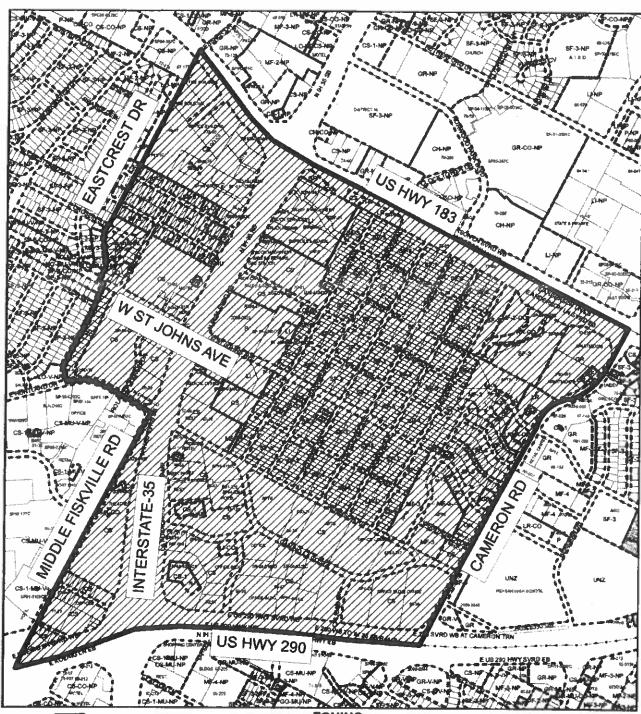
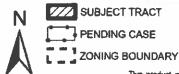


Exhibit A





1" = 1000"

ZONING

ZONING CASE#: C14-2011-0115 ST. JOHN NP REZONING AREA

This product is for informational purposes and may not have been prepared for or be suitable for legal, engineering, or surveying purposes. It does not represent an on-the-ground survey and represents only the approximate relative location of property boundaries.

This product has been produced by CTM for the sole purpose of geographic reference. No warranty is made by the City of Austin regarding specific accuracy or completeness.



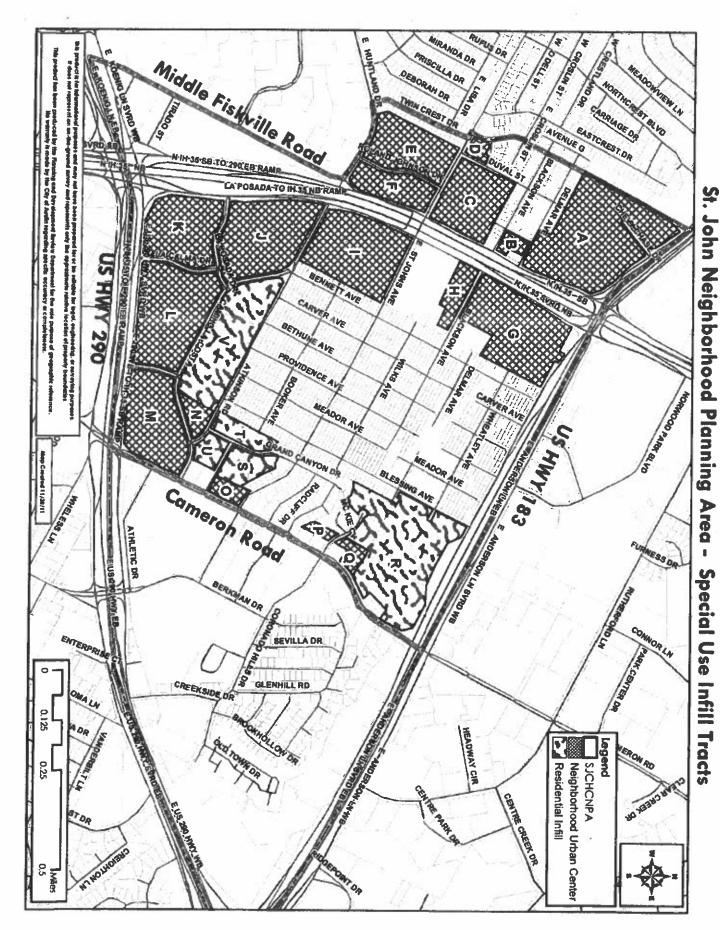


Exhibit C