ZONING CHANGE REVIEW SHEET



<u>CASE</u>: C14-2012-0015 Pressler Park, II

P.C. DATE: 03/13/12

ADDRESS: 315 Pressler

AREA: 1.02 acres

APPLICANT: Parkview Partners (Jimmy Nassour), Pressler Park, L.L.C. (Larry Peel)

AGENT: Alice Glasco Consulting (Alice Glasco)

NEIGHBORHOOD PLAN AREA: Old West Central Austin

CAPITOL VIEW: No

T.I.A.: No.

WATERSHED: Town Lake

DESIRED DEVELOPMENT ZONE: Yes

ZONING FROM: LI-CO-NP, Limited Industrial, Conditional Overlay, Neighborhood Plan.

ZONING TO: CS-NP, General Commercial Services, Neighborhood Plan.

SUMMARY STAFF RECOMMENDATION:

Staff recommends CS-CO-NP, General Commercial Services, Conditional Overlay, Neighborhood Plan. The Conditional Overlay would prohibit the following uses: drop-off recycling collection facilities, exterminating services, adult oriented businesses, and adult lounges and would make the following uses conditional uses: automotive rentals, automotive repair services, automotives sales, automotive washing (of any type), commercial blood plasma center, construction sales and service, convenience storage, equipment repair services, equipment sales, guidance services, laundry services, maintenance and service facilities, residential treatment, and service stations.

WATERFRONT PLANNING ADVISORY BOARD:

This case was reviewed by the Waterfront Planning Advisory Board on February 13th and they recommended approval of the case on a vote of 4-0.

PLANNING COMMISSION RECOMMENDATION:

DEPARTMENT COMMENTS:

This zoning case is within the boundaries of the Old West Austin Neighborhood Plan. The Old West Austin Neighborhood Plan does not include an adopted Future Land Use Map and therefore the requested zoning change of LI-CO-NP to CS-NP does not require a neighborhood plan amendment. The subject properties are within the "South of 6th Street" area identified in the Old West Neighborhood Plan. For this area, the neighborhood plan states that "the neighborhood plan supports property owners' requests to rezone LI properties to W/LO, MF-1 through MF-6, and CS-CO with the Neighborhood Plan Combining District special use category 'Neighborhood Mixed Use Building' (for the CO, see list of uses identified as restricted in this plan under item #5)." The Conditional Overlay detailed in Action #5 recommends that CS zoning have prohibited uses for drop-off recycling collection facilities,

exterminating services, adult oriented businesses, and adult lounges. In addition, it outlines conditional uses for automotive rentals, automotive repair services, automotives sales, automotive washing (of any type), commercial blood plasma center, construction sales and service, convenience storage, equipment repair services, equipment sales, guidance services, laundry services, maintenance and service facilities, residential treatment, and service stations. The requested general commercial services zoning (CS) is consistent with the plan's goal for this area because it does include the conditional overlay for CS zoning recommended in the neighborhood plan. The inclusion of a conditional overlay with the aforementioned prohibited and conditional uses would make the proposed rezoning consistent with the Old West Neighborhood Plan.

This zone change request is located in the Lamar Subdistrict of the Waterfront Overlay District. The zone change request is not located within either the primary or the secondary setback of the Lamar Subdistrict. One of the stated goals of the Waterfront Overlay District is to "eliminate industrial uses". This zone change will effectively eliminate any future industrial development on this property. The Waterfront Planning Advisory Board recommended approval of the zone change request at their meeting of February 13th. This zone change request also has the support of the Old West Austin Neighborhood Association.

BASIS FOR RECOMMENDATION:

1. Zoning changes should promote compatibility with adjacent and nearby uses.

Granting CS-CO-NP would be in keeping with the Old West Austin Neighborhood Plan which calls for property zoned Limited Industrial (LI) to be down zoned to General Commercial Service (CS) or less intensive zoning.

EXISTING ZONING AND LAND USES:

	ZONING	LAND USES
SITE	LI-CO-NP	Warehouse
NORTH	LI-CO-NP	Warehouse
SOUTH	P-NP	Parkland
EAST	P-NP	Parkland
WEST	LI-CO-NP	Warehouse/Storage lot

CASE HISTORIES:

CASE NUMBER	REQUEST	PLANNING COMMISSION	CITY COUNCIL
C14-07-0057 507 Pressler St.	From CS-MU-CO-NP to CS-MU-CO-NP	Approved CS-MU-CO-NP [Vote: 7-0]	Approved CS- MU-CO-NP [Vote: 5-0]

NEIGHBORHOOD ORGANIZATION:

- Austin Neighborhoods Council
- West End Austin Alliance

Old West Austin Neigh. Assoc.

SCHOOLS:



Matthews Elementary School, O'Henry Middle School, Austin High School

SITE PLAN:

This project is within the Waterfront Overlay Sub-district. 25-2-715 (C) Copies of administrative site plans submitted within the Waterfront Overlay shall be provided to the board to assist in maintaining a comprehensive understanding of all development activity affecting the waterfront.

Any new development is subject to Subchapter E. Design Standards and Mixed Use.

This site is located in the [Desired Development Zone]. Expiration for a site plan will be three years from the date of approval however; under Project Duration [25-1-535(C)(3)] the site plan can only be extended to a maximum of five years from initial submittal date.

FYI - The following zoning overlays apply - Old West Austin NHP, Parkland Dedication Fee Zone, Comprehensive Cultural Resources, Residential Design Standards, and a tiny portion of this tract is in the Scenic Roadway Overlay. Additional comments will be made when the site plan is submitted.

TRANSPORTATION:

The Austin Transportation Dept. has determined that Pressler Street will need to be built south of the Union Pacific Railroad and has determined that Paul Street will also need to be ended properly. If the requested zoning is granted, it is recommended that these two street improvements be required as a condition of zoning. The construction of these two street improvements may be deferred to the site plan stage.

A traffic impact analysis was not required for this case because the traffic generated by the proposed zoning does not exceed the threshold of 2,000 vehicle trips per day. [LDC, 25-6-113]

There are no bike lanes classified in the Bicycle Plan for Pressler Street and Paul Street.

Capital Metro bus service is not available along Pressler Street and Paul Street.

There are no existing sidewalks along Pressler Street and Paul Street.

Existing Street Characteristics:

Name	ROW	Pavement	Classification	ADT
Pressler Street Paul Street	50' 35'	Varies Varies	Collector Collector	899 N/A
Union Pacific Railroad	Varies	N/A	Railway	N/A

ENVIRONMENTAL:

- Cla
- 1. The site is located over the Edwards Aquifer Recharge Zone. The site is located in the Town Lake Watershed of the Colorado River Basin, which is classified as an Urban Watershed by Chapter 25-8 of the City's Land Development Code. It is in the Desired Development Zone.
- 2. Impervious cover is not limited in this watershed class; therefore the zoning district impervious cover limits will apply.
- 3. This site is required to provide on-site structural water quality controls (or payment in lieu of) for all development and/or redevelopment when 5,000 s.f. cumulative is exceeded, and detention for the two-year storm. At this time, no information has been provided as to whether this property has any pre-existing approvals which would preempt current water quality or Code requirements.
- 4. According to flood plain maps, there is no flood plain within the project area.
- 5. Trees will likely be impacted with a proposed development associated with this rezoning case. Please be aware that an approved rezoning status does not eliminate a proposed development's requirements to meet the intent of the tree ordinances. If further explanation or specificity is needed, please contact the City Arborist at 974-1876. At this time, site specific information is unavailable regarding other vegetation, areas of steep slope, or other environmental features such as bluffs, springs, canyon rimrock, caves, sinkholes, and wetlands.
- 6. Standard landscaping and tree protection will be required in accordance with LDC 25-2 and 25-8 for all development and/or redevelopment.

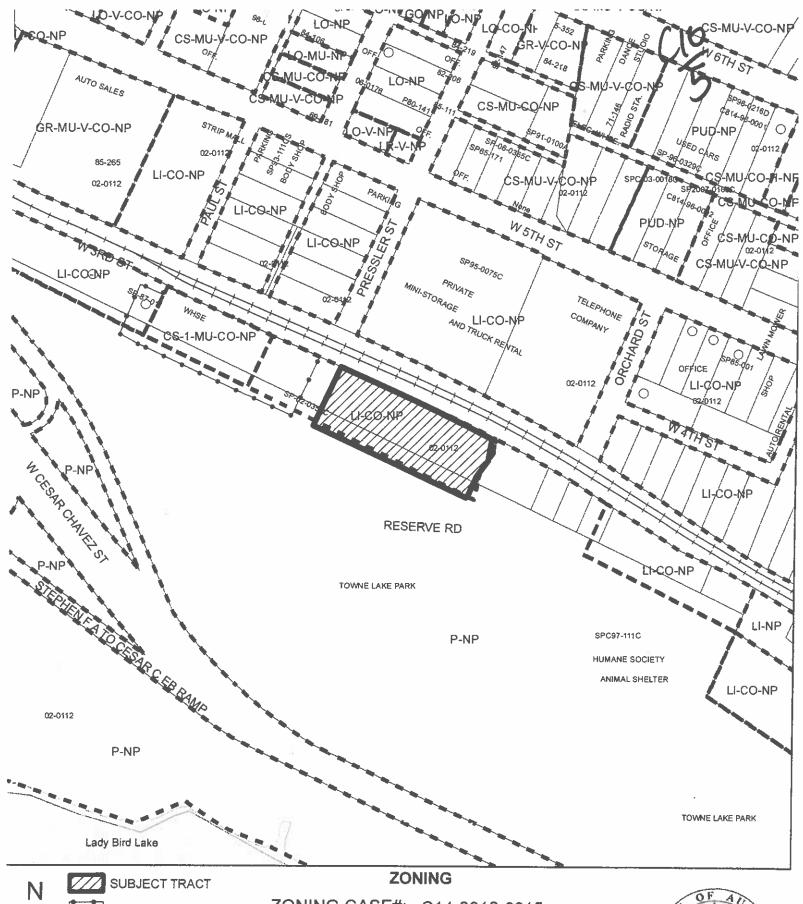
CITY COUNCIL DATE: April 5th, 2012 ACTION:

ORDINANCE READINGS: 1ST 2ND 3RD

ORDINANCE NUMBER:

CASE MANAGER: Clark Patterson PHONE: 974-7691

Clark.patterson@ci.austin.tx.us





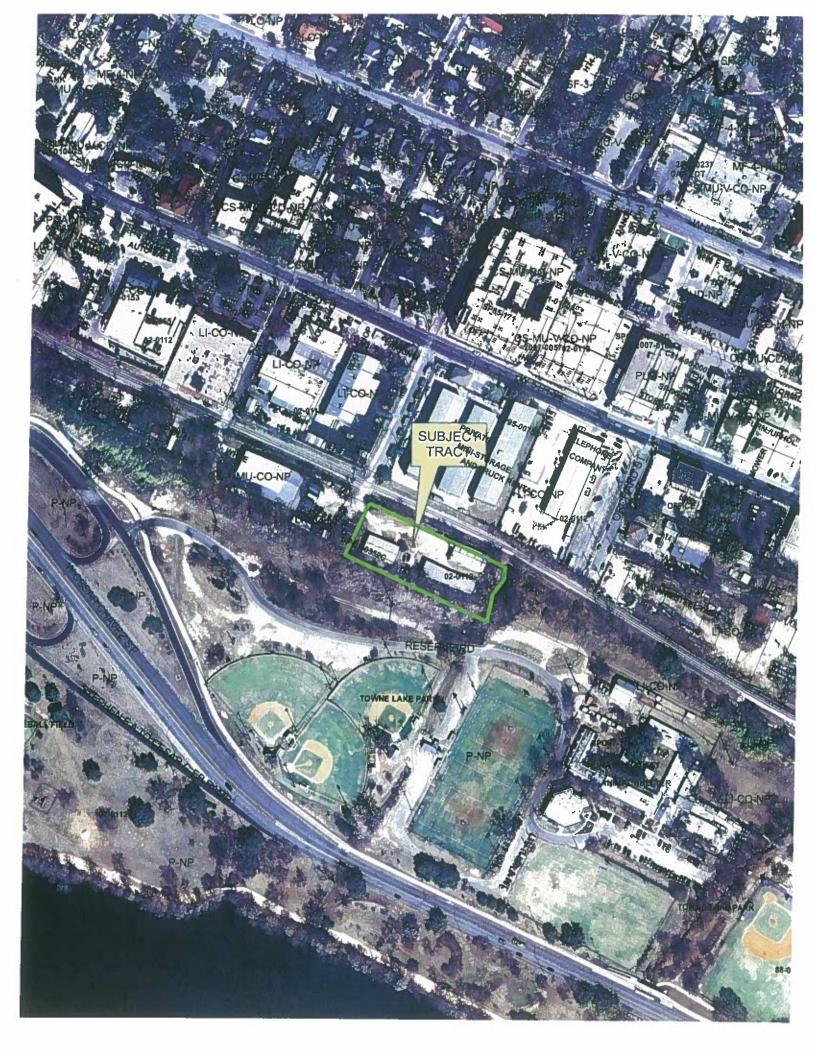
1" = 2001


ZONING CASE#: C14-2012-0015

This product is for informational purposes and may not have been prepared for or be suitable for legal, engineering, or surveying purposes, it does not represent an on-the-ground survey and represents only the approximate relative location of property boundaries.

This product has been produced by CTM for the sole purpose of geographic reference. No warranty is made by the City of Austin regarding specific accuracy or completeness.








Google earth

feet 10 meters



Google earth



Google earth

feet 10 meters 3



February 21, 2012

City of Austin

Attn: Clark Patterson

RE: C14-2012-0008 and C14-2012-0015

On behalf of Old West Austin Neighborhood Association (OWANA) through resolution approved by the current Steering Committee on January 6, 2012, OWANA wishes to express its support for the zoning change for cases C14-2012-0008(300 Pressler & 1409& 1501 West 3rd St); and C14-2012-0015(315 Pressler St). We understand and support the change of zoning from LI_CO-NP Limited Industrial Service district and CS-1-MU-CO Commercial-Liquor Sales district to CS-NP General Commercial Services District with the condition that the project complies with the Waterfront Overlay restrictions and no more than 10% of the project is non-residential.

Furthermore OWANA supports the preservation of ROW for Pressler Drive south of the UPRR, its improvement, maintenance, and creation of a vehicular and pedestrian connection through this development to Caesar Chavez.

IF you have questions please contact Larry Halford.

Regards,

Larry Halford

512-797-5917

Chair of Zoning and Land Use Committee - OWANA



category should be permitted, with the exception of 1008 Baylor Street and 1111 W. 11th Street due to consideration of conditions that insure compatibility with a residential character of the core. Preservation of existing older residential structures is strongly encouraged.

- In the Lamar District, 6th 15th Street (lots between the center line of Lamar and the western edge of the residential area, defined above). 1201 and 1203 Baylor Street are included within the Lamar District. Allow mixed use development. Heights should be limited to 40 feet. The neighborhood plan recommends rezoning all CS and CS-1 properties on Lamar to allow mixed use development.
- In the **North 6th Street District** (lots along the north side of 6th Street): No zoning changes to a more permissive category. Exceptions:
 - If zoned SF-3, allow rezoning to NO-MU-CO, where the CO is: fewer than 40 trips/day, business access through alley is prohibited (though residential access through alley is acceptable), business access through a street with minimum of width of 36' is required, and there shall be a 10' vegetative buffer or a 6' masonry fence that separates the business use (including parking) and adjacent residential property. Owner-occupied is encouraged.
 - Existing properties with MF zoning or an MF use on the north side of 6th St. may be rezoned / re-developed to include a commercial component consistent with this plan (a square footage ratio of 3:1, residential to commercial). Any redevelopment must not negatively impact surrounding residences, considering factors including but not limited to height, traffic, visual character, and other compatibility concerns.
 - Rezonings of commercially zoned properties that do not change the base district but add mixed use should be permitted, if the existing building and character are maintained. Preservation of existing single-house structures is strongly encouraged.
- In the area **South of 6th Street** (all lots south of the center line of 6th Street):
 - The neighborhood plan supports property owners' requests to rezone LI properties to W/LO, MF-1 through MF-6, and CS-CO with the Neighborhood Plan Combining District special use category "Neighborhood Mixed Use Building" (for the CO, see list of uses identified as restricted in this plan under item #5).
 - No rezonings to a commercial category more permissive than CS-CO (as specified under item #5) should be permitted, except as noted above for LI properties.
 - On the south side of 6th Street, for the lots fronting on 6th, no zoning changes to a more permissive base district should be permitted. Rezonings that do not change the base district but add mixed use capability should be permitted, if the existing building and character are maintained. Preservation of existing single-house structures is strongly encouraged.

01/12

Action 2:

Apply the Neighborhood Plan Combining District special use category "Neighborhood Mixed Use Building" and the Mixed Use Combining District to all properties zoned CS, CS-1, or LI from the north side of 6th Street to the center line of 5th Street. (City Action Item: DRID).

Action 3:

Allow mixed use development on the west side of Lamar Blvd. between 3rd and Enfield. Apply the Neighborhood Plan Combining District special use category "Neighborhood Mixed Use Building" and the Mixed Use Combining District to all lots on Lamar zoned CS, CS-1, or LI. The neighborhood plan discourages variances for this area, especially considering compatibility with nearby residences. Establish a height limit of 40' for properties on Lamar between the north side of 6 th Street and Parkway. (City Action Item: DRID).

Action 4:

Allow addition of residential (mixed-use development) on West Lynn from 10th Street to 13th Street on properties that already have both commercial zoning and a commercial use, by applying the Neighborhood Plan Combining District special use category "Neighborhood Mixed Use Building" and the Mixed Use Combining District. Preserve residential uses and SF-3 zoning on the west side of Eason Street, which shares lots with West Lynn. In order to preserve the existing residential housing stock in the neighborhood, no rezonings from residential to commercial are recommended for West Lynn. To develop commercial structures that are compatible with the residential character of the neighborhood, building height will be limited to 40' and three stones for commercially zoned properties on West Lynn from 10th Street to 13th Street. (City Action Item: DRID)

Goal 2 - Protect the Character of the Neighborhood

Obj 2.1 – Encourage commercial uses that support the neighborhood.

Action 5: Establish zoning overlay for LI, CS, and CS-1 zoning in

neighborhood as follows: (City Action Item: DRID / PECSD)

Limited Industrial (LI):

LI Conditional Uses
Automotive Rentals
Automotive Repair Services
Automotive Sales
Automotive Washing (of any type)
Construction Sales and Service
Convenience Storage
Equipment Repair Services

C1913

Equipment Sales
Laundry Services
Maintenance and Service Facilities
Service Station
LI Prohibited Uses
Basic Industry
Drop-off Recycling Collection Facilities
Exterminating Services
General Warehousing and Distribution
Kennels
Limited Warehousing and Distribution
Recycling Center
Resource Extraction
Vehicle Storage
Scrap and Salvage

Commercial Services (CS):

CS Conditional Uses
Automotive Rentals
Automotive Repair Services
Automotive Sales
Automotive Washing (of any type)
Commercial Blood Plasma Center
Construction Sales and Service
Convenience Storage
Equipment Repair Services
Equipment Sales
Guidance Services
Laundry Services
Maintenance and Service Facilities
Residential Treatment
Service Station

CS Prohibited Uses
Drop-off Recycling Collection Facilities
Exterminating Services
Kennels
Adult Oriented Businesses (varies)
Adult Lounge (CS-1 only)

§ 25-2-736 LAMAR SUBDISTRICT REGULATIONS.

- (A) This section applies in the Lamar subdistrict of the WO combining district.
- C104

- (B) The primary setback lines are located:
 - (1) 100 feet landward from the Town Lake shoreline; and
 - (2) 90 feet from the Johnson Creek centerline.
- (C) The secondary setback line is located 100 feet landward from the primary setback line that is parallel to the Town Lake shoreline.
- (D) For a structure located within 140 feet of the Johnson Creek centerline, the maximum height is the lower of 35 feet or the maximum height allowed in the base zoning district. For all other structures, the maximum height is the lower of 60 feet or the maximum height allowed in the base zoning district.
- (E) Surface parking is prohibited, except for a parking area for buses, van pooling, the handicapped, or public access to park land.
- (F) A garage access point or curb cut is prohibited if the pattern or alignment of the surrounding, existing sidewalks would be disrupted.

Source: Section 13-2-702(b); Ord. 990225-70; Ord. 000309-39; Ord. 031211-11; Ord. 20090611-074.

- (A) This section applies to the waterfront overlay (WO) district, except for a community events use.
- (B) A residential use that is permitted in an MF-6 or more restrictive base district is also permitted in an NO or less restrictive base district.
- (C) A pedestrian-oriented use is a use that serves the public by providing goods or services and includes:
 - (1) art gallery;
 - (2) art workshop;
 - (3) cocktail lounge;
 - (4) consumer convenience services;
 - (5) cultural services;
 - (6) day care services (limited, general, or commercial);
 - (7) food sales;
 - (8) general retail sales (convenience or general);
 - (9) park and recreation services;
 - (10) residential uses:
 - (11) restaurant (limited or general) without drive-in service; and
 - (12) other uses as determined by the Land Use Commission.
 - (D) Pedestrian oriented uses in an MF-1 or less restrictive base district:
 - (1) are permitted on the ground floor of a structure; and
 - (2) may be permitted by the Land Use Commission above the ground floor of a structure.
- (E) A determination by the Land Use Commission under Subsection (D)(1) may be appealed to the council. For the City Hall subdistrict, a determination by the Land Use Commission under Subsection (C)(11) may be appealed to council.

Source: Section 13-2-228; Ord. 990225-70; Ord. 990715-115; Ord. 990902-57; Ord. 010607-8; Ord. 031211-11; Ord. 031211-41; Ord. 040617-Z-1.



EDUCATIONAL IMPACT STATEMENT AUSTIN INDEPENDENT SCHOOL DISTRICT CITY COUNCIL AGENDA;

CASE NUMBER: C14-2012-0008




Proposed Development:	200 unit (size and a		17. 10
Troposed Development.	complex at 300 Pres	slet Dt.	ooms unspecified) apartment
Elementary School Name: Mathews ES Address: 906 West Lynn St.	☐ Increase ☐ De	ectease* 🛛 I	No impact
Capacity: 397 Rating: Exemplary	Students	Current Population	Future (5 year)
Percent F/RL: 42% Mobility Rate: +28%	Number	274	319 (w/o development) 329 (w/ development)
	Percentage of permanent	69%	80% (w/o development)
	capacity		83% (w/ development)
Middle School Name: O. Henry MS	☐ Increase ☐ De	crease* 🛭 N	o impact
Address: 2610 W 10th St Capacity: 945	Students	Current Population	Future (5 Year)
Rating: Academically Acceptable Percent F/RL: 36%	Number	858	930 (w/o development) 934 (w/ development)
Mobility Rate: +20%	Percentage of permanent	91%	98%(w/o development)
	capacity		99% (w/ development)
High School Name: Austin HS	☐ Increase ☐ Dec	crease* 🛛 N	Vo impact
Address: 1715 W 1st Street Capacity: 2,205	Students	Current Population	Future (5 Year)
Rating: Academically Acceptable Percent F/RL: 33%	Number	1,962	2,133 (w/o development) 2,129 (w/ development)
Mobility Rate: +15%	Percentage of permanent	89%	97% (w/o development)
	capacity		97% (w/ development)
	*Demographic chara	cteristics of stu	dents will be reported
Impact on Student Population:	At the rate of 0.1 development is projegrade levels to the estimated that of the Elementary School, find High School. The ex	students per ected to add a current proje 20 students, our to O.Henry isting permane	unit, the 200 unit multi-family pproximately 20 students over all ected student population. It is ten will be assigned to Mathews Middle School, and six to Austin ent capacity at all three schools will nal student population.



EDUCATIONAL IMPACT STATEMENT AUSTIN INDEPENDENT SCHOOL DISTRICT CITY COUNCIL AGENDA:





Safety Impact:	There are not safety concerns identified at this time. Adequate sidewalks and bike paths are available in the area.
Date Prepared:	March 6, 2012
Date Prepared:	March 6, 2012