THIRST

Temporary Art Loan Project On Lady Bird Lake

1304 1/2 W. RIVERSIDE DRIVE, AUSTIN TX 78704

JULY 2, 2013

completed. 3. All signs must comply with the requirements of the Land Development Code. 4. The owner is responsible for all costs of relocation of, or damage to, utilities. 5. Additional electric easements may be required at a later date. 6. A Development Permit must be issued prior to an application for building permit for non-consolidated or Planning Commission approved site plans. 7. Water and wastewater service will be provided by the City of Austin [or identify the service provider if other than the 8. For construction within the right-of-way, a ROW excavation permit is required. Compatibility (if applicable) Highly reflective materials will not be used. Materials may not exceed 20% reflectivity. This requirement shall not apply to solar panels or to copper or painted metal roofs. 2. The noise level of mechanical equipment will not exceed 70 d.b.a. at the property line adjacent to residential uses. 3. All exterior lighting shall be hooded or shielded from the view of adjacent residential uses. 4. All exterior lighting shall be hooded or shielded from the view of adjacent residential property.

1. All improvements shall be made in accordance with the released site plan. Any additional improvements will require a

2. Approval of this site plan does not include Building Code approval; Fire Code approval; or building, demolition, or

relocation permits approval. A City demolition or relocation permit can only be issued once the historic review process is

site plan amendment and approval from the Planning and Development Review Department.

property used or zoned as SF-5 or more restrictive.

STANDARD SITE PLAN NOTES (if applicable)

- 5. Exterior lighting above the second floor is prohibited when adjacent to residential property. 6. All dumpsters and any permanently placed refuse receptacles will be located at a minimum of twenty (20) feet from a
- Fire Department not applicable

Ordinance Requirements

GENERAL CONSTRUCTION NOTES

- 1. All responsibility for the adequacy of these plans remains with the engineer who prepared them. In reviewing these plans, the City of Austin must rely on the adequacy of the work of the design engineer.
- 2. Contractor shall call the One Call Center (1-800-344-8377) for utility locations prior to any work in City easements or
- 3. Contractor shall notify the Transportation Department at 974-7161 at least 24 hours prior to the installation of any drainage facility within a drainage easement or street R.O.W. The method of placement and compaction of backfill in the City's R.O.W. must be approved prior to the start of backfill operations.
- 4. For slopes or trenches greater than five feet in depth, a note must be added stating: "All construction operations shall be accomplished in accordance with applicable regulations of the U.S. Occupational Safety and Health Administration." (OSHA standards may be purchased from the Government Printing Office; information and related reference materials may be purchased from OSHA, 611 East 6th Street, Austin Texas.)
- 5. All site work must also comply with Environmental requirements.
- 6. Upon completion of the proposed site improvements and prior to the following, the engineer shall certify in writing that the proposed drainage, filtration and detention facilities were constructed in conformance with the approved plans.: release of the Certificate of Occupancy by the Planning and Development Review Department (inside the City
- limits);

installation of an electric or water meter (in the five-mile ETJ), Developer Information

Owner: Parks & Recreation Department Address: Phone #: <u>512-974-6700</u>

Owner's representative responsible for plan alterations: contact: Laura Esparza

PARKS AND RECREATION DEPARTMENT

PARKS & RECREATION BOARD

Phone#: 512-974-6700

APPROVED BY:

Person or firm responsible for erosion/sedimentation control maintenance: Women & Their Work

Phone#: 512-477-1064 contact: Chris Cowden

Person or firm responsible for tree/natural area protection maintenance: Women & Their Work Phone#: 512-477-1064 contact: Chris Cowden

The City of Austin has reviewed this plan for compliance with City development regulations only. The applicant, property owner, and occupant of the premises are responsible for determining whether the plan complies with all other laws, regulations, and restrictions which may be applicable to the property and its use.

PARKS AND RECREATION DEPARTMENT

200 S. LAMAR BLVD. AUSTIN, TX 78704 LAURA ESPARZA

PHONE: (512)974.6700

EMAIL: Laura.Esparza@austintexas.gov

WOMEN & THEIR WORK 1710 LAVACA ST.

AUSTIN, TX 78701 CHRIS COWDEN, DIRECTOR

PHONE: (512)477.1064 EMAIL: cowden@womenandtheirwork.org

DESIGNER: THIRST TEAM

ARCHITECTURE: EMILY LITTLE, FAIA & NORMA YANCEY, ASSOC. AIA LANDSCAPE ARCHITECTURE: DANIEL WOODROFFE, RLA & CASSIE BERGSTROM, ASLA 1001 EAST 8TH STREET 912b CONGRESS AVE.

AUSTIN, TEXAS 78702

CONTACT: NORMA YANCEY, ASSOC. AIA

PHONE: (512) 477.1727 ext.204 (512) 477.9876

CONTACT: CASSIE BERGSTROM, ASLA PHONE: (512) 320.0668 EMAIL: CBERGSTROM@STUDIODWG.COM

AUSTIN, TEXAS 78701

EMAIL: NORMA@CLAYTONANDLITTLE.COM

BEILI LIU

2405 STEVENS COVE

AUSTIN, TX 78723 CONTACT: BEILI LIU

PHONE: (512) 629.2538 EMAIL: BEILILIU@GMAIL.COM

JERRY GARCIA, PE STRUCTURAL ENGINEER:

STRUCTURES, LLP 1018 WEST 11TH STREET AUSTIN, TX 78703

CONTACT: JERRY GARCIA PHONE: (512) 499.0919 EMAIL: JERRY@STRUCTURESTX.COM

PERMIT AND DATE

DRAWING INDEX

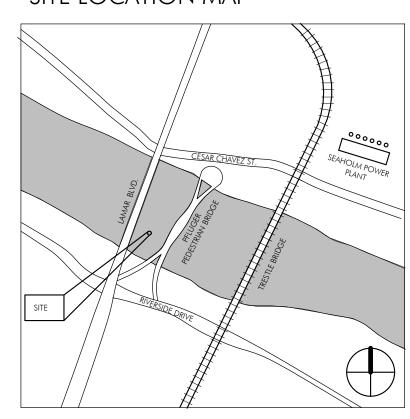
- COVER SHEET
- SITE PLAN
- CONSTRUCTION DETAILS

LEGAL DESCRIPTION

THE INSTALLATION SITE IS LOCATED APPROXIMATELY 31' EAST OF THE LAMAR BRIDGE AND 183' FROM SOUTH SHORELINE OF LADY BIRD LAKE. THE SITE IS A 60' X 60' SQUARE AND IS ALIGNED WITH BRIDGE ABUTMENT #4.

LADY BIRD LAKE WATERSHED WITHIN 100 YR FLOOD PLAIN TRAVIS COUNTY

SITE LOCATION MAP



REVISIONS/CORRECTIONS

	Number	Description	Revise (R) Add (A) Void (V) Sheet No.'s	Total # Sheets in Plan Set	Net Change Imp. Cover (sq.ft.)	Total Site Imp. Cover (sq. ft.)/%	City of Austin ApprovalDate	Date Image

THIRST

1710 Lavaca Street Austin, Texas 78701 512 477 1064

www.womenandtheirwork.org

FIELD INSPECTION REQUIRED

Prior to performing any bidding,

new construction, and/or repairs, general contractor shall visit the

site, inspect all existing

conditions, and report any

discrepancies to the architect.

Women&TheirWork

7.2.13 SITE PLAN REVIE

COVER SHEET

COPYRIGHT © 2013

Women&TheirWork

SHEET

1 of 3

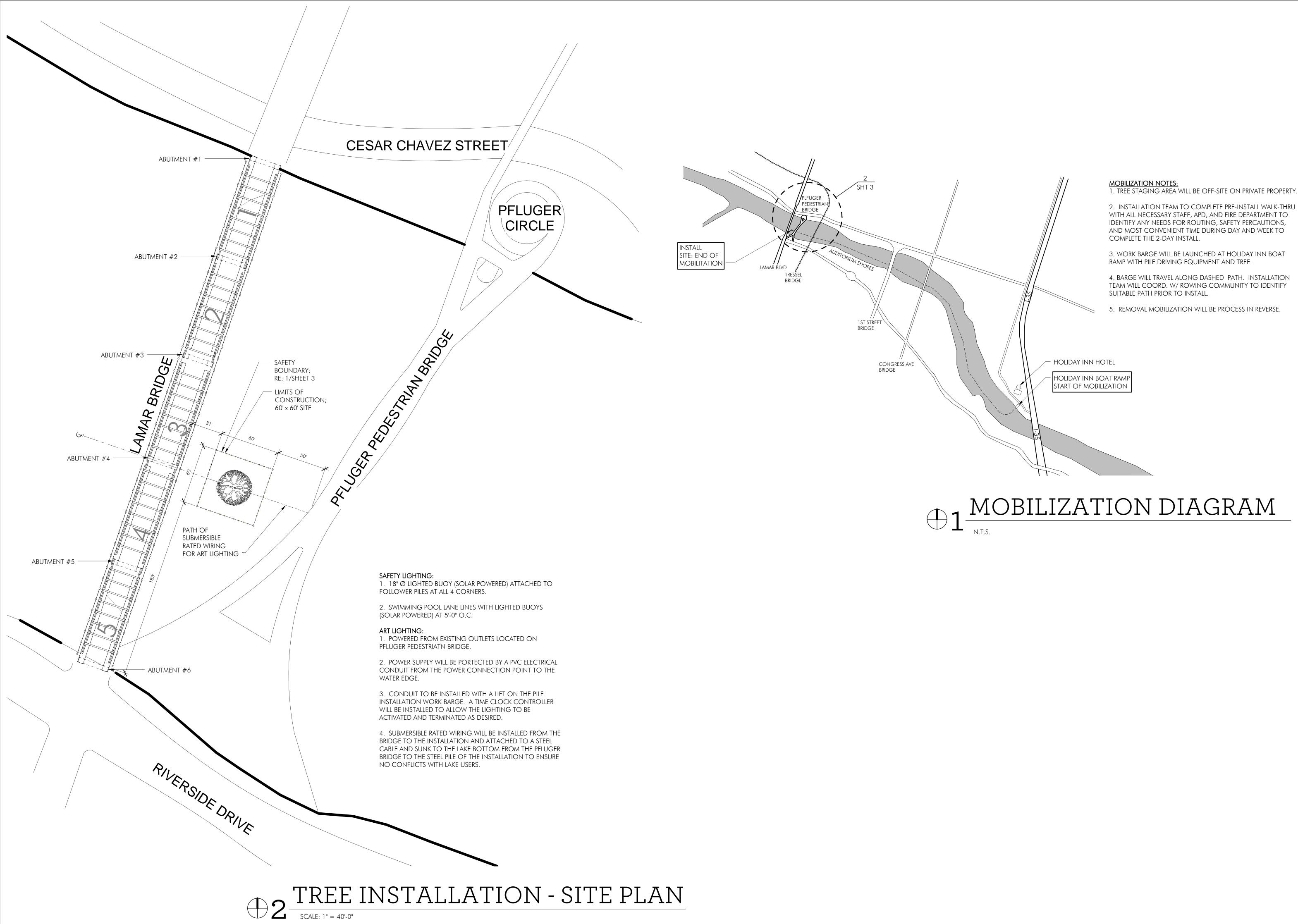
(DATE)

PLANNING DEVELOPMENT AND REVIEW DEPARTMENT

APPROVED BY:

FOR DIRECTOR, PLANNING DEVELOPMENT AND REVIEW DEPARTMENT (DATE)

APPROVED BY: SITE PLAN/DEVELOPMENT PERMIT NUMBER (DATE)



THIRST **Women&TheirWork**

1710 Lavaca Street Austin, Texas 78701 512 477 1064

www.womenandtheirwork.org



FIELD INSPECTION REQUIRED

Prior to performing any bidding, new construction, and/or repairs, general contractor shall visit the site, inspect all existing conditions, and report any discrepancies to the architect.

THIRDLAKE, AUSTIN TX

DATE	ISSUED FOR			
7.2.13	SITE PLAN REVIEW			

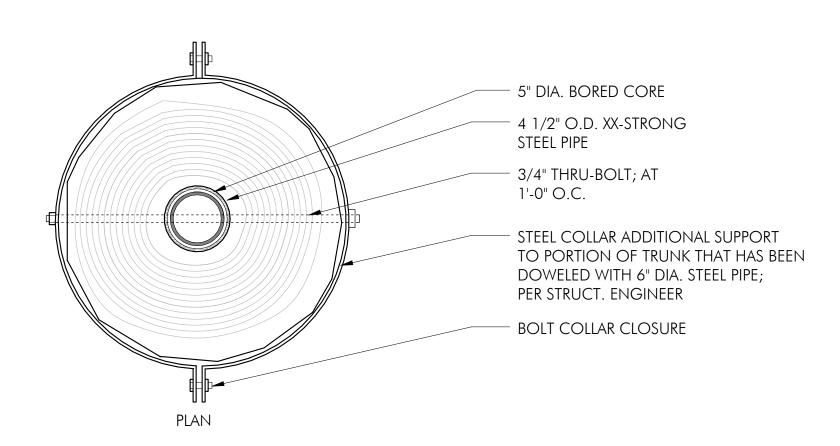
COPYRIGHT © 2013 Women&TheirWork

SITE PLAN

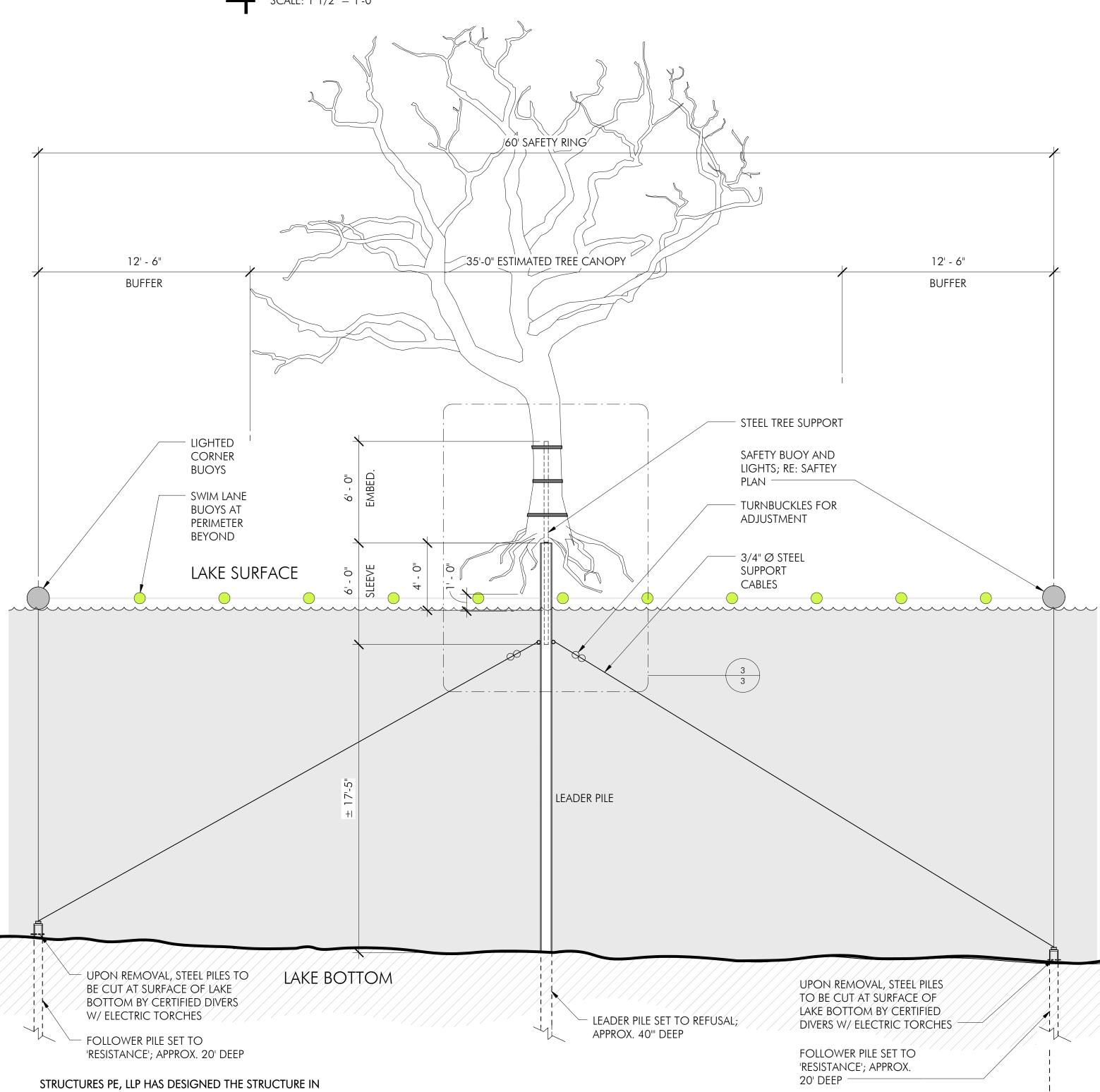
2

SHEET

2 of 3

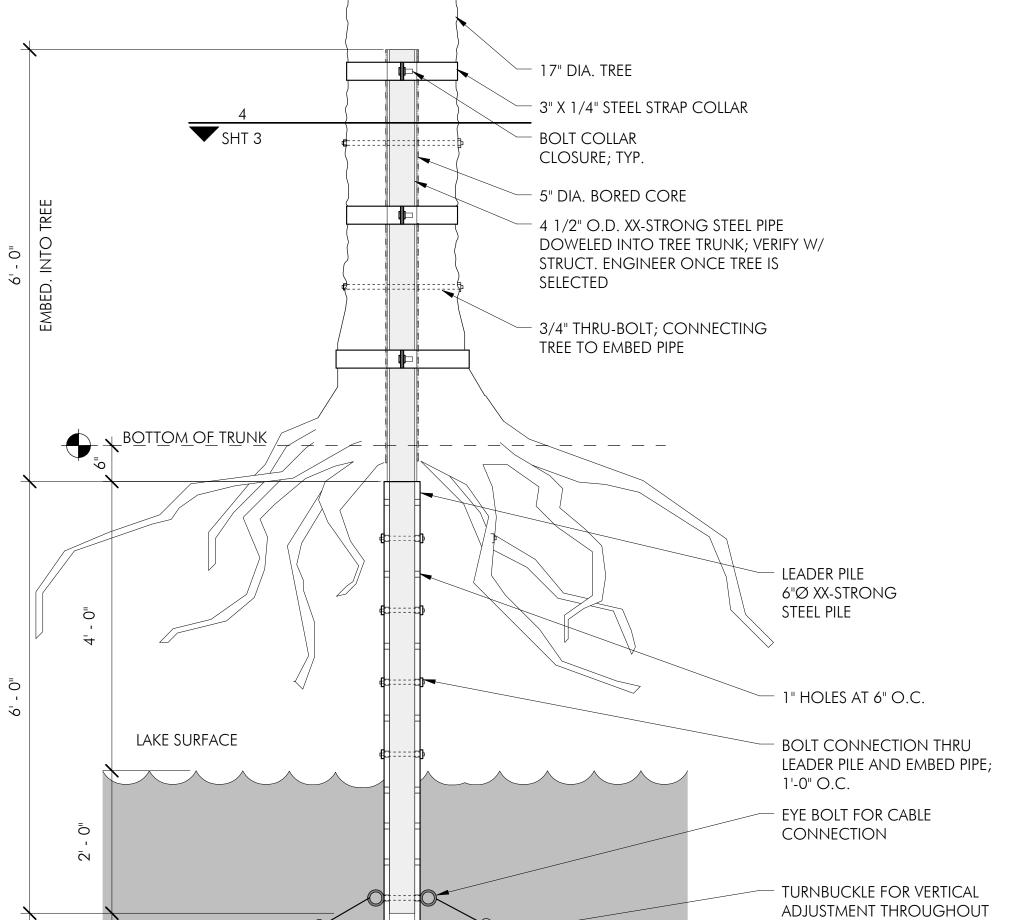


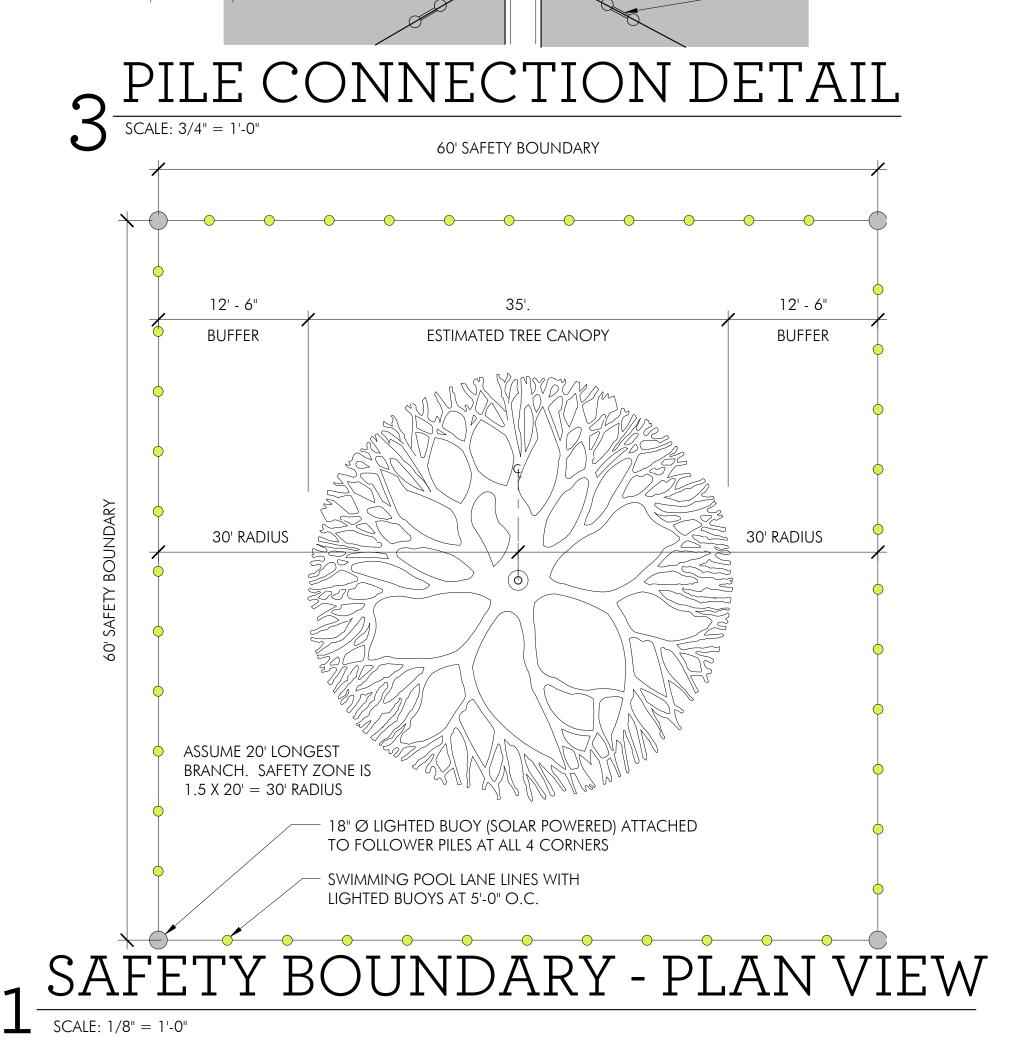
4 CORING AND STRAP DETAIL SCALE: 1 1/2" = 1'-0"



ACCORDANCE WITH ASCE 7-05 and ASCE 24-05. LATERAL LOADS DUE TO WIND AND FLOOD EVENTS HAVE BEEN ACCOUNTED FOR IN THE BRACING AND DESIGN OF THE TREE STRUCTURE

PILE INSTALLATION - SECTION VIEW SCALE: 1/4" = 1'-0"





THIRST Women&TheirWork

1710 Lavaca Street Austin, Texas 78701 512 477 1064

www.womenandtheirwork.org



FIELD INSPECTION REQUIRED

Prior to performing any bidding, new construction, and/or repairs, general contractor shall visit the site, inspect all existing conditions, and report any discrepancies to the architect.

ISSUED FOR SITE PLAN REVIEW

COPYRIGHT © 2013

Women&TheirWork

CONSTRUCTION DETAILS SHEET

3 of 3