

Your All Day, Any Day, Info Center

# Citizen Model Platform Project Update

February 12, 2014

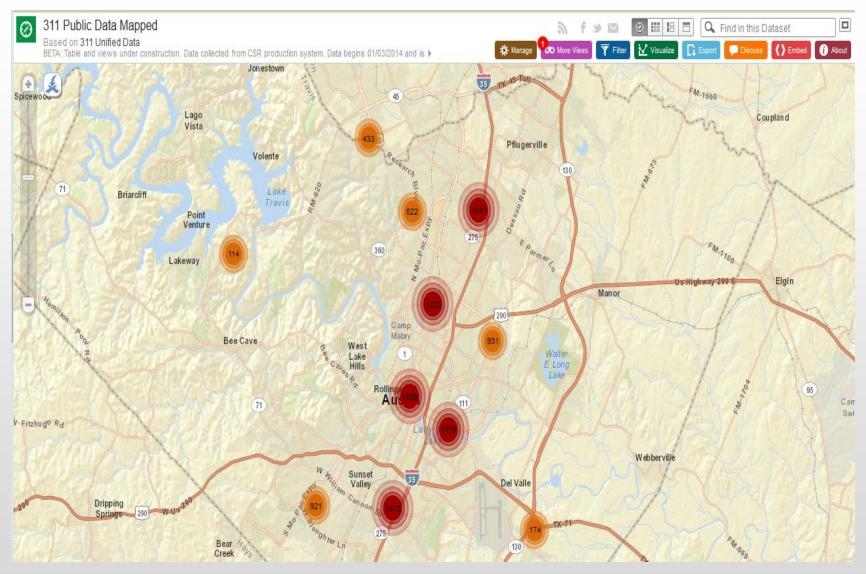


# **Project Updates**

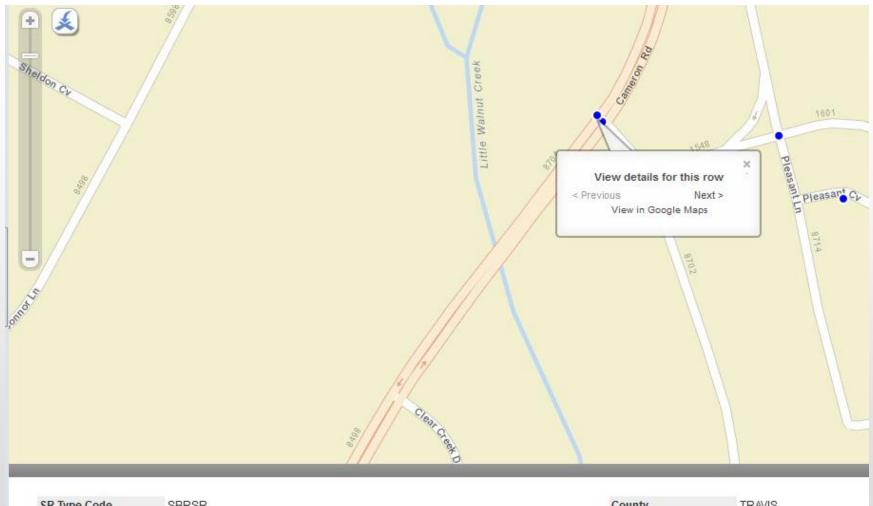
#### **Open Government Data Page**

- The data set for Austin 311 Service Requests is now in place
- Data is refreshed and updated nightly
- Two pre-set views for the data are available:
  - A roster view of data
  - A mapped view of data at a high level
    - The map is scalable to show individual request locations
    - The map can display service request details when the "dot" on the map for the request is clicked

### 3-1-1 Data Map View



### **3-1-1 Data Map View at street level**



SK Type Code	SBRSR	County	TRAVIS
SR Description	Road Sanding Request	State Plane X Coordinate	3133980.98742694
Method Received	Phone		
SR Status	Closed	State Plane Y Coordinate	10098857.1476383 <b>4</b>

# **Project Updates**

#### Smart Phone App & Open 3-1-1 API Data Portal

- Planning and setup
  - Service request types for Smart Phone App identified
  - Business processes for portal developed
- Implementation and testing
  - Soft Launch (beta) will be this spring
  - Go live is expected by summer

# **Project Updates**

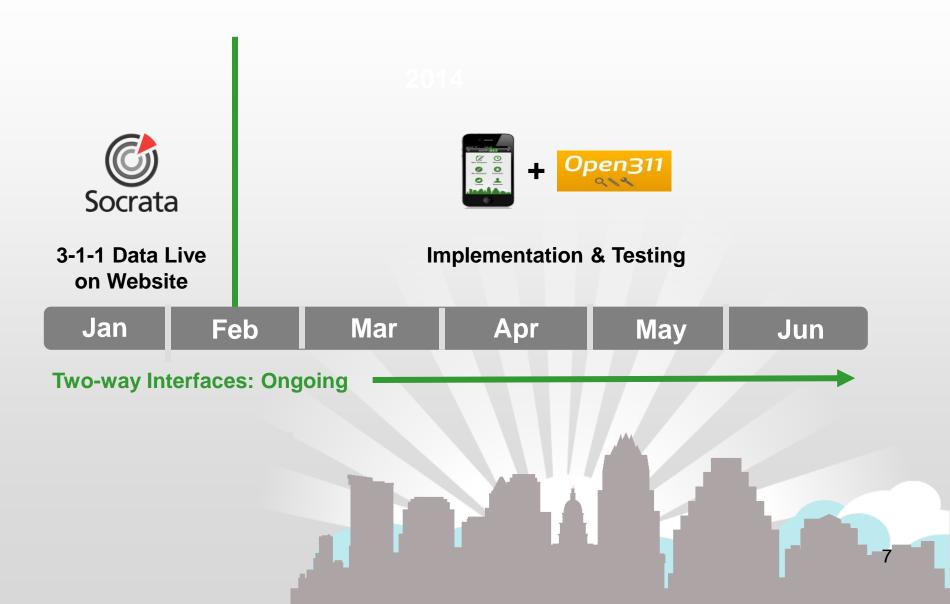
#### **Two-way automated database interfaces**

- Enterprise Service Bus (ESB) pilot planned for 2014
  - The pilot would involve setting up an interface between CSR and Maximo
  - The pilot timeline is under development, with an estimated start late this spring
  - Business processes and field mapping for Maximo CSR pilot is ready for use



### **Project Updates – Timeline Overview**

#### **Based on current estimates**



## **For More Information:**

- Cindi Perez, Austin 3-1-1 Process Manager
  - <u>Cindi.Perez@austintexas.gov</u>
- Brian Hooper, Austin 3-1-1 CR & IS Manager
  - Brian.Hooper@austintexas.gov
- Bill Starks, Austin 3-1-1 Project Manager
  - <u>Bill.Starks@austintexas.gov</u>