

ORDINANCE NO. 20140130-009

AN ORDINANCE AMENDING ORDINANCE NO. 20100930-038 TO CORRECT ERRORS IN THE LIST OF ZONING CHANGES FOR PROPERTIES IN THE CASTLE HILL LOCAL HISTORIC DISTRICT.

BE IT ORDAINED BY THE CITY COUNCIL OF THE CITY OF AUSTIN:

PART 1. Ordinance No. 20100930-038 adopted the Castle Hill Local Historic District. Exhibit B, attached to the ordinance, listed all properties within the district. Clerical errors in Exhibit B were discovered and corrected in Ordinance No. 20110922-044. Additional clerical errors have been discovered concerning property described as 608B Baylor Street and 608 Baylor Street and are corrected in Exhibit A attached to this ordinance. Property located at 910 Baylor Street has also been deleted from the list in Exhibit A.

PART 2. Ordinance No. 20100930-038 is amended to replace Exhibit B with the list attached to this ordinance as Exhibit A. This ordinance supersedes Ordinance No. 20110922-044.

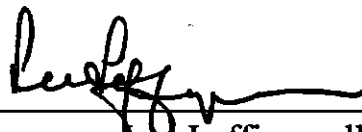
PART 3. In all other respects the terms and conditions of Ordinance No. 20100930-038 remain in effect.

PART 4. This ordinance takes effect on February 10, 2014.

PASSED AND APPROVED


_____, January 30, 2014

§
§
§




Lee Leffingwell
Mayor

APPROVED:



Karen M. Kennard
City Attorney

ATTEST:



Jannette S. Goodall
City Clerk

Exhibit A

<u>House Number</u>	<u>House Number</u> 2	<u>Street</u>	<u>Legal Description</u>	<u>Status</u>	<u>PID</u>	<u>Zoning</u>
608	B	Baylor Street	LOT 1 BLK A TUTTLE ADDN	NC	108010613- 108010610	SF-3-H-HD-NP
607	Rear	Baylor Street	LOT 8 BLK D OLT 2 DIV Z LEDBETTER & GREATHOUSE	NC	108010903	MF-4-HD-NP
607		Baylor Street	LOT 8 BLK D OLT 2 DIV Z LEDBETTER & GREATHOUSE	C	108010903	MF-4-HD-NP
608		Baylor Street	LOT 4 3 BLK A TUTTLE ADDN	C	108010613	SF-3-H-HD-NP
609		Baylor Street	LOT 7 BLK D OLT 2 DIV Z LEDBETTER & GREATHOUSE	C	108010904	MF-4-HD-NP
610		Baylor Street	N 100 FT LOT 10-13 BLK B OLT 2 DIV Z RAYMOND SUBD	C	108010612	MF-4-HD-NP
611		Baylor Street	LOT 6 BLK D OLT 2 DIV Z LEDBETTER & GREATHOUSE	NC	108010905	MF-4-HD-NP
613	B	Baylor Street	LOT 5 BLK D OLT 2 DIV Z LEDBETTER & GREATHOUSE	C	108010906	MF-4-HD-NP
613		Baylor Street	LOT 5 BLK D OLT 2 DIV Z LEDBETTER & GREATHOUSE	C	108010906	MF-4-HD-NP
700		Baylor Street	S85.5 FT OF LOT 24&25 BLK A OLT 2 DIV Z RAYMOND SUBD	C	109010418	MF-4-HD-NP
701		Baylor Street	W 138 FT OF LOT 11 BLK C OLT 2 DIV Z RAYMOND SUBD	C	109010801	MF-4-HD-NP
702		Baylor Street	CEN 68 FT OF LOT 24&25 CEN 50& N41.5 OF W15 OF LOT 23 BLK A OLT 2 DIV Z RAYMOND SUBD	C	109010417	MF-4-HD-NP
703		Baylor Street	LOT 10 BLK C OLT 2 DIV Z RAYMOND SUBD	C	109010802	MF-4-HD-NP
704		Baylor Street	N41.5 FT OF LOT 24&25 *N41.5 OF E35 OF LOT 23 BLK A OLT 2 DIV Z RAYMOND SUBD	C	109010416	SF-3-HD-NP
705		Baylor Street	LOT 9 BLK C OLT 2 DIV Z RAYMOND SUBD	C	109010803	SF-3-HD-NP

<u>House Number</u>	<u>House Number 2</u>	<u>Street</u>	<u>Legal Description</u>	<u>Status</u>	<u>PID</u>	<u>Zoning</u>
707		Baylor Street	LOT 8 BLK C OLT 2 DIV Z RAYMOND SUBD	C	109010804	SF-3-HD-NP
709	B	Baylor Street	LOT 7 BLK C OLT 2 DIV Z RAYMOND SUBD	NC	109010805	SF-3-HD-NP
709		Baylor Street	LOT 7 BLK C OLT 2 DIV Z RAYMOND SUBD	NC	109010805	SF-3-HD-NP
804	B	Baylor Street	S65.25 FT AV OF LOT 10-12 BLK A OLT 2 DIV Z RAYMOND SUBD	NR	109010415	SF-3-H-HD-NP
804		Baylor Street	S65.25 FT AV OF LOT 10-12 BLK A OLT 2 DIV Z RAYMOND SUBD	NR	109010415	SF-3-H-HD-NP
806		Baylor Street	CEN65 FT OF LOT 10-12 * & S65 OF W10 OF LOT 10 BLK A OLT 2 DIV Z RAYMOND SUBD	C	109010414	MF-4-HD-NP
807	Rear	Baylor Street	S 58 FT OF LOT 1&2 BLK C OLT 2 DIV Z RAYMOND SUBD	C	109010806	SF-3-HD-NP
807		Baylor Street	S 58 FT OF LOT 1&2 BLK C OLT 2 DIV Z RAYMOND SUBD	C	109010806	SF-3-HD-NP
808	B	Baylor Street	N55 FT OF LOT 10-12 BLK A OLT 2 DIV Z RAYMOND SUBD	C	109010413	MF-4-HD-NP
808		Baylor Street	N55 FT OF LOT 10-12 BLK A OLT 2 DIV Z RAYMOND SUBD	C	109010413	MF-4-HD-NP
809		Baylor Street	N 70 FT OF LOT 1&2 BLK C OLT 2 DIV Z RAYMOND SUBD	C	109010807	SF-3-HD-NP
840		Baylor Street	LOT 12 * & E 35 FT OF LOT 11 BLK 7 OLT 5 DIV Z SILLIMAN SUBD	NC	109010513	SF-3-HD-NP
701	Rear	Baylor Street (landscape - Wall)	W 138 FT OF LOT 11 BLK C OLT 2 DIV Z RAYMOND SUBD	NC	109010801	MF-4-HD-NP
806		Blanco Street	LOT A PECAN SQUARE	NC	108010405	CS-MU-CO-HD- NP
807		Blanco Street	S 50 FT OF LOT 1-4 & 50X53.83 FT OF LOT 3-4 BLK B OLT 2 DIV Z RAYMOND SUBD	C	108010601	CS-MU-CO-HD- NP

<u>House Number</u>	<u>House Number 2</u>	<u>Street</u>	<u>Legal Description</u>	<u>Status</u>	<u>PID</u>	<u>Zoning</u>
608	Rear	Blanco Street	S62.5 FT OF E 126 FT OF LOT 5 OLT 3 DIV Z BROOKS & SHELLEY	C	108010510	MF-4-HD-NP
608		Blanco Street	S62.5 FT OF E 126 FT OF LOT 5 OLT 3 DIV Z BROOKS & SHELLEY	C	108010510	MF-4-HD-NP
609		Blanco Street	S 50' LOT 1-4 & 50 X 53.8' OF LOT 3&4 BLK B OLT 2	NC	108010602	MF-4-HD-NP
611		Blanco Street	N50 FT OF S100 FT OF LOT 1-3 BLK B *LESS E 3.83 FT OLT 2 DIV Z RAYMOND SUBD	C	108010603	SF-3-HD-NP
612		Blanco Street	70 X 126 Ft Lot 2 OLT 3 Div Z	NC	108010509	SF-3-HD-NP
613		Blanco Street	LOT 3 PROCRUSTUS SUBD NO 1	C	108010604	SF-4A-HD-NP
614		Blanco Street	160 x 225 Ft of Lot 1-2 Olt 3 Div Z	C	108010504	MF-4-HD-NP
617		Blanco Street	N 50 FT LOT 1-2 & N50 FT OF W 15 FT LOT 3 BLK B OLT 2 DIV Z RAYMOND SUBD	NC	108010605	MF-4-HD-NP
618		Blanco Street	75 X 225 FT OF LOT 2 OLT 3 DIV Z	NC	108010508	MF-4-HD-NP
620		Blanco Street	LOT 1 HAGER OLEN E SUBD	NC	108010507	MF-4-HD-NP
701		Blanco Street	S40 FT OF LOT 13&14 BLK A OLT 2 DIV Z RAYMOND SUBD	NC	109010401	SF-3-HD-NP
705		Blanco Street	CEN 80 FT OF LOT 13&14 * & CEN50 OF W100F LOT 15 BLK A OLT 2 DIV Z RAYMOND SUBD	NC	109010402	MF-4-HD-NP
707		Blanco Street	N55 FT OF LOT 13-15 BLK A OLT 2 DIV Z RAYMOND SUBD	C	109010403	MF-4-HD-NP
800		Blanco Street	LOT 1 OLT 3 DIV Z JOHN MADDOX	C	109010108	MF-4-HD-NP
802		Blanco Street	LOT 2 OLT 3 DIV Z JOHN MADDOX	C	109010107	SF-3-HD-NP

<u>House Number</u>	<u>House Number</u> 2	<u>Street</u>	<u>Legal Description</u>	<u>Status</u>	<u>PID</u>	<u>Zoning</u>
804		Blanco Street	LOT 3 OLT 3 DIV Z JOHN MADDOX	NC	109010106	MF-4-HD-NP
806		Blanco Street	LOT 4 OLT 3 DIV Z JOHN MADDOX	C	109010105	SF-3-HD-NP
807		Blanco Street	S86.25 FT OF LOT 1&2 BLK A OLT 2 DIV Z RAYMOND SUBD	NC	109010404	MF-4-HD-NP
808		Blanco Street	LOT 5 OLT 3 DIV Z JOHN MADDOX	C	109010104	MF-4-HD-NP
810		Blanco Street	LOT 6 OLT 3 DIV Z JOHN MADDOX	NC	109010103	SF-3-HD-NP
810		Blanco Street	LOT 6 OLT 3 DIV Z MADDOX JOHN	NC	109010103	SF-3-HD-NP
811	B	Blanco Street	N86.25 FT OF LOT 1&2 BLK A OLT 2 DIV Z RAYMOND SUBD	NC	109010405	MF-4-HD-NP
811		Blanco Street	N86.25 FT OF LOT 1&2 BLK A OLT 2 DIV Z RAYMOND SUBD	C	109010405	MF-4-HD-NP
900		Blanco Street	60% of 50 X 190 OLT 4 DIV Z	C	109010201	MF-4-HD-NP
901		Blanco Street	S50.3 FT OF LOT 13&14 BLK 7 OLT 5 DIV Z SILLIMAN SUBD	C	109010501	MF-4-HD-NP/SF-3- HD-NP
902		Blanco Street	98X100FT OLT 4 DIVISION Z	C	109010212	SF-3-H-HD-NP
903		Blanco Street	CEN 50' LOT 13 & 14 BLK 7 OLT 5 DIV Z RAYMOND SUBD	NC	109010502	MF-4-HD-NP
905		Blanco Street	N 50FT OF LOT 13&14 BLK 7 OLT 5 DIV Z SILLIMAN SUBD	C	109010503	MF-4-HD-NP
907		Blanco Street	SO 50 FT OF LOT 1&2 BLK 7 OLT 5 DIV Z SILLIMAN SUBD	NC	109010504	MF-4-HD-NP
908	1/2	Blanco Street	100 X 90 Ft OLT 4 DIVISION Z	C	109010211	MF-4-H-HD-NP

<u>House Number</u>	<u>House Number 2</u>	<u>Street</u>	<u>Legal Description</u>	<u>Status</u>	<u>PID</u>	<u>Zoning</u>
908		Blanco Street	100 X 90 Ft OLT 4 DIVISION Z	C	109010211	MF-4-H-HD-NP
910	1/2	Blanco Street	ACR .44 OLT 4 DIVISION Z	C	109010206	SF-3-H-HD-NP
910		Blanco Street	ACR .44 OLT 4 DIVISION Z	C	109010206	SF-3-H-HD-NP
911		Blanco Street	LOT A BLANCO HEIGHTS	NC	109010521	MF-4-HD-NP
912		Blanco Street	49.66 X 95.76 Ft AV OLT 4 DIVISION Z	C	109010210	MF-4-HD-NP
914		Blanco Street	49.68 X 93.64 Ft AV OLT 4 DIVISION Z	C	109010209	SF-3-HD-NP
1003		Blanco Street		NC	109010602	MF-4-HD-NP
1005		Blanco Street	N 47 FT OF LOT 12 BLK 6 OLT 5 DIV Z SILLIMAN SUBD	C	109010603	MF-4-HD-NP
1007		Blanco Street	S 50 FT OF LOT 1-3 BLK 6 OLT 5 DIV Z SILLIMAN SUBD	NC	109010604	MF-4-HD-NP
1009		Blanco Street	S CEN 50 FT OF LOT 1-3 BLK 6 OLT 5 DIV Z SILLIMAN SUBD	C	109010605	SF-3-HD-NP
1011	Rear	Blanco Street	N CEN 50 FT OF LOT 1&2 & N CEN 50FT OF W10 FT OF LOT 3 BLK 6 OLT 5 DIV Z SILLIMAN SUBD	C	109010606	SF-3-HD-NP
1011		Blanco Street	N CEN 50 FT OF LOT 1&2 & N CEN 50FT OF W10 FT OF LOT 3 BLK 6 OLT 5 DIV Z SILLIMAN SUBD	C	109010606	SF-3-HD-NP
1013	Rear	Blanco Street	N 50 FT OF LOT 1&2 * & N 50 OF W 10 OF LOT 3 BLK 6 OLT 5 DIV Z SILLIMAN SUBD	NC	109010607	SF-3-HD-NP
1013		Blanco Street	N 50 FT OF LOT 1&2 * & N 50 OF W 10 OF LOT 3 BLK 6 OLT 5 DIV Z SILLIMAN SUBD	C	109010607	SF-3-HD-NP
1100		Blanco Street	55 X 244 Ft AV OLT 4 DIVISION Z	NC	109010315	MF-3-HD-NP

<u>House Number</u>	<u>House Number</u> 2	<u>Street</u>	<u>Legal Description</u>	<u>Status</u>	<u>PID</u>	<u>Zoning</u>
1101		Blanco Street	LOT 9 PLUS 13 SF OF LOT 10 BLK 5 SILLIMAN SUBD	C	109010719	MF-4-HD-NP
1102		Blanco Street	57.5 X 236 Ft AV OLT 4 DIVISION Z	C	109010314	SF-3-H-HD-NP
1104		Blanco Street	55.93 X 231.37 Ft AV OLT 4 DIVISION Z	NC	109010313	SF-3-HD-NP
1108		Blanco Street	61 X 222 Ft AV OLT 4 DIVISION Z	NR	109010312	SF-3-HD-NP
1110		Blanco Street	104 x 155 Ft AV OLT 4 DIVISION Z	C	109010311	SF-3-H-HD-NP
605		Blanco Street (1128 West 6th Street)	S 116.47 FT AV LOT 14-15 BLK B OLT 2 DIV Z RAYMOND SUBD	C	108010626	CS-MU-CO-HD-NP
808		Blanco Street Garage	LOT 5 OLT 3 DIV Z JOHN MADDOX	C	109010104	MF-4-HD-NP
902	1/2	Blanco Street Garage Apt	98 x 100 Ft OLT 4 DIVISION Z	NC	109010212	SF-3-H-HD-NP
612	1/2	Blanco Street Garage Apt.	70 X 126 Ft Lot 2 OLT 3 DIVISION Z	NC	108010509	SF-3-HD-NP
1108	1/2	Blanco Street Rear Apt	61 X 222 Ft AV OLT 4 DIVISION Z	NC	109010312	SF-3-HD-NP
1100		Castle Court	LOT 4 *& S17.3 FT OF LOT 3 OLT 5 DIV Z CASTLE COURT	C	109010706	MF-4-HD-NP
1101		Castle Court	LOT 5&6 OLT 5 DIV Z CASTLE COURT	NC	109010708	MF-4-HD-NP
0		W. 12th & Blanco Streets	Moonlight Tower	C	N/A	P-HD-NP
1105		West 10th Street	LOT 10 *& W 15FT OF LOT 11 BLK 7 OLT 5 DIV Z SILLIMAN SUBD	C	109010512	SF-3-HD-NP
1106	A	West 10th Street	LOT 19&20 BLK 6 OLT 5 DIV Z SILLIMAN SUBD	C	109010616	SF-3-H-HD-NP

<u>House Number</u>	<u>House Number</u> 2	<u>Street</u>	<u>Legal Description</u>	<u>Status</u>	<u>PID</u>	<u>Zoning</u>
1106	B	West 10th Street	LOT 19&20 BLK 6 OLT 5 DIV Z SILLIMAN SUBD	NC	109010616	SF-3-H-HD-NP
1106		West 10th Street	LOT 19&20 BLK 6 OLT 5 DIV Z SILLIMAN SUBD	C	109010616	SF-3-H-HD-NP
1107	B	West 10th Street	LOT 9 BLK 7 OLT 5 DIV Z SILLIMAN SUBD	NC	109010511	SF-3-HD-NP
1107		West 10th Street	LOT 9 BLK 7 OLT 5 DIV Z SILLIMAN SUBD	NC	109010511	SF-3-HD-NP
1108	Rear	West 10th Street	LOT 18 * & E 25FT OF LOT 17 BLK 6 OLT 5 DIV Z SILLIMAN SUBD	NC	109010616	MF-4-HD-NP
1108		West 10th Street	LOT 18 * & E 25FT OF LOT 17 BLK 6 OLT 5 DIV Z SILLIMAN SUBD	C	109010616	MF-4-HD-NP
1109		West 10th Street	LOT 8 BLK 7 OLT 5 DIV Z SILLIMAN SUBD	C	109010510	SF-3-H-HD-NP
1111		West 10th Street	All Units OLD CASTLE HILL CONDOMINIUMS AMENDED PLUS 3.5714 % INT IN COM AREA	NC	109010509	MF-4-HD-NP
1112	Rear	West 10th Street	LOT 16 * & W 25 FT OF LOT 17 BLK 6 OLT 5 DIV Z SILLIMAN SUBD	NC	109010618	SF-3-HD-NP
1112		West 10th Street	LOT 16 * & W 25 FT OF LOT 17 BLK 6 OLT 5 DIV Z SILLIMAN SUBD	C	109010618	SF-3-HD-NP
1114		West 10th Street	LOT 15 BLK 6 OLT 5 DIV Z SILLIMAN SUBD	C	109010619	MF-4-HD-NP
1115		West 10th Street	E25 FT OF LOT 4 * & W35 FT OF LOT 5 BLK 7 OLT 5 DIV Z SILLIMAN SUBD	NC	109010507	MF-4-HD-NP
1116	Rear	West 10th Street	LOT 14 BLK 6 OLT 5 DIV Z SILLIMAN SUBD	C	109010620	MF-4-HD-NP
1116		West 10th Street	LOT 14 BLK 6 OLT 5 DIV Z SILLIMAN SUBD	NC	109010620	MF-4-HD-NP
1118	Rear	West 10th Street	LOT 13 BLK 6 OLT 5 DIV Z SILLIMAN SUBD	C	109010621	MF-4-HD-NP

<u>House Number</u>	<u>House Number</u> 2	<u>Street</u>	<u>Legal Description</u>	<u>Status</u>	<u>PID</u>	<u>Zoning</u>
1118		West 10th Street	LOT 13 BLK 6 OLT 5 DIV Z SILLIMAN SUBD	C	109010621	MF-4-HD-NP
1120		West 10th Street	S 60 FT OF LOT 12 BLK 6 OLT 5 DIV Z SILLIMAN SUBD	C	109010601	MF-4-HD-NP
1200		West 10th Street (1000 Blanco Street)	165 X 160.5 Ft AV OLT 4 Div Z	C	109010316	P-H-HD-NP
1108		West 11th Street	SE 70X100 FT OF LOT 7 BLK 5 OLT 5 DIV Z SILLIMAN SUBD	C	109010715	MF-4-HD-NP
1111	Rear	West 11th Street	LOT 2 NICE TURRET NO MOAT SUBD	C	109010611	LO-MU-H-CO-HD- NP
1111		West 11th Street	LOT 2 NICE TURRET NO MOAT SUBD	C	109010611	LO-MU-H-CO-HD- NP
1112		West 11th Street	LOT A BLK 5 *RESUB OF LOT 13 & PORT OF LOT 7&12 OLT 5 DIV Z SILLIMAN SUBD	NC	109010725	MF-4-HD-NP
1114		West 11th Street	LOT 10 *LESS 13SQ FT * & LOT 11 * & E 38FT OF LOT 12 BLK 5 OLT 5 DIV Z SILLIMAN SUBD	C	109010726	SF-3-H-HD-NP
1115		West 11th Street	LOT 1 NICE TURRET NO MOAT SUBD		109010622	MF-4-HD-NP
1111		West 12th Street	All Units	NC	Multiple	MF-4-HD-NP
1206	1/2	West 12th Street	150 X 170 Ft OLT 7 DIV Z	C	110011302	MF-3-HD-NP
1206		West 12th Street	150 X 170 Ft OLT 7 DIV Z	C	110011302	MF-3-HD-NP
1208	Rear	West 12th Street	55 X 150 ' OLT 7 DIV Z	NC	110011303	MF-3-HD-NP
1208		West 12th Street	55 X 150 ' OLT 7 Div Z	C	110011303	MF-3-HD-NP
1203		West 12th Street (810 Rear Blanco Street)	LOT 6 OLT 3 DIV Z JOHN MADDOX	NC	109010103	SF-3-HD-NP

<u>House Number</u>	<u>House Number</u> 2	<u>Street</u>	<u>Legal Description</u>	<u>Status</u>	<u>PID</u>	<u>Zoning</u>
1105		West 12th Street/1105 Castle Court	LOT 7 *LESS N 5FT OLT 5 DIV Z CASTLE COURT	C	109010708	GO-HD-NP
1126		West 6th Street	LOT 16 BLK B OLT 2 DIV Z RAYMOND SUBD	C	108010625	CS-MU-CO-HD- NP
1128		West 6th Street	S 116.47 FT AV LOT 14-15 BLK B OLT 2 DIV Z RAYMOND SUBD	C	108010826	CS-1-MU-CO-HD- NP
1200	B	West 6th Street	LOT A PECAN SQUARE	NC	108010405	CS-MU-CO-HD- NP
1200		West 6th Street	LOT A PECAN SQUARE	C	108010405	CS-MU-CO-HD- NP
1202		West 6th Street	LOT A PECAN SQUARE	C	108010405	CS-MU-CO-HD- NP
1204		West 6th Street	LOT A PECAN SQUARE	C	108010405	CS-MU-CO-HD- NP
1104		West 7th Street	S89.525 FT OF LOT 23 BLK A OLT 2 DIV Z RAYMOND SUBD	C	109010419	MF-4-HD-NP
1106		West 7th Street	LOT 22 BLK A OLT 2 DIV Z RAYMOND SUBD	C	109010420	SF-3-HD-NP
1107		West 7th Street	N125 FT OF LOT 9 BLK B OLT 2 DIV Z RAYMOND SUBD	C	108010611	MF-4-HD-NP
1107		West 7th Street	N125 FT OF LOT 9 BLK B OLT 2 DIV Z RAYMOND SUBD	C	108010611	MF-4-HD-NP
1108		West 7th Street	LOT 21 BLK A OLT 2 DIV Z RAYMOND SUBD	C	109010421	MF-4-HD-NP
1110	B	West 7th Street	LOT 20 BLK A OLT 2 DIV Z RAYMOND SUBD	NC	109010422	SF-3-HD-NP
1110		West 7th Street	LOT 20 BLK A OLT 2 DIV Z RAYMOND SUBD	C	109010422	SF-3-HD-NP
1111	Rear	West 7th Street	LOT 2 BLK A TUTTLE ADDN	C	108010653	SF-5-HD-NP

<u>House Number</u>	<u>House Number 2</u>	<u>Street</u>	<u>Legal Description</u>	<u>Status</u>	<u>PID</u>	<u>Zoning</u>
1111		West 7th Street	LOT 2 BLK A TUTTLE ADDN	C	108010653	SF-3-HD-NP
1112	A	West 7th Street	LOT 19 BLK A OLT 2 DIV Z RAYMOND SUBD	C	109010423	SF-3-HD-NP
1112	B	West 7th Street	LOT 19 BLK A OLT 2 DIV Z RAYMOND SUBD	C	109010423	SF-3-HD-NP
1112	C	West 7th Street	LOT 19 BLK A OLT 2 DIV Z RAYMOND SUBD	C	109010423	SF-3-HD-NP
1112		West 7th Street	LOT 19 BLK A OLT 2 DIV Z RAYMOND SUBD	C	109010423	SF-3-HD-NP
1114		West 7th Street	LOT 17&18 BLK A OLT 2 DIV Z RAYMOND SUBD	NC	109010424	MF-4-HD-NP
1115		West 7th Street	All Units GARDENS AT WEST SEVENTH CONDOMINIUMS AMENDED THE PLUS 7.16% INTEREST IN COMMON AREA	NC	108010652	MF-4-HD-NP
1117		West 7th Street	LOT 1 PROCRUSTUS SUBD NO 1	NC	108010651	MF-4-HD-NP
1118		West 7th Street	LOT 16 BLK A OLT 2 DIV Z RAYMOND SUBD	C	109010425	MF-4-HD-NP
1120		West 7th Street	S120 OF E40 & S70 OF W10 LOT 15 BLK A OLT 2 DIV Z RAYMOND SUBD	C	109010426	MF-4-HD-NP
1121		West 7th Street	LOT 2 PROCRUSTUS SUBD NO 1	NC	108010650	SF-4A-HD-NP
1102	Rear	West 9th Street	LOT 22-24 BLK 7 OLT 5 DIV Z SILLIMAN SUBD	C	109010515	MF-4-HD-NP
1102		West 9th Street	LOT 22-24 BLK 7 OLT 5 DIV Z SILLIMAN SUBD	C	109010515	MF-4-HD-NP
1105		West 9th Street	LOT 9 BLK A OLT 2 DIV Z RAYMOND SUBD	C	109010412	MF-4-HD-NP
1106		West 9th Street	E 46 FT OF LOT 21 BLK 7 OLT 5 DIV Z SILLIMAN SUBD	NC	109010516	MF-4-HD-NP

<u>House Number</u>	<u>House Number</u> 2	<u>Street</u>	<u>Legal Description</u>	<u>Status</u>	<u>PID</u>	<u>Zoning</u>
1107		West 9th Street	LOT 8 BLK A OLT 2 DIV Z RAYMOND SUBD	C	109010411	SF-3-HD-NP
1108	Rear	West 9th Street	LOT 19&20 * & W 4 FT OF LOT 21 BLK 7 OLT 5 DIV Z SILLIMAN SUBD	NC	109010517	MF-4-H-HD-NP
1108		West 9th Street	LOT 19&20 * & W 4 FT OF LOT 21 BLK 7 OLT 5 DIV Z SILLIMAN SUBD	C	109010517	MF-4-H-HD-NP
1109	B	West 9th Street	LOT 6 BLK A OLT 2 DIV Z RAYMOND SUBD	NC	109010410	SF-3-H-HD-NP
1109		West 9th Street	LOT 6 BLK A OLT 2 DIV Z RAYMOND SUBD	C	109010410	SF-3-H-HD-NP
1111		West 9th Street	LOT 6 BLK A OLT 2 DIV Z RAYMOND SUBD	C	109010409	SF-3-HD-NP
1112		West 9th Street	LOT 17&18 BLK 7 OLT 5 DIV Z SILLIMAN SUBD	C	109010518	SF-3-HD-NP
1114	Rear	West 9th Street	LOT 15&16 BLK 7 OLT 5 DIV Z SILLIMAN SUBD	NC	109010519	SF-3-H-HD-NP
1114		West 9th Street	LOT 15&16 BLK 7 OLT 5 DIV Z SILLIMAN SUBD	C	109010519	SF-3-H-HD-NP
1115		West 9th Street	LOT 5 * & E 4 FT OF LOT 4 BLK A OLT 2 DIV Z RAYMOND SUBD	NC	109010408	MF-4-HD-NP
1117	B	West 9th Street	W 46 FT OF LOT 4 * & E 3 FT OF LOT 3 BLK A OLT 2 DIV Z RAYMOND SUBD	C	109010407	SF-3-HD-NP
1117		West 9th Street	W 46 FT OF LOT 4 * & E 3 FT OF LOT 3 BLK A OLT 2 DIV Z RAYMOND SUBD	C	109010407	SF-3-HD-NP
1119	B	West 9th Street	W 47 FT OF LOT 3 BLK A DIV Z RAYMOND SUBD	C	109010406	MF-4-HD-NP
1119		West 9th Street	W 47 FT OF LOT 3 BLK A DIV Z RAYMOND SUBD	C	109010406	MF-4-HD-NP
1202	1/2	West 9th Street	80% OF 50 X 190 OLT 4 Div Z	C	109010201	MF-4-HD-NP

<u>House Number</u>	<u>House Number</u> 2	<u>Street</u>	<u>Legal Description</u>	<u>Status</u>	<u>PID</u>	<u>Zoning</u>
1202		West 9th Street	60% OF 50 X 190 OLT 4 Div Z	C	109010201	MF-4-HD-NP
1200		Windsor Road	150 X 170 FT OLT 7 Div Z	C	110011302	MF-3-H-HD-NP