# Introduction to Complete Streets

January 2013





#### What are Complete Streets?




Complete Streets are streets for everyone, no matter who they are or how they travel.



## What are Complete Streets?

Safe Comfortable Convenient









## What are Complete Streets?

Safe Comfortable Convenient









#### **Americans want choices**

of Americans want more transportation 66% options so they have the <u>freedom to</u> choose how to get where they need to go.

currently feel they <u>have no choice</u> but to drive as much as they do.

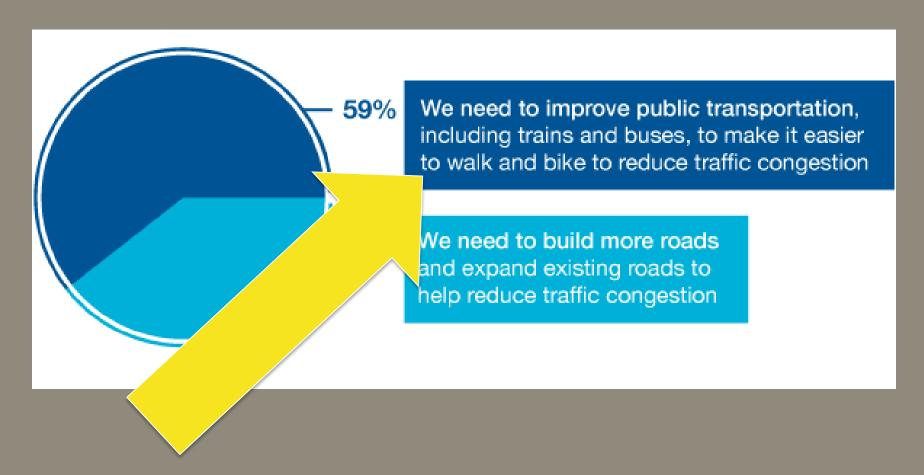
would like to spend less time in the car.

Future of Transportation National Survey (2010)





#### **Getting Out of Traffic**



Future of Transportation National Survey (2010)





#### The tremendous potential

Of all trips:

39%

are less than 3 miles

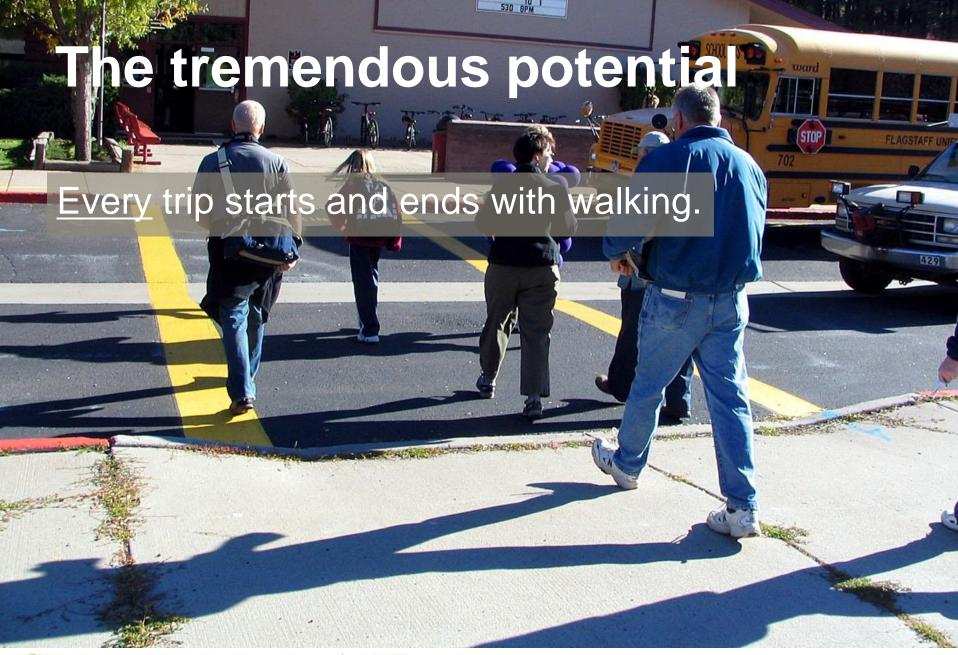
17/0 47/2 are less than are driven 1 mile

of these trips...

National Household Travel Survey (2009)











## People will walk



Centers for Disease Control and Prevention 2012, newpublichealth.org





## Who wants Complete Streets?

47%

54%

56%

of older
Americans say
it is <u>unsafe to</u>
cross a major
street near
their home.

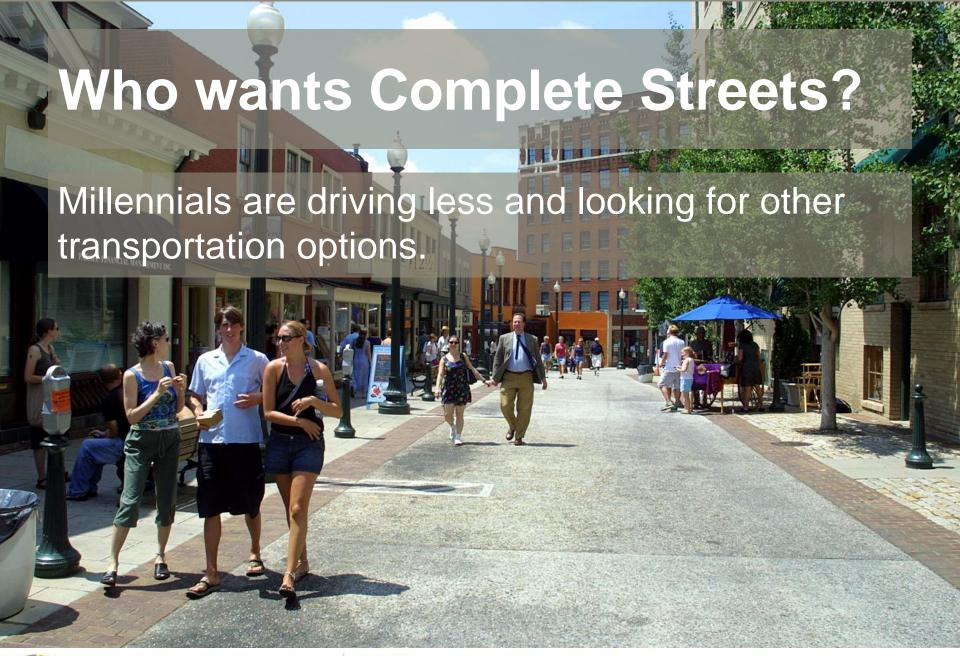
of older Americans living in inhospitable neighborhoods say they would walk and bike more often if the built environment improved.

express strong
support for
adoption of
Complete
Streets policies.

Planning Complete Streets for the Aging of America, AARP













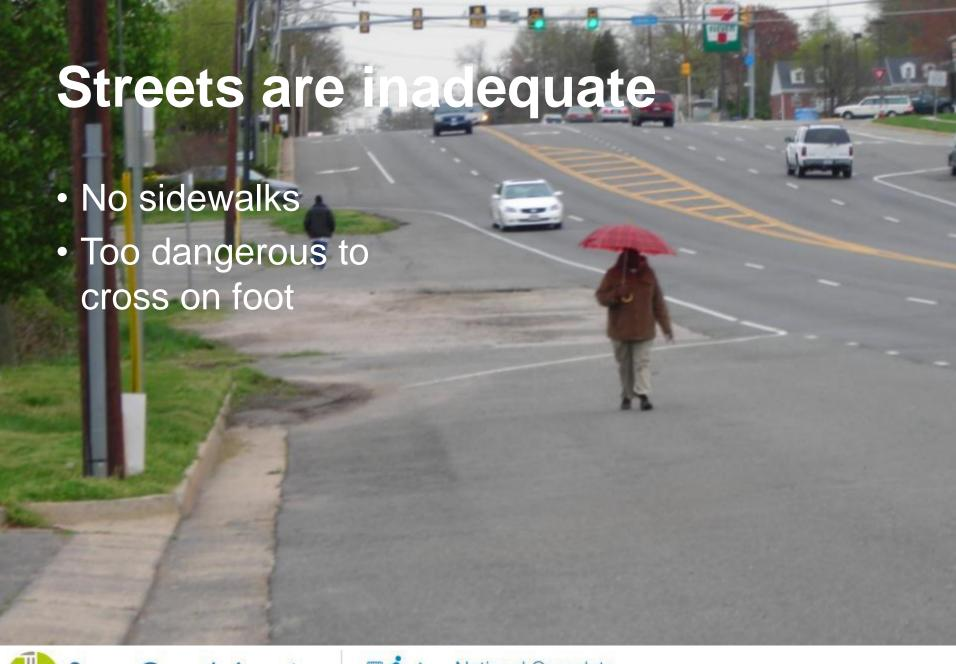


















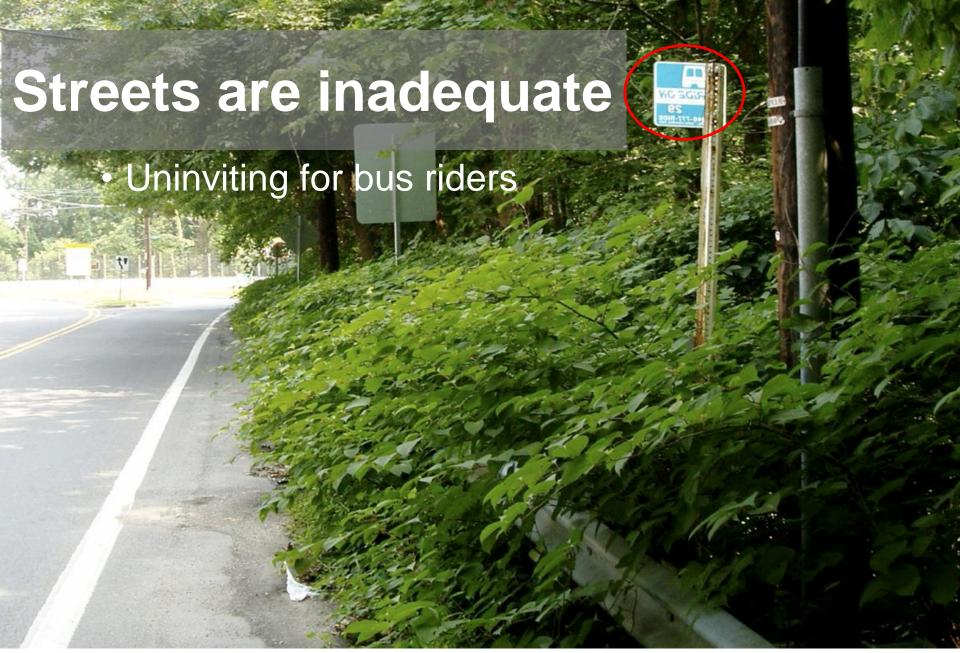







































































## Complete Streets policies



Ensure that the entire right-of-way is planned, designed, constructed, operated, and maintained to provide safe access for all users



#### Complete Streets means:

High-level policy direction

Change the everyday decision-making processes

and systems





## Complete Streets does <u>not</u> mean:

One 'special' street project

A design prescription

A mandate for immediate retrofit

A silver bullet; other issues must be addressed:

Land use (proximity, mixed-use)

Environmental concerns

Transportation Demand Management









































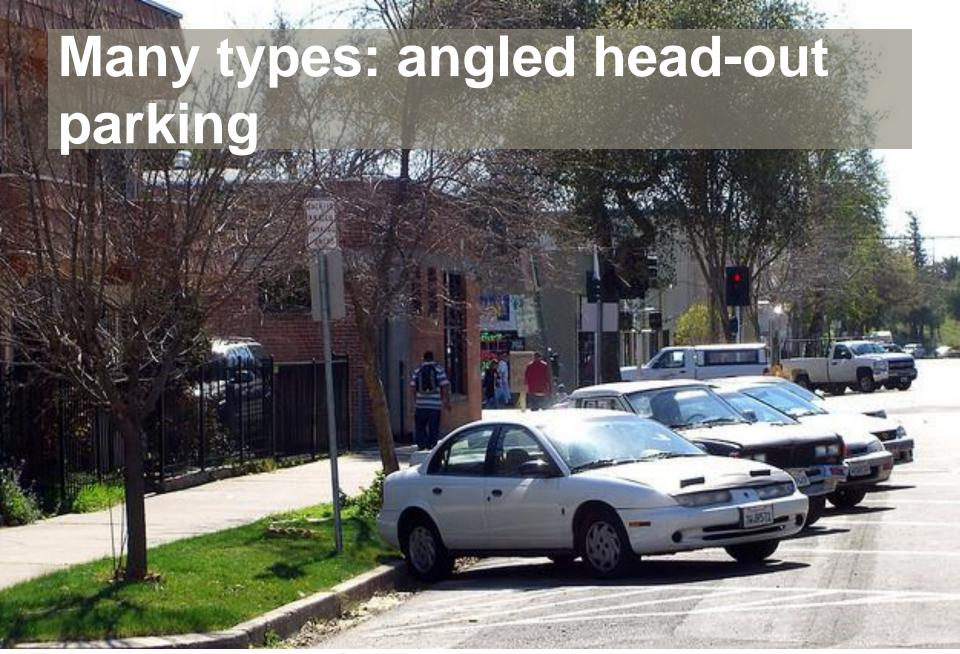


































#### For more information

- Fact sheets, photos, hand outs
- Information on changing policy
- Policy tracking & examples
- Complete Streets blog & monthly newsletter
- Links to research & publications



www.completestreets.org www.smartgrowthamerica.org



## National Complete Streets Coalition Steering Committee

#### **Benefactor**

**AARP** 

America Bikes

American Planning Association

American Public Transportation

Association

Blue Cross and Blue Shield of Minnesota

National Association of REALTORS

**Smart Growth America** 

#### **Platinum**

American Society of Landscape Architects

SvP Design Company

SvR Design Company

#### **Bronze**

Active Living by Design

Alliance for Biking & Walking

Association of Pedestrian and Bicycle Professionals

#### Supporter

America Walks

Institute of Transportation Engineers

League of American Bicyclists

**National Association of City** 

**Transportation Officials** 



#### Copyright & Use

This presentation is licensed under a Creative Commons license permitting non-commercial use with attribution. Any of these conditions may be waived with permission.

For-profit organizations wishing to use this presentation should contact us at sseskin@completestreets.org or 773-270-3534.

For more information about this license, please visit: http://creativecommons.org/licenses/by-nc/2.5/





Smart Growth America is the only national organization dedicated to researching, advocating for and leading coalitions to bring smart growth practices to more communities nationwide.

www.smartgrowthamerica.org

1707 L St. NW Suite 250, Washington, DC 20036 | 202-207-3355