

Project Information

Project Name	Red River Canopy Walk
Parkland Affected by Project	Waller Creek Greenbelt (City of Austin Lot 5, Block 10)
Area of Parkland Needed for Permanent Use	0.049 acres (2,115 sq.ft.)
Area of Parkland Needed for Temporary Use	0.2028 acres (8,832 sq.ft.)

Request

Grant the temporary and permanent use of parkland for an elevated pedestrian walk to improve access and connectivity to the public greenbelt and civic buildings.

Chapter 26: Purpose & Need

Purpose of Project:

The temporary and permanent use of parkland for an elevated pedestrian walk to improve access and connectivity to the public greenbelt and civic buildings.

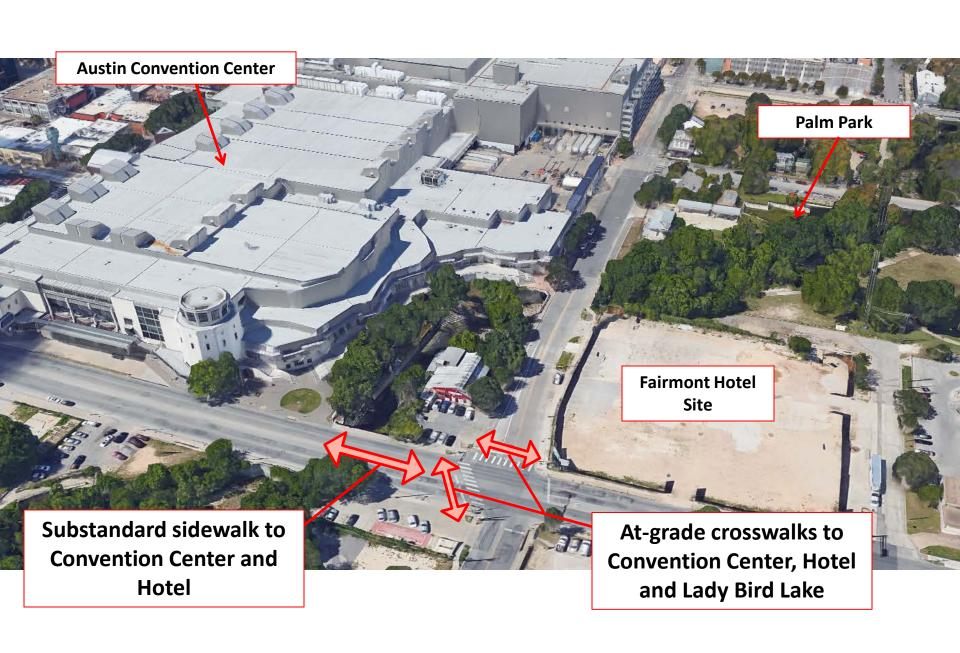
• Public Use:

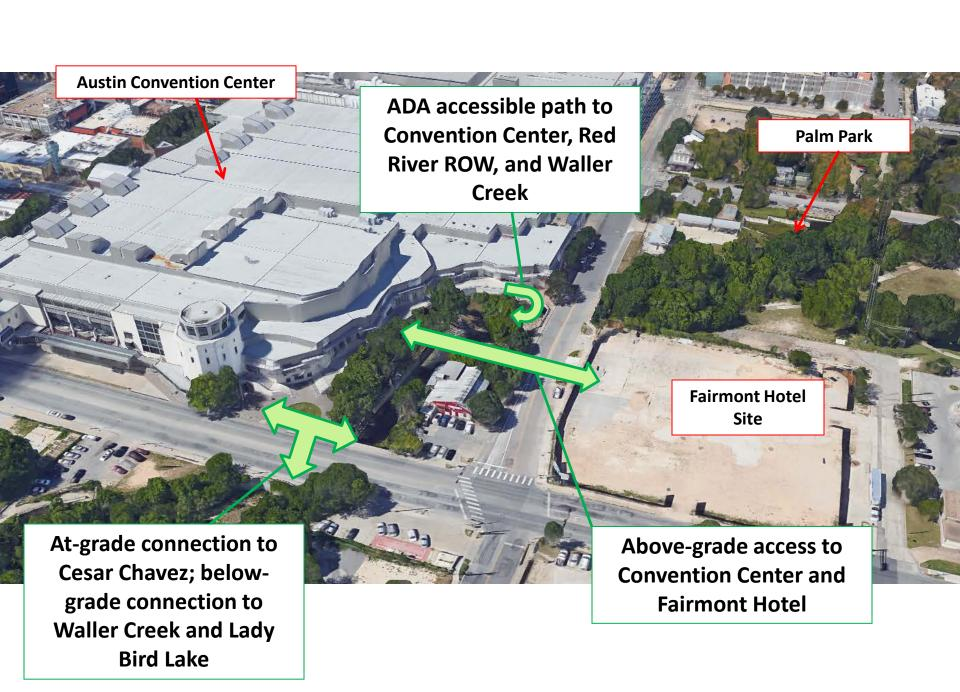
Pedestrian and ADA accessible access to City of Austin parkland, Convention Center, and safe passage to public rights-of-way.

Texas Parks & Wildlife Code – Chapter 26

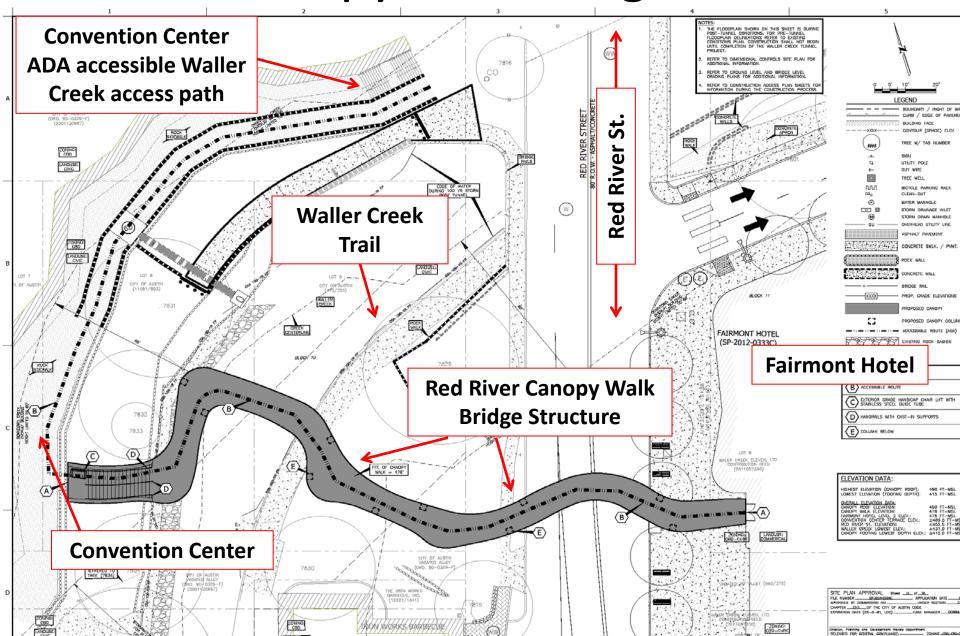
Chapter 26, Section 26.001 states:

- A [city] department... may not approve any program or project that requires the use or taking of any public land designated and used... as a park, recreation area, scientific area, wildlife refuge, or historic site... unless [it is determined that]:
 - There is no feasible and prudent alternative to the use or take of such land; and
 - The program or project includes all reasonable planning to minimize harm to the land, as a park, recreation area, scientific area, wildlife refuge, or historic site, resulting from the use or taking.



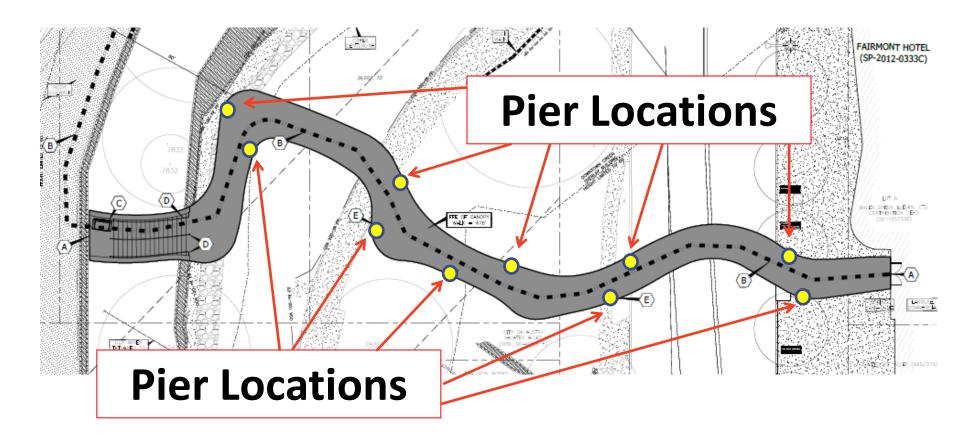


Canopy Walk Diagram



Chapter 26: Request

Permanent Use of Parkland: .049 acres (2,115 sq. ft.)







Chapter 26: Mitigation

- Estimated Value of Improvements Proposed:
 - ACC Terrace Ramp to Red River
 - Red River Ramp to Waller Creek
 - \$500,000 Total Construction Value
- Estimated Value of Parkland Utilized:
 Pending Third Party Appraisal
- Proposed Mitigation Fee:
 On-Going Negotiations

Questions?

