

Cascades Municipal Utility District No. 1 Annexation Area



Cascades MUD Annexation Area

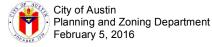


✓ Streets



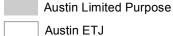
Major Creeks

This product has been produced by the Planning and Zoning Department for the sole purpose of geographic reference. No warranty is made by the City of Austin regarding specific accuracy or completeness. All data by City of Austin except where otherwise indicated.



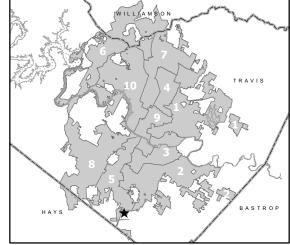
Austin Jurisdiction

Austin Full Purpose



location of property boundaries.

This product is for informational purposes and may not have been prepared for or be suitable for legal, engineering, or surveying purposes. It does not represent an on-the-ground survey and represents only the approximate relative



Cascades MUD in Relation to 2016 Austin City Council Districts