SUBDIVISION REVIEW SHEET

CASE NO.: C8-2014-0013.0A(VAC)

<u>P.C. DATE</u>: April 26, 2016

SUBDIVISION NAME: Kuykendall Heights (Subdivision vacation of the Resubdivision of Lot 7A, Block C, Cannizzo Subdivision Section 2)

AREA: 0.685 acres

LOTS: 2

<u>APPLICANT</u>: Thomas Moorman Jr. & Lauren Moorman AGENT: McClendon & Associates (Carl McClendon)

ADDRESS OF SUBDIVISION: 1912 Paramount Ave

GRIDS: G21

COUNTY: Travis

WATERSHED: Lady Bird Lake

JURISDICTION: Full Purpose

EXISTING ZONING: SF-3

LAND USE: Residential

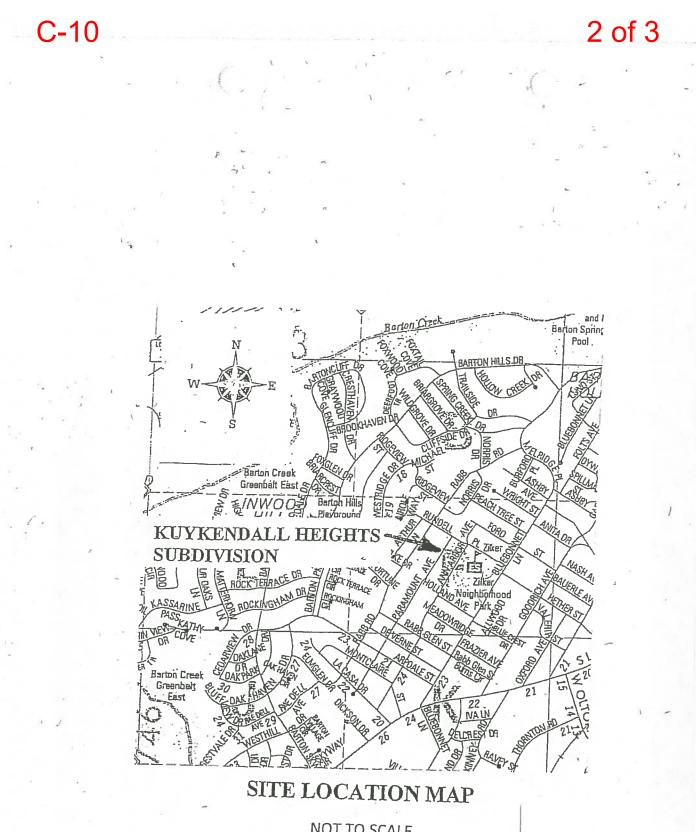
NEIGHBORHOOD PLAN: Zilker (Suspended)

DEPARTMENT COMMENTS: The request is for the approval of the Kuykendall Heights subdivision vacation. The applicant proposes to vacate the Resubdivision of Lot 7A, Block C, Cannizzo Subdivision Section 2 composed of 2 lots on 0.685 acres.

STAFF RECOMMENDATION: The staff recommends approval of the subdivision vacation, the vacation of the subdivision meets applicable State and City of Austin Land Development Code requirements.

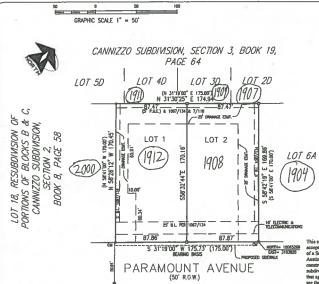
PLANNING COMMISSION ACTION:

<u>CASE MANAGER</u>: Cesar Zavala <u>E-mail</u>: cesar.zavala@austintexas.gov **PHONE:** 512-974-3404



NOT TO SCALE

C - 10



STATE OF TEXAS \$
COUNTY OF TRAVIS \$

W ALL MEN BY THESE PRESENTS:

That I, Lynn Currie, Magpie Group, LLC, owner of Lot 7A Block C, Resubdivision of Lats 6 & 7 BLOCK C, CANNEZCO SUBDIVISION, Section 2, A Subdivision of record in Volume 10, Page 6, of the PHC Records of Travis County, Texas; having been conveyed to Magpie Group, LLC by deed of record in Document No. 2013138150 of the Official Public Records of Travis County, Texas aside property having been approved for resubdivision pursuant to the public notification and hearing provision of Chapter 212.014 of the Texas Local Covernment Code, do hereby resubinive as of Chapter accordance with the Plot shown hereon, to be known as KUYKENONLL HEIGHTS,

A RESUBDIVISION OF LOT 7A. BLOCK C. OF CANNEZZO SUBDIVISION, SEC. 2.

do hereby dedicate to the public use of the streets and easements as shown on. Subject to any easements and restrictions herelolare granted and not sed, Pursuant to Chapter 212 of the Texas Local Government Code and title 25 of usin City code.

my hand this 17th day of December 20.14. Witness

į. LYNN CURRIE MAGPIE GROUP, LLC 1107 S. 8TH STREET AUSTIN, TEXAS 78747

NOTARY'S CERTIFICATE

re me, the undersigned outbority, on this day personally appeared Robert G. May, in to be the person or agent whose name is subscribed to the foregoing ument and acknowledge to me that he executed the same for the purposes and ideration therein expressed and in the copacity stated.


Notary au Summerville My Commission Expires April 28, 2018 North Autor P. SUMMERVILLE Northy Autor, State of fee My Commission Expires April 28, 2016 SURVEYOR'S CERTIFICATE I, WCTOR M. GAR2A am Registered in the State of Texas to practice the profession of land surveying, and do hereby certify that this plat complies with the rules and regulations of Travis County, Texas, and Chapter 25 of the Land Development Code of the City of Austin, as amended, and that said plat was prepared from a physical survey of the property under my direct supervision. Date VICTOR M. CAR2A Date Registered Professional Land Surveyor No. 4740 1404 West North Loop Bird Austin, Texas 78756 Phone (512) 458–6959 Fox (512) 458–9845



Margalita in a state of the second state of th

la denne dia formatione de la constante de la

- 30



AREA TABULATION LOT 1 0.343 AC. 14,929.12 SO. FT. LOT 2 0.342 AC. 14,906,24 SO. FT.

ORIGINAL LOT 7A 0.685 AC.

This subdivision plat was approved and recorded before the construction and acceptance of arrests and other subdivision improvements. Formate to the terms of a starts, how a start, how a start of the terms of the start of the terms of the start of the term of the start of the start of the start of the term of the start of the s in Doct ______ in the Offs 2015019165 separate instrument records s of Travis County, Texas.

STATE OF TEXAS ŝ

COUNTY OF TRAVIS 9

KNOW ALL MEN BY THESE PRESENTS:

I DAVA DEBLAVOIR, CLERIK OF TRAVIS COUNTY, TEXAS DO HEREBY CERTIFY THAT THE FORECOING INSTRUMENT OF WRITING AND ITS CERTIFICATE OF AITHENTICATION WAS FILED FOR RECORD IN MY OFFICE ON THE LID DAY OF HEMMEDIAWARDIS A.D. AT 912.1 O'CLOCK ALM, PLAT I RECORDS OF SAD COUNTY AND STATE IN DOCUMENT NUMBER 2015 000 35. OFFICIAL PUBLIC RECORDS OF TRAVIS COUNTY.

WITNESS MY HAND AND SEAL OF OFFICE OF THE COUNTY CLERK, THIS 10 DAY OF TELAMONY ..., 2015, A.D. DANA DEBEAUVOIR, COUNTY CLERK TRAVIS COUNTY, TEXAS

BY Michael P. Honzalas Michael P. CTONZA/25

THIS SUBDIVISION PLAT IS LOCATED WITHIN THE FULL PURPOSE JURISDICTION OF THE CITY OF AUSTIN ON THIS THE PURPOSE JURISDICTION OF THE CITY _ 2015

January-_. 2015 , AD. During for A GREG GUERNSEY, DIRECTOR PLANNING AND DEVELOPMENT REVIEW DEPARTMENT

ACCEPTED AND AUTHORIZED FOR RECORD BY THE PLANNING COMMISSION OF THE CITY OF AUSTIN, TEXAS, THIS THE 13^{10} day of 100.2015.

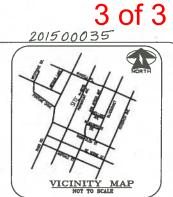
Delle

CHAIRPERSON DANCHE CHAIRPERSON ALA CHAIMAN JEAN STEVENS, SECRETARY

ENGINEER'S CERTIFICATE

I, James C. Avis, P.E. om authorized under the laws of the State of Texas to practice the profession of engineering, and hereby certify that this plot is feasible from an engineering standpoint and complies with the software in present of the Subdivision Ordinance 263A and is the and correct to the best of my knowledge. This tract is not within the 100-yr flood plain limits per FDM Flood Insurance Rate Map 4845200445H, dated September 26, 2008.





GENERAL NOTES

L. ALL RESTRICTIONS AND NOTES FROM THE PREVIOUS EXISTING SUBDIVISION, TRESUBDIVISION OF CAMPIZZO SUBDIVISION SEC. 2', RECORDED IN BOOK B, PAGE SB, PLAF RECORDS, TRANS E CUMNT, TEXES SHALL APPLY TO THIS RESUBDIVISION PLAT.
 M. DIO SHALL BE OCCURED UBIT. THE STRUCTURE IS CONTRECT TO THE CITY OF AUSTIN WATER AND MASTEWARE UTILITY SUBDIVISION MUST BE IN ACCORDANCE WITH THE CITY OF AUSTIN UTILITY DESIGN. CRIETER, THE WATER AND MASTEWARE UTILITY ALL MAREN AND MASTEWARE UTILITY STEPS. SECTION GTHS SUBDIVISION MUST BE IN ACCORDANCE WITH THE CITY OF AUSTIN UTILITY DESIGN. CRIETER, THE WATER AND MASTEWARE UTILITY. ALL MAREN AND MASTEWARE CONSTRUCTION.
 M. AND MASTEWARE CONSTRUCTION.
 M. RUMINOS, FENCE, SHALL DE IN CONFORMANCE WITH THE CITY OF AUSTIN ZOMING ORDMANCE REDURDENTS.
 M. DIMUNGS, FENCE, LINES, SHALL DE IN CONFORMANCE WITH THE CITY OF AUSTIN ZOMING ORDMANCE REDURDENTS.
 M. DIMUNGS, FENCE, LINES, SHALL DE IN CONFORMANCE WITH THE CITY OF AUSTIN ZOMING ORDMANCE ASEMENTS EXCEPT AS APPROVED BY THE CITY OF AUSTIN.
 M. DIMUNGS, FENCE, LINES ON PRANTE PROPERTY SOMELL BE MATABUED BY THE PROPERTY OWNER OR NES SOKINS.
 M. DIMUNGS, FENCE, LUNDSCOMPIC, OR THES OBSING.
 M. DIMUNGS, FENCE, LUNDSCOMPIC, AND HES OR HER SUCCESSORS AND ASSINGS, SSUESE SEREONSBILLY FOR ALCOSS TO DRAMAGE CASELENTS. AS MAY BE NECESSARY AND SHALL NOT PROHEBIT ACCESS BY COVERNIANEMA. UNTRONKER, DRA ALCOSS TO DRAMAGE CASELENTS, DAMANCE, SUBBONSION, AND HES OR HER SUCCESSORS AND ASSINGS, SSUESE SEREONSBILLY FOR ALCOND OF PEUCLITING UMAY BE RECORRENCES THAT FLAT VARIATION OF COVER UNDERGENTAL BEAM OF AUSTING THAT THE CITY OF AUSTINGTON ON REQUIREMENTS.
 M. DI STRUET, MARMACE, SUBEWISSION AND ONE SOLE PENNER.
 M. DI STRUET, MARMACE, SUBEWISSION AND ONE OCCUPTED AND A

			Austin, Texas 78747 Texas PE Firm No. F-11284	REVISE): 12/9/14 BC	CASE # C8-2014-0013.0A SUBMITUL DATE: DI/21/2014
LOT	7A, BLOCK	A RESUBI	ALL HEIGHTS, DIVISION OF ZZO SUBDIVISION,	SECTION	2	B & G SURVETING, LLC min Exchange on Knobl-0 www.BANDOSURVEY.Cold 1404 fluid. Netls. Lupp Bluk, Authly. Toxon 7775 Orice 512*453-6809 - For 312*453-6805
	1. 1	CITY OF AUSTI	N, TRAVIS COUNTY, TEXAS			DATE: 01/6/13 WILLIAM JOB #R1204313A_PLAT CALCULATIONS: TSK SCALE: 1° = 50° DRAFTING: V.S. 1 OF

GL-3/3/15 QC- JM -3/3/2015