Item C-01 1 of 17

ZONING CHANGE REVIEW SHEET

<u>CASE</u>: C14-2015-0146 – 1414 W. Oltorf Street <u>Z.A.P./ P.C. DATE</u>:

April 26, 2016 June 14, 2016 June 28, 2016 July 12, 2016

ADDRESS: 1402, 1412, 1414 W. Oltorf Street & 2043 South Lamar Boulevard

DISTRICT AREA: 5

OWNER/APPLICANT: JStrain, LLC, Scott Trainer

<u>AGENT</u>: Metcalfe, Wolf, Stuart & Williams, LLP, Michele Rogerson Lynch

ZONING FROM: CS, SF-3, CS-CO (Tract 1), CS-MU-V-CO (Tract 2) TO: CS-MU-CO &

CS-MU-V-CO AREA: 4.247 acres

STAFF RECOMMENDATION:

Recommend CS-MU-CO & CS-MU-V-CO

The following uses will be prohibited and included in a conditional overlay:

Adult-oriented businesses Exterminating services

Agricultural sales and services Kennels

Automotive rentals Laundry services

Automotive repair services Limited warehousing and distribution

Automotive sales

Outdoor entertainment

Outdoor sports & recreation

Bail bonds Pawn shop services

Campground Plant nursery

Construction sales and services Scrap and salvage services

Convenience storage Service station
Drop-off recycling collection facility Vehicle Storage
Equipment sales Veterinary services

Equipment services

The following conditions will be addressed in a Conditional Overlay, Public & Private Restrictive covenants:

- Prohibition of late hour alcohol sales
- Vegetative screening along the boundary with 1416 W. Oltorf Street.
- Impervious cover for 1414 W. Oltorf Street limited to 90%.
- W. Oltorf Street streetscape improvements to include increased street tree planting.
- Prohibit live outdoor amplified music within the compatibility setbacks adjacent to 1416 W. Oltorf Street.

Item C-01 2 of 17

-Storm drain outfalls shall be designed to minimize point discharge and increase infiltration into the critical water quality zone and 100-year fully developed floodplain.

- West Bouldin Creek floodplain/bank restoration and invasive species removal.
- Recreational trail easement along West Bouldin Creek.

PLANNING COMMISSION RECOMMENDATION:

April 26, 2016 – POSTPONED BY STAFF TO JUNE 14, 2016 ON CONSENT. VOTE 13-0, (MOTION BY J. SCHISSLER, F. KAZI 2^{ND}).

June 14, 2016 – POSTPONED BY STAFF TO JUNE 28, 2016 ON CONSENT. VOTE 11-0, (MOTION BY P. SEEGER, A. PINEYRO DE HOYOS 2ND, J. THOMPSON & N. ZARAGOSA ABSENT).

June 28, 2016 – POSTPONED BY STAFF TO JULY 12, 2016 ON CONSENT. VOTE 12-0, (MOTION BY J. VELA 1st, N. ZARAGOZA 2nd, J. THOMPSON ABSENT).

<u>DEPARTMENT COMMENTS</u>: Staff supports the request with added conditions. On November 9, 2015, the applicant requested a waiver to compatibility from the Board of Adjustment. The request was approved with conditions. Staff is recommending including those provisions as part of the zoning case. They are referenced above and will be part of a conditional overlay and restrictive covenant.

This case is located within the Zilker Neighborhood Planning Area which does not have an adopted plan at this time so a plan amendment is not required. It is located at the intersection of S. Lamar Boulevard and W. Oltorf Street. The area is predominately commercially zoned. There are single family residences adjacent to the subject tracts, however, those properties have commercial zoning (CS). A significant portion of the subject property is located within the 100 year floodplain. The owner is not proposing to request a floodplain variance. The proposed project will be a market style development with local food purveyors, a mix of commercial and office uses, structured parking and will include the existing Olivia Restaurant.

A large portion of the property is vacant and was the former home to the "Enchanted Forest" which was an art and event space. The former owner of the property was cited by Austin Code Enforcement as the events grew larger and noise complaints were received. The applicant has combined several properties adjacent to the Olivia Restaurant which they own and are planning a consolidated development as described above. South Lamar Boulevard is designated as an Activity Corridor in Imagine Austin. Corridors are characterized by a variety of activities and types of buildings located along the roadway — shopping, restaurants and cafés, parks, schools, single-family houses, apartments, public buildings, houses of worship, mixed-use buildings, and offices.

ISSUES:

The applicant requested and received approval with conditions from the Board of Adjustment for a waiver of compatibility standards. Those conditions are included in the conditional overlay and restrictive covenants mentioned above in the staff recommendation. The Zilker Neighborhood Association did not oppose the waiver

Item C-01 3 of 17

to compatibility standards with the conditions. The applicant supports the inclusion of the conditions with the zoning case.

This project is located along the South Lamar Corridor Study area which was completed by the Austin Transportation Department (ATD) in May 2016. At the time of site plan the Austin Transportation Department (ATD) is proposing the applicant provide fiscal for the following traffic mitigation:

- ADA-compliant crosswalks and pedestrian ramps. Move crosswalk from south side of S. Lamar to north side of S. Lamar.
- Remove channelization of north bound right turn lane.
- Install north bound bus queue jump for transit.

These improvements are recommended in the S. Lamar Corridor Study.

EXISTING ZONING AND LAND USES:

	ZONING	LAND USES
Site	Tract 1: CS, SF-3, CS-CO	Tract 1: Vacant and family residence. Tract 2: Restaurant
	Tract 2: CS-MU-V-	
	CO	
North	CS, CS-V	Restaurant, Retail, Office, Used Car Sales, Auto
		repair
East	CS-V, CS-MU-V-CO	Used Car Sales, undeveloped
South	CS	Single family residence
West	CS, CS-V	Retail

NEIGHBORHOOD PLANNING AREA: Zilker NPA (Suspended) **TIA or NTA:** TIA

WATERSHED: West Bouldin Creek

DESIRED DEVELOPMENT ZONE: Yes

CAPITOL VIEW CORRIDOR: No HILL COUNTRY ROADWAY: No

NEIGHBORHOOD ORGANIZATIONS:

Austin Heritage Tree Foundation Austin Neighborhoods Council

Bike Austin

Bouldin Creek Neighborhood

Association

Bouldin Creek Neighborhood Planning

Team

Friends of Austin Neighborhoods

Friends of the Emma Barrientos MACC

Galindo Area Patriotic Porch Party Galindo Elementary Neighborhood

Association

Meadowbrook Neighborhood

Association

Preservation Austin

Real Estate Council of Austin

Save our Springs Alliance

Sierra Club Austin Regional Group

South Central Coalition

South Lamar Neighborhood

Association

The Thornton View Owners Association

Zilker Neighborhood Association

Item C-01 4 of 17

<u>SCHOOLS</u>: Austin HS, O'Henry MS, Zilker Elementary

CASE HISTORIES FOR THIS PROPERTY

NUMBER	REQUEST	PLANNING COMMISSION	CITY COUNCIL
C14-2011-0094	SF-3 to CS	Recommend CS-CO (90%	Approved CS-CO (10/20/11)
1414 W. Oltorf		IC & uses)	
C14-2008-0060	CS-MU-	Recommend CS-MU-V-CO	Approved CS-MU-V-CO
2043 S. Lamar	CO to CS-		(10/16/08)
	MU-V-CO		
C14-05-0180	SF-3 & CS	Recommend CS-MU-CO	Approved CS-MU-CO
2043 S. Lamar	to CS-MU	(2000 trips & uses)	(12/15/05)
C14-97-0080	SF-3 to CS	Recommend CS-CO (2000	Approved CS-CO (10/30/97)
1412 W. Oltorf		trips)	

CASE HISTORIES FOR SURROUNDING PROPERTIES

NUMBER	REQUEST	PLANNING COMMISSION	CITY COUNCIL
ORD. 67-0112	A (residential)	C (commercial)	Approved 1/12/67
	to C		
	(commercial)		

ABUTTING STREETS:

NAME	ROW	PAVEMENT	CLASSIFICATION
S. Lamar Blvd	58 ft.	57 ft.	Arterial
W. Oltorf St	Varies	45 ft.	Arterial
	from 79 ft.		
	to 90 ft.		

CITY COUNCIL DATE: ACTION:

ORDINANCE READINGS: 1st 2nd 3rd

ORDINANCE NUMBER:

CASE MANAGER: Andrew Moore **PHONE**: 512-974-7604

EMAIL: andrew.moore@austintexas.gov

NPZ Comprehensive Planning Review - Kathleen Fox 512-974-7877

1404, 1480, 1412, 1414 W. Oltorf Street and 2043 South Lamar Boulevard CS; SF-3; CS-MU-V-CO to CS-MU-CO and CS-MU-V-CO

This zoning case is located on the east side of W. Oltorf Street, and the south side of S. Lamar Blvd., on a 4.2 acre lot, which contains an existing restaurant, a couple of rental houses, and vacant land. The property is also located within the boundaries of the Zilker Neighborhood Planning area, which does not have an adopted

Item C-01 5 of 17

neighborhood plan. Surrounding land uses includes a used car lot, an auto body shop, a single family house, and a coffee and wine bar to the north, a railroad track and a single family house to the south, vacant land to the east (which is mostly along a creek), and a drug store and office supply store to the west. The proposed use is a multistory mixed use project (commercial and office but no residential uses) with structured parking.

The conditional overlay would include but is not limited to: the prohibition on late-hours alcohol sales; prohibition on outdoor amplified sound within a certain area of the project to be defined; a vegetative screening along the northern and eastern side of the adjacent lot; Core Transit Corridor streetscape standards on Oltorf frontage; limitation of 90% impervious cover within the compatibility setback area from 1416 Oltorf Street; the restoration and enhancement of the creek located on the east end of the property and the floodplain; and prohibition of certain CS uses, which is currently being negotiated with the zoning case manager.

Imagine Austin

The Imagine Austin Growth Concept Map, found in the Imagine Austin Comprehensive Plan, identifies S. Lamar Boulevard as an Activity Corridor. (W. Oltorf Street is also a heavily traveled corridor.) Activity corridors are the connections that link activity centers and other key destinations to one another and allow people to travel throughout the city and region by bicycle, transit, or automobile. Corridors are characterized by a variety of activities and types of buildings located along the roadway — shopping, restaurants and cafés, parks, schools, single-family houses, apartments, public buildings, houses of worship, mixed-use buildings, and offices. The following Imagine Austin policies are applicable:

- **LUT P3.** Promote development in compact centers, communities, or along corridors that are connected by roads and transit that are designed to encourage walking and bicycling, and reduce health care, housing and transportation costs.
- LUT P4. Protect neighborhood character by directing growth to areas of change that includes designated redevelopment areas, corridors and infill sites. Recognize that different neighborhoods have different characteristics and new and infill development should be sensitive to the predominant character of these communities.
- **LUT P7.** Encourage infill and redevelopment opportunities that place residential, work, and retail land uses in proximity to each other to maximize walking, bicycling, and transit opportunities.

Analysis and Conclusion

The proposed mixed use project will provide additional: employment, neighborhood goods and services; improved pedestrian options along both W. Oltorf Street and S. Lamar Blvd; environmental remediation to restore the creek and natural areas; and immediately adjacent to a CapMetro public transit stop. Based upon the surrounding commercial uses located along South Lamar Blvd. and Oltorf Street; the property being located along a major Activity Corridor, which supports commercial uses, including super markets, restaurants, and office and; the Imagine Austin policies referenced above, which supports a variety of land uses to promote

Item C-01 6 of 17

complete communities, staff believes that this mixed use project is supported by the Imagine Austin Comprehensive Plan.

NPZ Environmental Review - Mike McDougal 512-974-6380

- 1. The site is not located over the Edwards Aquifer Recharge Zone. The site is located in the West Bouldin Creek Watershed of the Colorado River Basin, which is classified as an Urban Watershed by Chapter 25-8 of the City's Land Development Code. It is in the Desired Development Zone.
- 2. Zoning district impervious cover limits apply in the Urban Watershed classification.
- 3. According to floodplain maps there is a floodplain within the project location. Based upon the location of the floodplain, offsite drainage should be calculated to determine whether a Critical Water Quality Zone exists within the project location.
- 4. Standard landscaping and tree protection will be required in accordance with LDC 25-2 and 25-8 for all development and/or redevelopment.
- 5. Numerous trees will likely be impacted with a proposed development associated with this rezoning case. Please be aware that an approved rezoning status does not eliminate a proposed development's requirements to meet the intent of the tree ordinances. If further explanation or specificity is needed, please contact the City Arborist at 512-974-1876. At this time, site specific information is unavailable regarding other vegetation, areas of steep slope, or other environmental features such as bluffs, springs, canyon rimrock, caves, sinkholes, and wetlands.
- 6. This site is required to provide on-site water quality controls (or payment in lieu of) for all development and/or redevelopment when 8,000 s.f. cumulative is exceeded, and on site control for the two-year storm.
- 7. At this time, no information has been provided as to whether this property has any preexisting approvals that preempt current water quality or Code requirements.

DSD Transportation Review – Natalia Rodriguez – 512-974-3099

- TR1. Lamar Boulevard and Oltorf Street are part of The Austin Metropolitan Area Transportation Plan. Additional right-of-way may be required at the time of subdivision and/or site plan, whichever comes first.
- TR2. A traffic impact analysis is required and has been received. Additional right-of-way, participation in roadway improvements, or limitations on development intensity may be recommended based on review of the TIA. [LDC, Sec. 25-6-142]. Comments will be provided in a separate memo.

Item C-01 7 of 17

TR3.	Existina	Street	Characteristics	;:
------	----------	--------	-----------------	----

Name	ROW	Pavement	Classification	Sidewalks	Bike Route	Capital Metro (within 1/4 mile)
Lamar Blvd.	58 ft.	57 ft.	Arterial	Yes	Yes, Bike Lane	Yes
Oltorf St.	Varies from 79 ft. to 90 ft.	45 ft.	Arterial	Yes	Yes, Shared Bike Lane	Yes

Complete Streets Review (Ordinance #20140612-119)

- TR4. Nadia Barrera, Urban Trails, Public Works Department and Nathan Wilkes, Bicycle Program, Austin Transportation Department may provide additional comments regarding bicycle and pedestrian connectivity per the Council Resolution No. 20130620-056.
- TR5. According to the Austin 2014 Bicycle Plan approved by Austin City Council in November, 2014, a protected bike lane is recommended for Lamar Boulevard and Oltorf Street.
- TR6. This project is adjacent to a street where the curb is proposed to be moved to achieve superior bicycle facilities. Staff will contact Nathan Wilkes, Bicycle Program, ATD for guidance for the proper alignment.
- TR7. If the requested zoning is granted, then the following shall be included as a condition of zoning: "Oltorf Street shall comply with the Subchapter E Core Transit Corridor standards and requirements." Attachment

NPZ Austin Water Utility Review - Neil Kepple - 512-972-0077

The landowner intends to serve the site with City of Austin water and wastewater utilities. The landowner, at own expense, will be responsible for providing any water and wastewater utility improvements, offsite main extensions, utility relocations and or abandonments required by the land use. The water and wastewater utility plan must be reviewed and approved by the Austin Water Utility for compliance with City criteria and suitability for operation and maintenance. Depending on the development plans submitted, water and or wastewater service extension requests may be required. All water and wastewater construction must be inspected by the City of Austin. The landowner must pay the City inspection fee with the utility construction. The landowner must pay the tap and impact fee once the landowner makes an application for a City of Austin water and wastewater utility tap permit.

Storm Water Detention

At the time a final subdivision plat, subdivision construction plans, or site plan is submitted, the developer must demonstrate that the proposed development will not result in additional identifiable flooding of other property. Any increase in storm

Item C-01 8 of 17

water runoff will be mitigated through on-site storm water detention ponds, or participation in the City of Austin Regional Storm water Management Program if available.

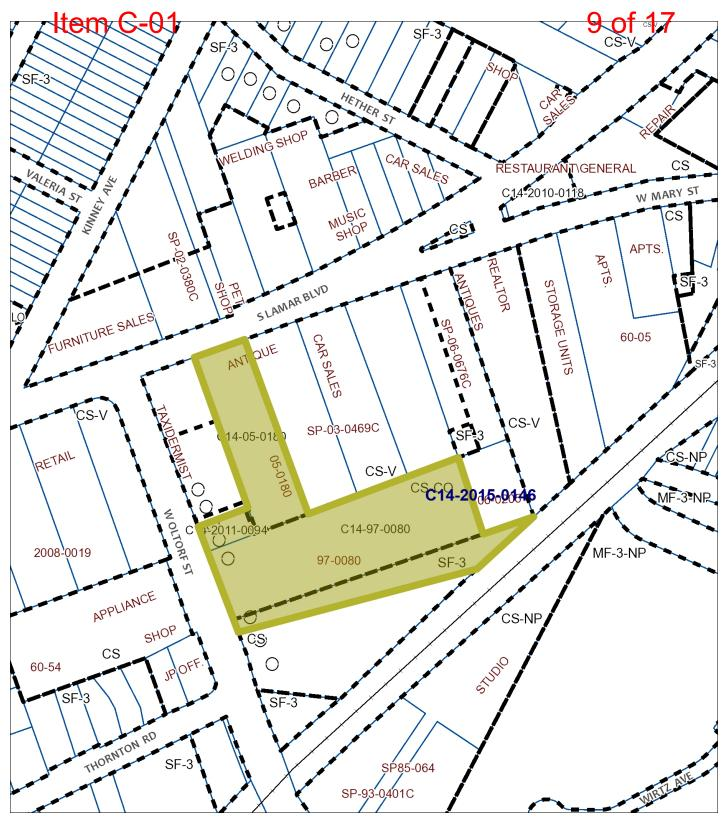
NPZ Site Plan Review - Rosemary Avila 512-974-2784

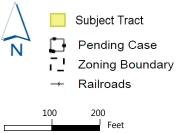
Site plans will be required for any new development other than single-family or duplex residential.

Any new development is subject to Subchapter E. Design Standards and Mixed Use. Additional comments will be made when the site plan is submitted.

Any development which occurs in an SF-6 or less restrictive zoning district which is located 540-feet or less from property in an SF-5 or more restrictive zoning district will be subject to compatibility development regulations.

The site is not subject to compatibility standards. The applicant received a waiver from the Board of Adjustment in November, 2015. The waiver is valid for one-year.





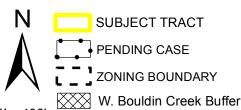
ZONING ZONING CASE#: C14-2015-0146

This product is for informational purposes and may not have been prepared for or be suitable for legal, engineering, or surveying purposes. It does not represent an on-the-ground survey and represents only the approximate relative location of property boundaries.



This product has been produced by CTM for the sole purpose of geographic reference. No warranty is made by the City of Austin regarding specific accuracy or completeness.





ZONING & VICINITY

ZONING CASE#: C14-2015-0146

LOCATION: 1414 W. Oltorf St.. & 2043 S. Lamar Blvd.

SUBJECT AREA: 4.247 ACRES MANAGER: ANDREW MOORE





MICHELE R. LYNCH 512.404.2251 mlynch@mwswtexas.com

October 26, 2015

Via E-Mail

Chair William Burkhardt and
Board of Adjustment Members
c/o Leane Heldenfels
City of Austin Development Services Dept.
505 Barton Springs Road, 1st Floor
Austin, Texas 78704

Re: PREVIOUSLY ITEM NO. M-6, before Board of Adjustment on

November 9, 2015: C15-2015-0141; Michele R. Lynch for Scott Trainer 1402, 1412, 1414

W. Oltorf Street and 2043 S. Lamar Blvd.

Dear Chair Burkhardt and Board of Adjustment Members:

Since the last Board of Adjustment hearing, we have finalized our agreements with the Zilker Neighborhood Association as noted in the attached letter, with the additional clarification below:

Restoration and enhancement of the creek and floodplain. Mr. Trainer is working with the Watershed Protection Department (WPDR) on options to be handled with the site plan for restoration and enhancement of the creek and floodplain, to assist with erosion control, to preserve existing trees, and to secure public access according to the considerations below as discussed with the WPDR:

- Infiltration into the floodplain area to assist with tree and other vegetation improvement/preservation. This can best be accomplished by avoiding concentrated discharge from water quality/detention, and use methods to spread out released flows. We discussed options such as the use of a trench system from the detention and water quality outlet pipes in the floodplain/CWQZ as opposed to a berm system, which is not readily allowed in the floodplain/CWQZ. The trench system may include appropriately sized rocks in the trenches based on creek flow velocity to assist with slowing released water, and allowing released water to spread out to avoid concentrated discharge.
- Use of rain gardens as opposed to detention to assist with vegetation development throughout project, but discussed that the high percent of pervious cover on this project achieves the same objective.



Chair William Burkhardt and Board of Adjustment Members October 26, 2015 Page 2

- Increase understory species in the floodplain. Careful selection of appropriate species should be considered given the dense upper-story canopy. Consideration for drought tolerant, native species to assist with the already diversification of species in the creek area.
- Removal of invasive species particularly Nandina, bamboo, Ligustrum and Photinia.
- Increase landscape areas in the development. We explained the areas that we're already adding additional landscaping.
- With new landscaping, grade the site where possible to increase natural watering from runoff vs. only relying on sprinkler system.
- The addition of a trail for public access within the creek floodplain/CWQZ
 can be carefully included, such that it does not conflict with these restoration
 and enhancement measures.

If you have any questions or need additional information, please feel free to call me.

Sincerely,

Michele R. Lynch
Michele R. Lynch

MRL:kw Enclosures Item C-01 13 of 17

Zilker Neighborhood Association

♦ 2009 Arpdale ♦ Austin, TX 78704 ♦ 512-447-7681 ♦

November 9, 2015

Board of Adjustment City of Austin Watershed Protection and Development Review Dept.

Re: Variance requests C15-2015-0141, 1404-1414 Oltorf

Dear Chairman and Board Members:

Since our letter of Oct. 6, 2015, outlining the conditions under which the Zilker Neighborhood Association (ZNA) Executive Committee agreed not to oppose the setback and height variances requested in Case C15-2015-0141, we have clarified parts of our agreement with the applicant. Regarding the compatibility issues triggered by the residential use to the west and by the SF-3 zoning to the east, ZNA requests that any driveway and height variances granted here include the following conditions:

- 1. **Prohibit late-hours alcohol sales.** (Our objective is to reduce late-night car traffic on the driveway adjacent to the residential use and to reduce after-midnight disturbances experienced by residents south of Oltorf, east of the creek, and west of South Lamar.)
- 2. Prohibit live outdoor amplified music within the 100-foot compatibility setback surrounding 1416 Oltorf, except where the setback intersects the courtyard north of the Market building (Exhibit A). Performances may be permitted in that part of the courtyard if they are shielded by buildings or other sound barriers on the west and south. Outdoor events on the courtyard will not exceed the terms currently in effect for the rest of the neighborhood: 70 decibels, with cutoff times of 8 p.m. Sunday-Thursday and 10 p.m. Friday-Saturday. Additionally, outdoor events shall comply with the sound agreement between the property owner and the Zilker Neighborhood Association. (Our objective is to prevent the creation of rooftop patios within the setback or the staging of performances on the site of Building C, if Building C is not constructed, that could project amplified sound to the west and south over most of the neighborhood.)
- 3. Require improved screening (trees) on the side and back of 1416 Oltorf.
- 4. **Implement superior streetscape and commercial design standards on the Oltorf frontage.** (Our objective is to assure that wider sidewalks with street trees and more landscaping are installed consistent with the design standards required on South Lamar.)
- 5. Limit impervious cover to 90% within the compatibility setback.
- 6. **Restore and enhance the creek and floodplain.** Details of the applicant's proposal to

Item C-01 14 of 17

restore and enhance the creek and floodplain are listed in the letter from Michele R. Lynch dated Oct. 26, 2015. ZNA's interest in the City-owned property is that it remain available for future greenbelt access and public use, and that the floodplain and urban forest be protected. The applicant's proposal advances that objective by establishing a high standard for creek and forest protection, as described in our previous letter.

7. Prohibit these uses:

Drive-in service use as an accessory Equipment repair services use to a commercial use (contained in the Exterminating services 2011 conditional overlay for 1414 Oltorf) Funeral services

Kennels Adult oriented businesses Agricultural sales and services Laundry services

Automotive rentals Limited warehousing and

Automotive repair services Automotive sales Outdoor entertainment

Automotive washing (of any type) Outdoor sports & recreation

distribution

Bail bond services Pawn shop services

Campground Plant nursery

Scrap and salvage services Construction sales and services

Convenience storage Service station Drop-off recycling collection facility Vehicle storage Equipment sales Veterinary services

All of these conditions will help to mitigate the compatibility issues and help to preserve the intent of our previous agreements.

(signed)

Lorraine Atherton,

ZNA Zoning Committee member, on behalf of the ZNA Executive Committee

Item C-01

From: "Moore, Andrew" < Andrew.Moore@austintexas.gov>

Sent: Thursday, April 28, 2016 2:02 PM

Subject: RE: C14-2015-0146 - 1404.1408,1412 & 1414 W. Oltorf Street

Good Afternoon Ms. Thatcher,

This case was postponed at the April 26th Planning Commission meeting to June 14th. The applicant is working with the Transportation Department to address improvements to the Oltorf/S. Lamar intersection. Also, the applicant has agreed to providing wider sidewalks and street trees along Oltorf to provide a safer pedestrian environment.

If you are interested in getting specific information on the type of market the applicant is proposing, I'm happy to forward your email along so they can get in touch with you directly.

Please let me know if you have additional questions and if you're ok with me forwarding your email.

Thanks,

Andy

Andrew Moore
Senior Planner
City of Austin - Planning & Zoning Department
505 Barton Springs Road, 5th Floor
Austin, Texas 78704
512-974-7604
www.austintexas.gov

From:

Sent: Thursday, April 28, 2016 12:26 PM

To: Moore, Andrew

Subject: C14-2015-0146 - 1404.1408.1412 & 1414 W. Oltorf Street

Mr. Moore.

I wanted to check the status of the above referenced case.

I previously contacted for information by phone but with no success.

There was a prior a request to allow a grocery store in same area Oltorf/Lamar. Is this rezoning request the same?

I am very concerned with the increase in traffic and safety issues for bikers and pedestrians that these changes would bring.

This area is already max out.

Thank you for your assistance.

Sincerely,

Marie Thatcher

Moore, Andrew

From:

Sent:

Monday, May 02, 2016 4:37 PM

To:

Moore, Andrew

Subject:

Re: C14-2015-0146 - 1404.1408,1412 & 1414 W. Oltorf Street

Great. I will let you know if I have more questions.

Thanks!

A BEAUTIFUL DAY TO YOU,

Marie

From: "Moore, Andrew" < Andrew. Moore@austintexas.gov>

Sent: Monday, May 2, 2016 3:21 PM

Subject: RE: C14-2015-0146 - 1404.1408,1412 & 1414 W. Oltorf Street

No problem.

The agent is Michele Rogerson Lynch, 512-404-2251, mlynch@mwswtexas.com.

Andrew Moore Senior Planner City of Austin - Planning & Zoning Department 505 Barton Springs Road, 5th Floor Austin, Texas 78704 512-974-7604 www.austintexas.gov

Sent: Monday, May 02, 2016 4:16 PM

To: Moore, Andrew

Subject: Re: C14-2015-0146 - 1404.1408,1412 & 1414 W. Oltorf Street

Hi Mr. Moore,

Thank you for your quick response.

If you don't mind I would rather contact them and would appreciate if you could give me their contact info.

Thank you!

A BEAUTIFUL DAY TO YOU,

Marie

7

PUBLIC HEARING INFORMATION

A This zoning/rezoning request will be reviewed and acted upon the two public hearings: before the Land Use Commission and the City Council. Although applicants and/or their agent(s) are respected to attend a public hearing, you are not required to attend. However, if you do attend, you have the opportunity to speak FOR or AGAINST the proposed development or change. You may also contact a neighborhood or environmental organization that has expressed an interest in an application affecting your neighborhood.

During its public hearing, the board or commission may postpone or continue an application's hearing to a later date, or may evaluate the City staff's recommendation and public input forwarding its own recommendation to the City Council. If the board or commission announces a specific date and time for a postponement or continuation that is not later than 60 days from the announcement, no further notice is required.

During its public hearing, the City Council may grant or deny a zoning request, or rezone the land to a less intensive zoning than requested but in no case will it grant a more intensive zoning.

However, in order to allow for mixed use development, the Council may add the MIXED USE (MU) COMBINING DISTRICT to certain commercial districts. The MU Combining District simply allows residential uses in addition to those uses already allowed in the seven commercial zoning districts. As a result, the MU Combining District allows the combination of office, retail, commercial, and residential uses within a single development.

For additional information on the City of Austin's land development process, visit our website: www.austintexas.gov/planning.

The Part of the Pa

Austin, TX 78767-8810

P. O. Box 1088

Andrew Moore

City of Austin

Planning & Zoning Department

Written comments must be submitted to the board or commission (or the contact person listed on the notice) before or at a public hearing. Your comments should include the board or commission's name, the scheduled date of the public hearing, and the Case Number and the contact person listed on the notice.

If you use this form to comment, it may be returned to:	If you use this form
6	Comments:
JOD-641-7622	Daytime Telephone:
2	
6/1/8/9)	6
pplication	Your address(es)
213 Oxford to.	2113 02
ease print)	Your Name (please print)
UCGM	+ roncest a
Public Hearing: June 16, 2016, City Council	Public Hearing:
Case Number: C14-2015-0146	Case Number: