ZONING CHANGE REVIEW SHEET

<u>CASE:</u> C14-2017-0009 – 11444 Manchaca Road <u>Z.A.P. DATE:</u> April 4, 2017 April 18, 2017 May 2, 2017

ADDRESS: 11444 Manchaca Road

DISTRICT: 5

OWNER/APPLICANT: 720 Lamar Place, L. C. AGENT: Husch Blackwell LLP (Guy Oliver) (Nikelle S. Meade)

ZONING FROM: I-RR TO: GR

AREA: 0.8980 acres (39,116 square feet)

SUMMARY STAFF RECOMMENDATION:

The Staff recommendation is to grant community commercial (GR-CO) combining district zoning. The Conditional Overlay limits the number of daily vehicle trips to 2,000.

ZONING AND PLATTING COMMISSION RECOMMENDATION:

- April 4, 2017: APPROVED A POSTPONEMENT REQUEST BY STAFF TO APRIL 18, 2017 [B. GREENBERG; A. AGUIRRE – 2ND] (10-0) 1 VACANCY ON THE COMMISSION
- April 18, 2017: APPROVED A POSTPONEMENT REQUEST TO MAY 2, 2017 [A. DENKLER; A. AGUIRRE – 2ND] (9-0) D. BREITHAUPT – ABSENT; 1 VACANCY ON THE COMMISSION

May 2, 2017:

ISSUES:

Correspondence from an adjacent resident is attached at the back of the Staff report.

DEPARTMENT COMMENTS:

The subject lot is undeveloped, zoned interim – single family residence (I-SF-2) and situated along Manchaca Road south of Marcus Abrams Boulevard. It has been used for automotive sales and was annexed into the City limits in December 2016. There is a commercial center containing a service station, food sales, alternative financial services and three vacant lease spaces (the latter approved for liquor sales use) to the north (GR-CO; CS-1-CO); a restaurant and roller rink to the south (I-RR), and the Olympic Heights single family residential subdivision and a stormwater pond is adjacent to the west (I-SF-4A). Commercial and retail

uses front Manchaca Road (I-RR). To the east, there are two townhome developments at the Manchaca Road / Melibee Trail intersection (SF-6-CO). Please refer to Exhibits A (Zoning Map) and A-1 (Aerial View).

The Applicant proposes community commercial (GR) district zoning in order to provide permanent zoning for the existing automotive sales use.

Staff believes the rezoning request is appropriate in terms of its location on an arterial roadway and the presence of other commercial uses on this stretch of Manchaca Road. Commercial uses would serve the residences in proximity to this property and there is adequate separation from residential development.

EXISTING ZONING AND LAND USES:

	ZONING	LAND USES	
Site	I-SF-2	Automotive sales	
North	GR-CO; CS-1-CO; I-	Service station; Food sales; Alternative financial services	
	SF-4A	Vacant lease spaces; 20-foot wide landscaped area on	
		both sides of Marcus Abrams Boulevard	
South	I-RR	Vacant auto repair; Roller skating rink; Religious	
		assembly	
East	SF-6-CO; I-SF-2	Two townhome developments; Single family residences	
		in the Canterbury Trails subdivision	
West	I-RR; I-SF-4A	Water quality/detention pond; Single family residences	
		within the Olympic Heights subdivision	

AREA STUDY: N/A

TIA: Is not required

WATERSHED: Slaughter Creek -Suburban

CAPITOL VIEW CORRIDOR: No

DESIRED DEVELOPMENT ZONE: Yes

HILL COUNTRY ROADWAY: No

SCHOOLS:

Baranoff Elementary School Bailey Middle School Akins High School

NEIGHBORHOOD ORGANIZATIONS:

217 – Tanglewood Forest Neighborhood Association

627 - Onion Creek Homeowners Asso	c. 742 – Austin Independent School District
943 – Save Our Springs Alliance 13	214 – Bauerle Ranch Homeowner's Association
1228 - Sierra Club, Austin Regional G	roup 1340 – Austin Heritage Tree Foundation
1363 – SEL Texas	1398 – Commander, Watch
1528 – Bike Austin	1530 – Friends of Austin Neighborhoods
1559 – Palomino Park HOA 1.	596 – TNR BCP – Travis County Natural Resources

CASE HISTORIES:

NUMBER	REQUEST	COMMISSION	CITY COUNCIL	
C14-2016-0130 -	GR-CO to CS-1	To Grant CS-1-CO	Apvd CS-1-CO as	
11410 Manchaca		w/CO maintaining the	ZAP rec (5-4-2017).	
Rd		provisions for		
		restaurant (general)		
		use, and the list of		
35		prohibited and		
		conditional uses from		
		the 2010 zoning	-	
		ordinance		
C14-2010-0038 -	I-RR to GR-CO,	To Grant GR-CO	Apvd GR-CO as ZAP	
Rezoning 1.56	as amended	w/CO allowing for all	rec (11-4-2010).	
acres at 11410		LR uses and indoor		
Manchaca Rd		entertainment, requires		
		a service station to be		
		located at least 50'		
		from the west property	Ta 18	
		line, establishes that a		
		drive-in services use		
		requires a CUP site		
		plan, and limits trips to		
	2	2,000/day.		
C14-06-0101 -	I-RR to SF-6	To Grant SF-6-CO w/	Apvd SF-6-CO with	
Ravenscroft –		CO limited to 26 units	CO limited to 18 units,	
11401-11499 Blk	5	and 300 trips per day,	5.388 u.p.a. and 300	
Manchaca Rd	-	with a RC for the	trips per day, with a	
		Neighborhood Traffic	RC for the	
	4	Analysis	Neighborhood Traffic	
			Analysis (9-28-2006).	
C14-06-0102 -	I-RR to SF-6	To Grant SF-6-CO w/	Apvd SF-6-CO with	
Ravenscroft –		CO limited to 70 units	CO limited to 78 units,	
11301-11351 Blk		and 698 trips per day,	9.72 u.p.a. and 698	
Manchaca Rd		with a RC for the	trips per day, with a	
	20.	Neighborhood Traffic	RC for the	
	A	Analysis	Neighborhood Traffic	
014.05.0000			Analysis (9-28-2006).	
C14-05-0009 -	I-RR to GR	To Grant GR-CO	Apvd GR-CO with the	
Brazos Zoning –		w/CO allowing	CO for: 1) limits the	
11410 Manchaca		business support	development to the	
Rd		services, general retail	following GR uses:	
		sales (general),	restaurant (general);	
65		personal improvement	business support	
		services and restaurant	services; retail sales	
		(general) and all LR	(general); and personal	

		uses, prohibit drive-in services as an accessory use to a commercial use, and 2,000 trips per day.	improvement services, and all LR uses; 2) prohibits drive-in service as an accessory use to a commercial use; 3) 2,000 trips per day; 4) requires the application of compatibility standards. The Restrictive Covenant limits the personal improvement services use to health and fitness clubs (7-28- 2005).
C14-02-0065 – 14.44 Joint Venture – Manchaca Rd at Ravenscroft Dr	RR to GR	To Grant GR-CO with conditions and restricted to LR development regulations	Apvd LR-CO for Tract 1; LO-CO for Tract 2. CO is for the conditions of the TIA and prohibits drive-in services as accessory to commercial on Tract 1 (4-10-2003).

RELATED CASES:

The property was annexed into the City limits on December 15, 2016 and assigned I-SF-2 district zoning. The rezoning area is platted as Olympic Heights Outlot #2, recorded in August 2007 (C8J-06-0230.0A). Ten feet of right-of-way along Manchaca was dedicated with the plat. An administrative site plan was approved for the construction of additional concrete paving and the installation of a small modular office in May 2014 (SP-2013-0248D). Please refer to Exhibits B and B-1.

ABUTTING STREETS:

Name	ROW	Pavement	Classification	Sidewalks	Bike Route	Capital Metro (within ¼ mile)
Manchaca Road (FM 2304, TxDOT maintained)	128 feet	50 feet	Major Arterial	No	Yes	No



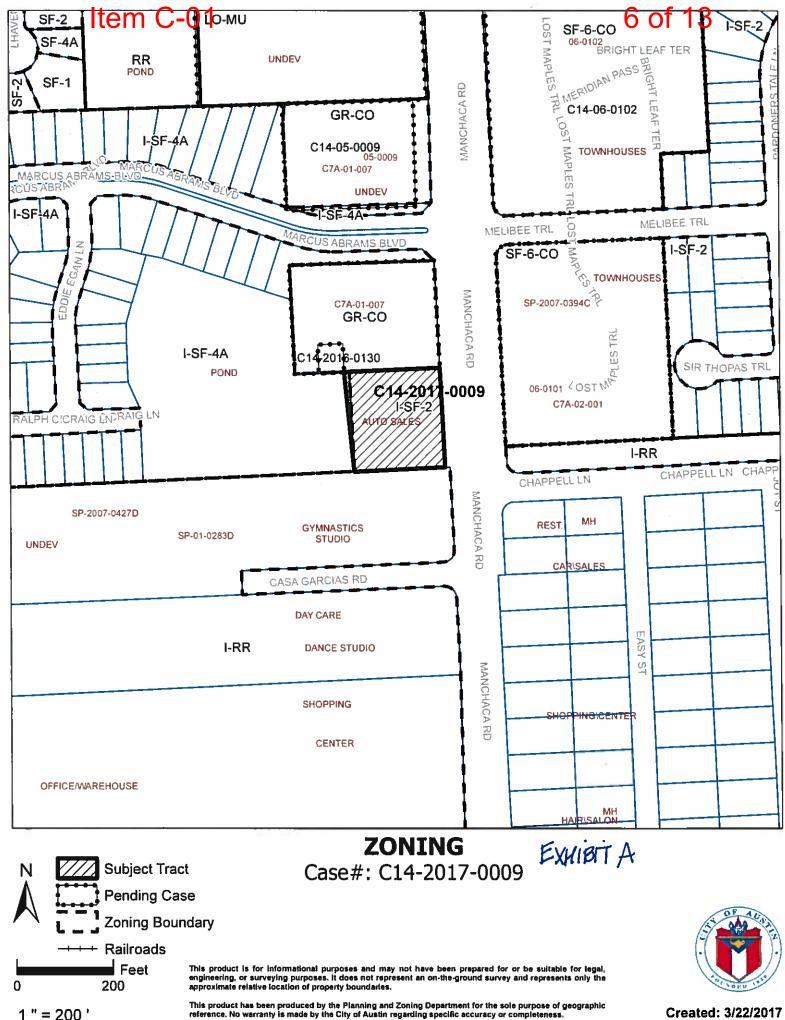
According to the Austin 2014 Bicycle Plan approved by Austin City Council in November, 2014, a Wide Shoulder is recommended for Manchaca Road.

There is a project to reconstruct Manchaca Road to a "5 lane urban roadway" from Ravenscroft Drive to FM 1626 (1.142 miles). The project is anticipated to be ready to let in the Summer-Fall 2018 timeframe (Project No. 2689-01-023).

CITY COUNCIL DATE:May 4, 2017ACTION:ORDINANCE READINGS:1st2nd3rd

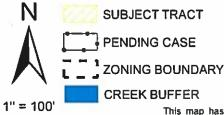
ORDINANCE NUMBER:

<u>CASE MANAGER:</u> Wendy Rhoades e-mail: wendy.rhoades@austintexas.gov **PHONE:** 512-974-7719



This product has been produced by the Planning and Zoning Department for the sole purpose of geographic reference. No warranty is made by the City of Austin regarding specific accuracy or completeness,

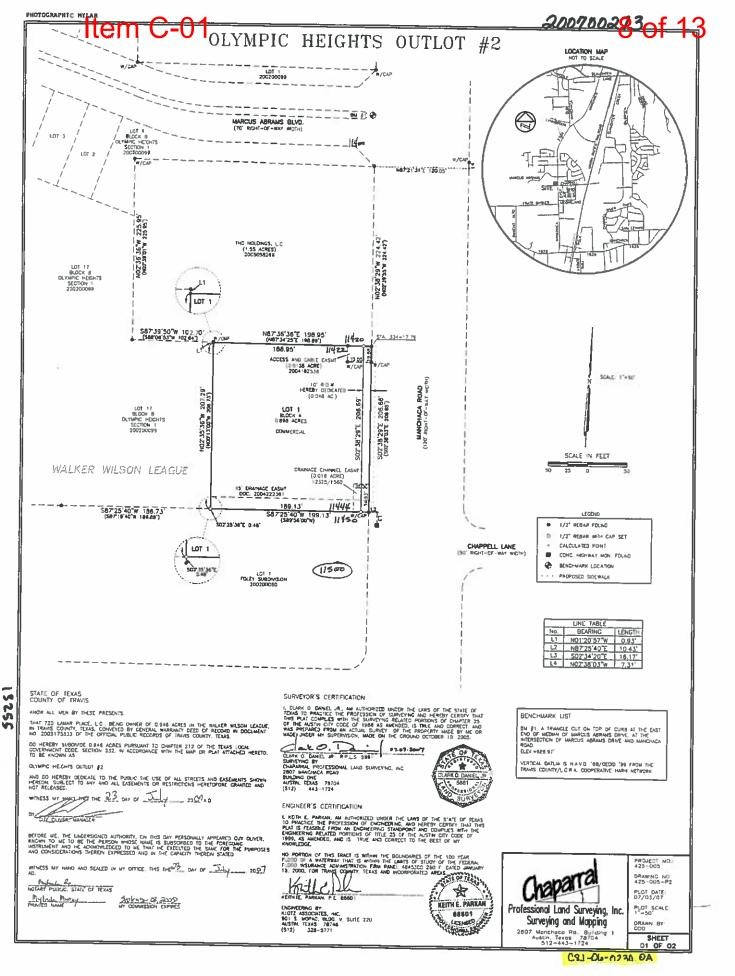




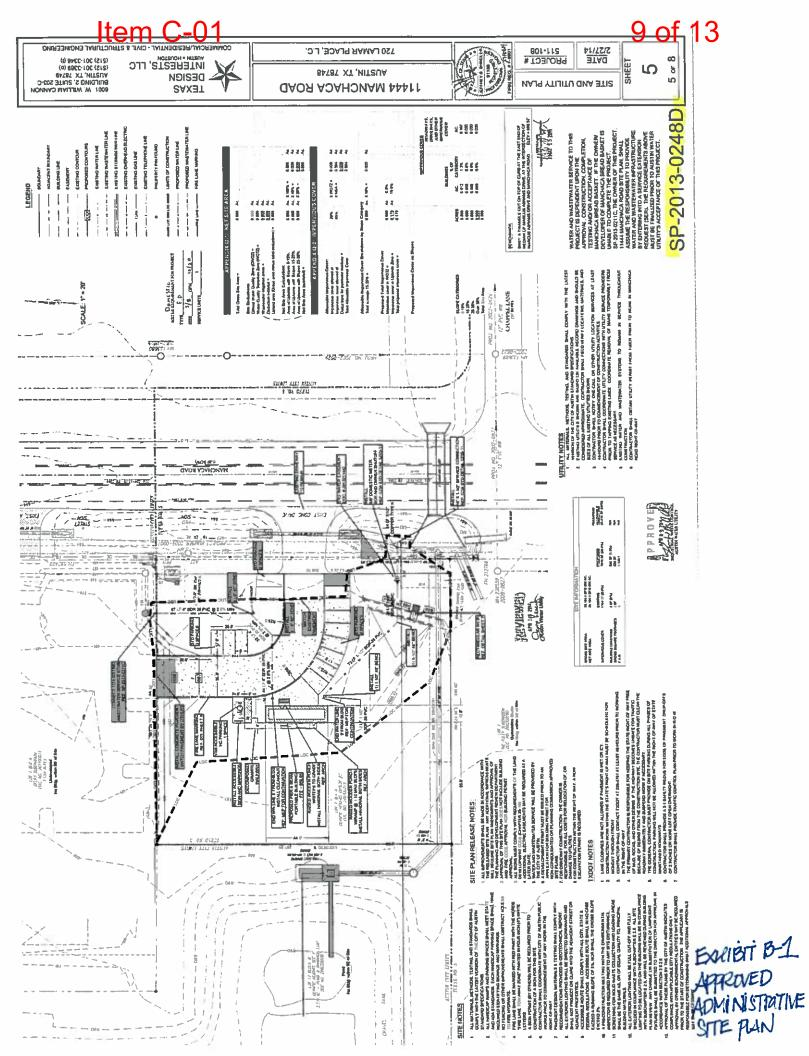
ZONING EXA ZONING CASE#: C14-2017-0009 LOCATION: 11444 MANCHACA RD SUBJECT AREA: ³898 ACRES GRID: D12, E12 MANAGER: WENDY RHOADES

CALOF ADST

This map has been produced by the Communications Technology Management Dept. on behalf of the Planning Development Review Dept. for the sole purpose of geographic reference. No warranty is made by the City of Austin regarding specific accuracy or completeness.



EXMIBIT B RECORDED PLAT



SUMMARY STAFF RECOMMENDATION:

The Staff recommendation is to grant community commercial (GR-CO) combining district zoning. The Conditional Overlay limits the number of daily vehicle trips to 2,000.

BASIS FOR LAND USE RECOMMENDATION (ZONING PRINCIPLES)

1. The proposed zoning should be consistent with the purpose statement of the district sought.

The proposed community commercial (GR) district is intended for office and commercial uses serving neighborhood and community needs, including both unified shopping centers and individually developed commercial sites, and typically requiring locations accessible from major trafficways.

2. The proposed zoning should promote compatibility with adjacent and nearby uses.

Staff believes the rezoning request is appropriate in terms of its location on an arterial roadway and the presence of other commercial uses on this stretch of Manchaca Road. Commercial uses would serve the residences in proximity to this property and there is adequate separation from residential development.

EXISTING CONDITIONS

Site Characteristics

The subject lot is developed with an automotive sales use and there are no significant topographical constraints on the site. There is a grassy drainage swale within the Manchaca Road right-of-way.

Impervious Cover

The maximum impervious cover allowed by the *GR zoning district* is 80%, which is based on the more restrictive *watershed* regulations.

Comprehensive Planning

This zoning case is located on the west side of Manchaca Rd. on a 0.90 acre parcel, which is an auto sales business. The property is not located in a neighborhood planning area. Surrounding land uses includes a gas station and convenience store to the north, a restaurant to the south, a detention pond to the west, and a condominium community to the east. The proposal is to obtain commercial zoning for the existing use, which is auto sales.

Item C-01

C14-2017-0009

Connectivity

The Walkscore is 44/100, meaning some errands may be accomplished on foot. Public sidewalks are not contiguous and are sparsely available along this section of Manchaca Rd. A CapMetro transit stop is not available within walking distance of this property.

Imagine Austin

Based on comparative scale of the site relative to other commercial uses located along this portion of Manchaca Road, and the property not being located within the boundaries of an Imagine Austin Growth Center or along an Activity Corridor, this case falls below the scope of Imagine Austin, which is broad in scope, and consequently the plan is neutral on the proposed zoning.

<u>Drainage</u>

The developer is required to submit a pre and post development drainage analysis at the subdivision and site plan stage of the development process. The City's Land Development Code and Drainage Criteria Manual require that the Applicant demonstrate through engineering analysis that the proposed development will have no identifiable adverse impact on surrounding properties.

Environmental

The site is not located over the Edwards Aquifer Recharge Zone. The site is in the Slaughter Creek Watershed of the Colorado River Basin, which is classified as a Suburban Watershed by Chapter 25-8 of the City's Land Development Code. The site is in the Desired Development Zone.

Under current watershed regulations, development or redevelopment on this site will be subject to the following impervious cover limits:

Development Classification	% of Gross Site Area	% of Gross Site Area with Transfers
Single-Family (minimum lot size 5750 sq. ft.)	50%	60%
Other Single-Family or Duplex	55%	60%
Multifamily	60%	70%
Commercial	80%	90%

According to City of Austin GIS, a Critical Water Quality Zone exists within the project location.

Standard landscaping and tree protection will be required in accordance with LDC 25-2 and 25-8 for all development and/or redevelopment.

No trees are located on this property. At this time, site specific information is unavailable regarding other vegetation, areas of steep slope, or other environmental features such as bluffs, springs, canyon rimrock, caves, sinkholes, and wetlands.

Under current watershed regulations, development or redevelopment requires water quality control with increased capture volume and control of the 2 year storm on site.

<u>Site Plan</u>

FYI: Existing development on this property may not comply with the proposed zoning setbacks and height limitations but may be considered "pre-existing legally non-compliant" [LDC 25-2-961] since the property was legally developed before annexation. Any later changes development may maintain any noncompliant setbacks or heights but may not increase any level of noncompliance.

Any new development is subject to Subchapter E. Design Standards and Mixed Use. Additional comments will be made when the site plan is submitted.

Transportation

A traffic impact analysis was waived for this case because the applicant agreed to limit the intensity and uses for this development. If the zoning is granted, development should be limited through a conditional overlay to less than 2,000 vehicle trips per day [LDC, 25-6-117].

Water / Wastewater

The landowner intends to serve the site with City of Austin water and wastewater utilities. The landowner, at own expense, will be responsible for providing any water and wastewater utility improvements, offsite main extensions, utility relocations and or abandonments required by the land use. The water and wastewater utility plan must be reviewed and approved by Austin Water for compliance with City criteria and suitability for operation and maintenance. Depending on the development plans submitted, water and or wastewater service extension requests may be required. All water and wastewater construction must be inspected by the City of Austin. The landowner must pay the City inspection fee with the utility construction. The landowner must pay the tap and impact fee once the landowner makes an application for a City of Austin water and wastewater utility tap permit.

Item C-01	13 of 13
Written comments must be submitted to the board or commission (or the contact person listed on the notice) before or at a public hearing. Your comments should include the board or commission's name, the scheduled date of the public hearing, and the Case Number and the contact person listed on the notice. Case Number: C14-2017-000 Case Number: C14-2017-000 Case Number: C14-2017-000 Case Number: C14-2017-000 Contact: Wendy Rhoades, 512-974-7719 Public Hearings: April 4, 2017, Zoning and Platting Commission May 4, 2017, City Council May 4, 2017, City Council May 4, 2017, City Council Nor Name (pleare print) Your Name (pleare print) Nor Name (pleare print) Nor Marker (pleare pri	Comments: D WE HAVE TO DEVELOP CENERY STNGLE SQ. TNCH OF ALL LANDIDS WE DON'T NEED MORE PEOPLE LINTR OF MANCHACA CONTAGE PLOCHTAG ADN'T 42017 FMAY 4 2007 UH 2017-0009 - WENDY Khoode UH 2017-0009 - WENDY Khoode UH 2017-0009 - WENDY Khoode If you use this form to comment, it may be returned to: City of Austin Planning & Zoning Department Wendy Rhoades P. O. Box 1088 Austin, TX 78767-8810
TION I and acted upon Commission and their agent(s) are not required to the opportunity to ment or change. the environmental n an application and public input or and public input y Council. If the te and time for a er than 60 days	quired. y grant or deny a intensive zoning intensive zoning evelopment, the combining ts. The MU uses in addition mmercial zoning strict allows the i residential uses f Austin's land

PUBLIC HEARING INFORMATIO

This zoning/rezoning request will be reviewed and acted upo at two public hearings: before the Land Use Commission an the City Council. Although applicants and/or their agent(s) ar expected to attend a public hearing, you are not required to attend. However, if you do attend, you have the opportunity to speak FOR or AGAINST the proposed development or change You may also contact a neighborhood or environmenta organization that has expressed an interest in an application affecting your neighborhood. During its public hearing, the board or commission ma postpone or continue an application's hearing to a later date, c may evaluate the City staff's recommendation and public inpuforwarding its own recommendation to the City Council. If th board or commission announces a specific date and time for postponement or continuation that is not later than 60 day from the announcement, no further notice is required. During its public hearing, the City Council may grant or deny a zoning request, or rezone the land to a less intensive zoning than requested but in no case will it grant a more intensive zoning.

However, in order to allow for mixed use development, the Council may add the MIXED USE (MU) COMBINING DISTRICT to certain commercial districts. The MU Combining District simply allows residential uses in addition to those uses already allowed in the seven commercial zoning districts. As a result, the MU Combining District allows the combination of office, retail, commercial, and residential uses within a single development.

For additional information on the City of Austin's lan development process, visit our website: www.austintexas.gov/planning.