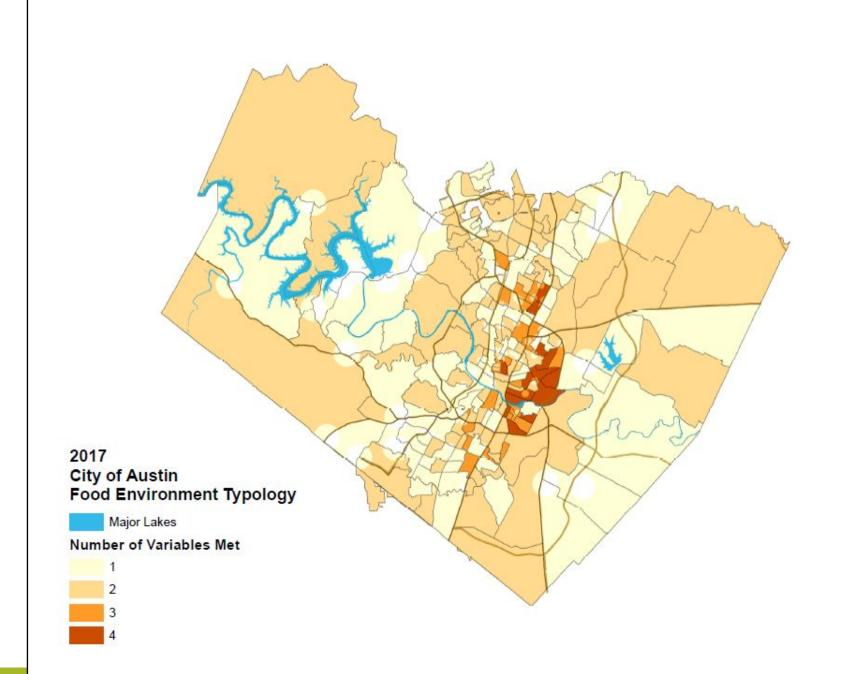
FOOD ENVIRONMENT ANALYSIS UPDATE

Austin / Travis County Food Policy Board Meeting

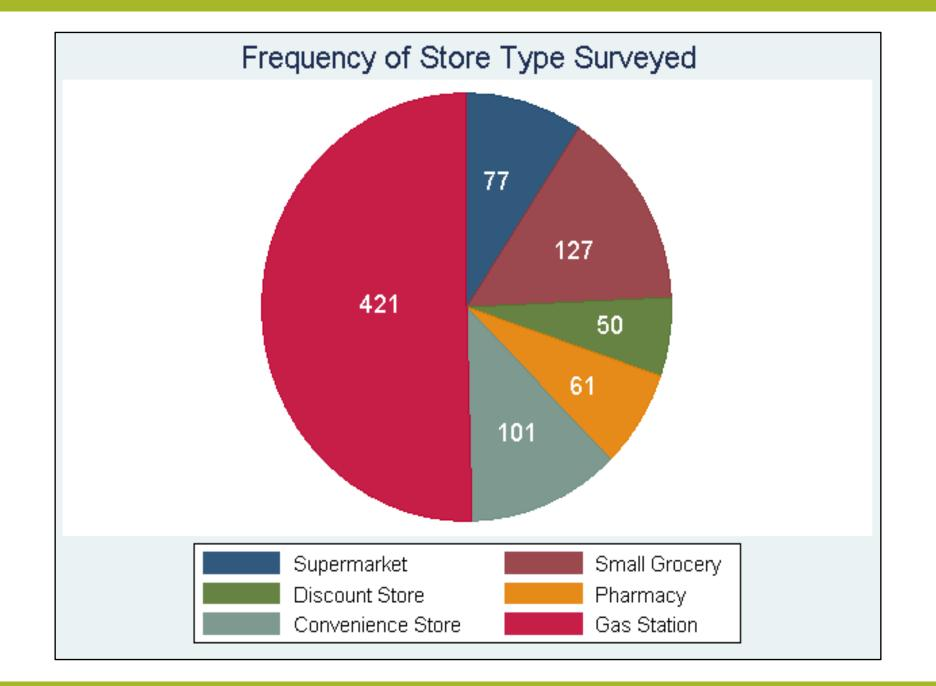
Monday, 6pm – 8pm

June 12, 2017



Number of Stores Surveyed, by Type

- Gas Station 423
- Small Grocery 127
- Convenient Store 101
- Supermarket 77
- Pharmacy 61
- Discount Store 50
- Total = 839



Characteristics of Stores

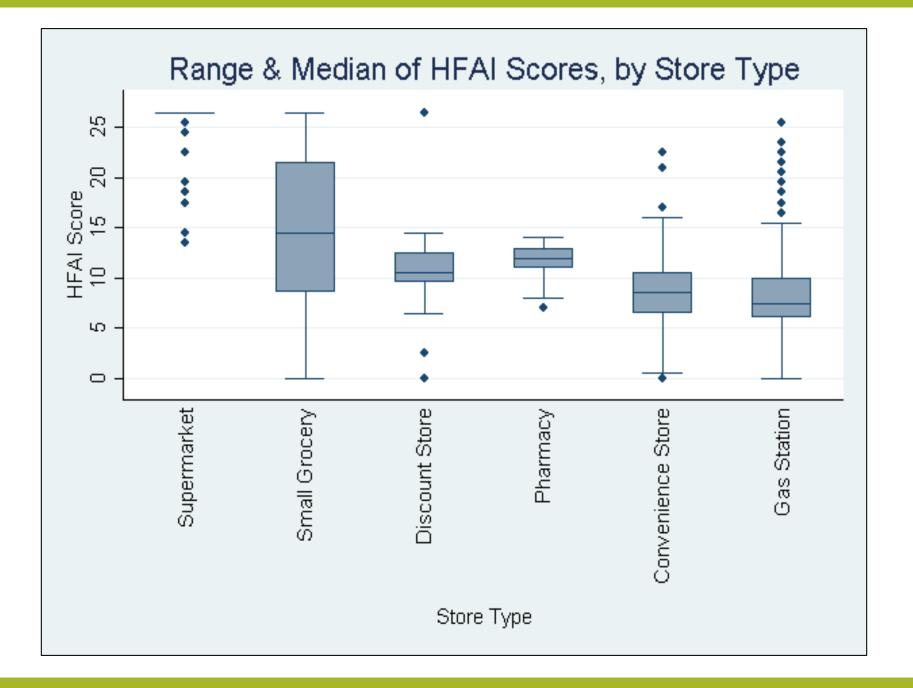
Accept WIC – 77 of 839

- 59 (of 77) supermarkets
- 16 (of 127) small grocery
- o (of 50) discount stores
- o (of 61) pharmacies
- o (of 101) convenience stores
- 2 (of 421) gas stations*
 - *these were larger supermarkets classified as gas station because they had pumps outside.

Accept SNAP – 646 of 839

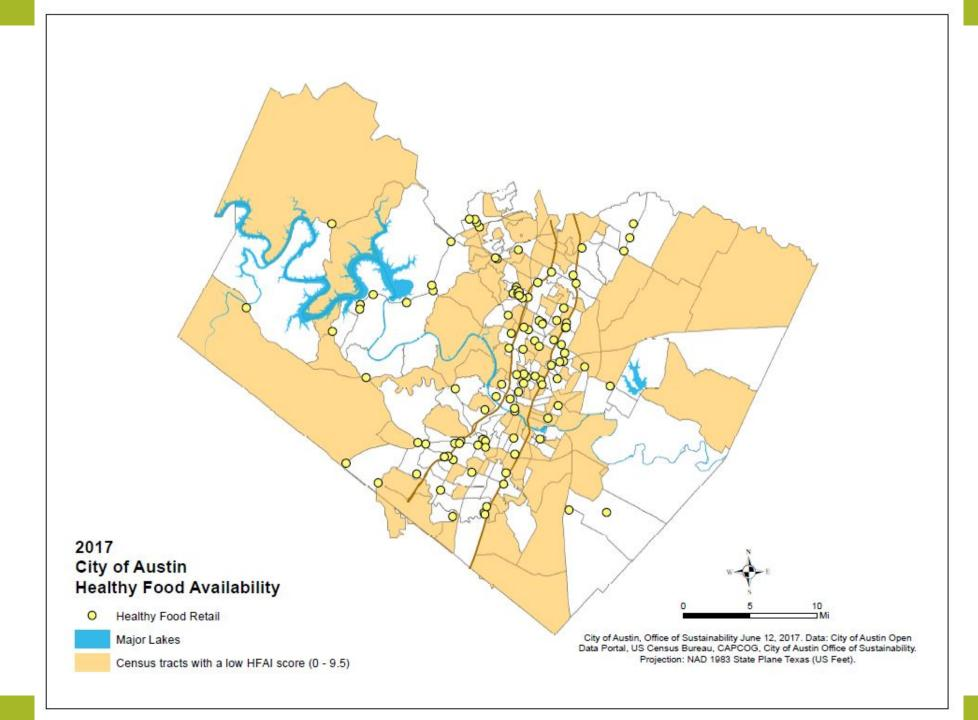
- 76 (of 77) supermarkets
- 89 (of 127) small grocery
- 48 (of 50) discount stores
- 58 (of 61) pharmacies
- 60 (of 101) convenience stores
- 315 (of 423) gas stations

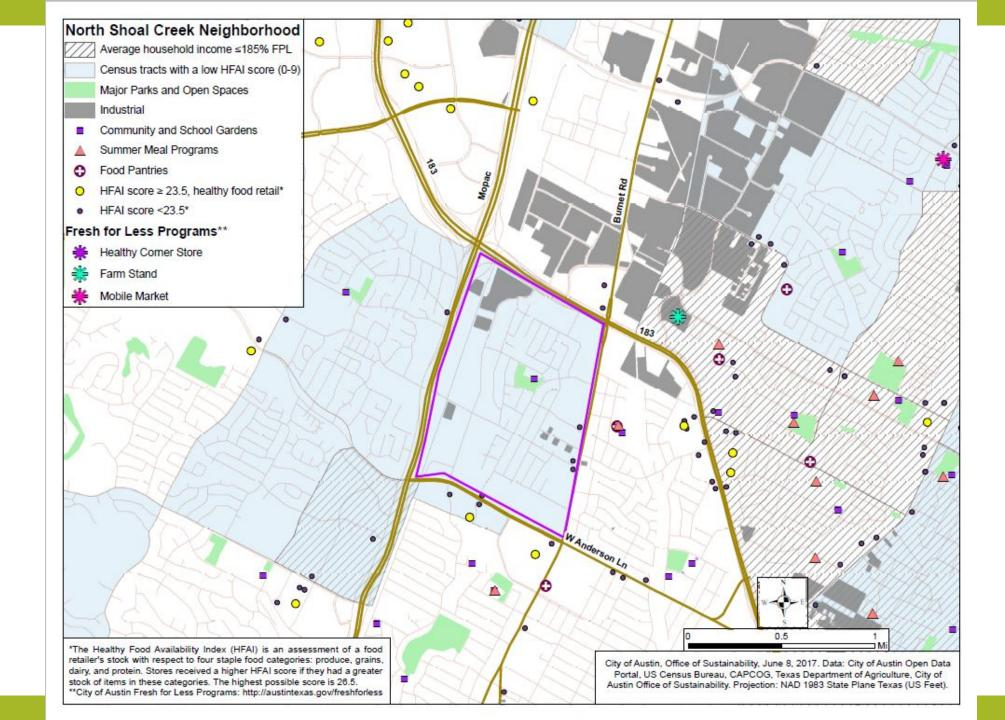




Healthy Food Availability

- 109 stores classified as healthy
 - Score 23.5 or higher on the HFAI index; or,
 - Classified as a Supermarket by our data collectors
- 107 census tracts with average HFAI scores between 0 9.5*
 - *Classified as low for our analysis





Timeline

- Maps to be completed by Sept. 1st, 2017
- Final report to be complete by Dec. 2017
- Consumer Behavior Survey ongoing; preliminary results by July 1st
- Food Pantry Survey ongoing