


Urban Transportation Commission

Sravya Garladenne | April 9, 2019 | Town Lake Center



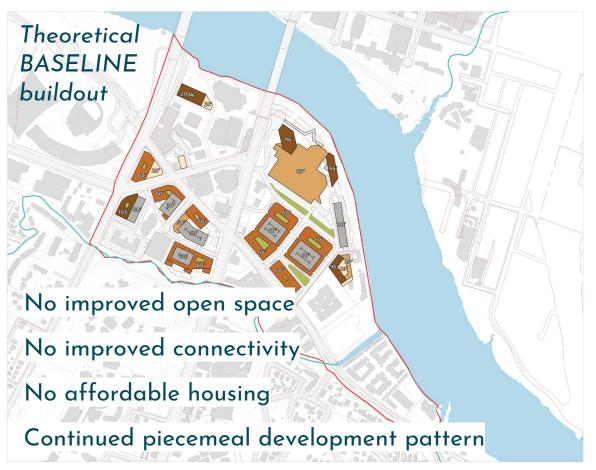
OVERVIEW

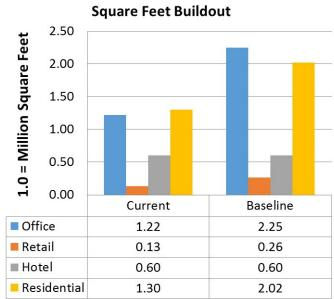
PHYSICAL FRAMEWORK
TRANSPORTATION IN SCW
SCWAB

DISCUSSION



UNDER STATUS QUO





Existing Total **3.2 M sf**

Theoretical Baseline **5.1 M sf**

PLANNING FOR A BETTER FUTURE

University of Texas study

Planning Advisory Board begins study




EPA grant/study

GREENING THE SOUTH CENTRAL WATERFRONT

VISION FRAMEWORK PLAN

Final Plan as Adopted on June 16th, 2016

SOUTH CENTRAL WATERFRONT VISION FRAMEWORK PLAN









- Culmination of a 4 year effort
- Adopted by City
 Council in 2016
- Amendment to Imagine Austin



FRAMEWORK > THREE LEGGED STOOL



Physical Framework

Green Streets,
Pedestrian
Connections & Open
Space for a great
public realm




Financial Framework

Capture, Strategic
Capital Investments
and Bonus
Entitlements to fund
public realm and
affordable housing.



City Leadership

Public-Private
Partnerships and
Leverage City Assets
in order to achieve
community goals



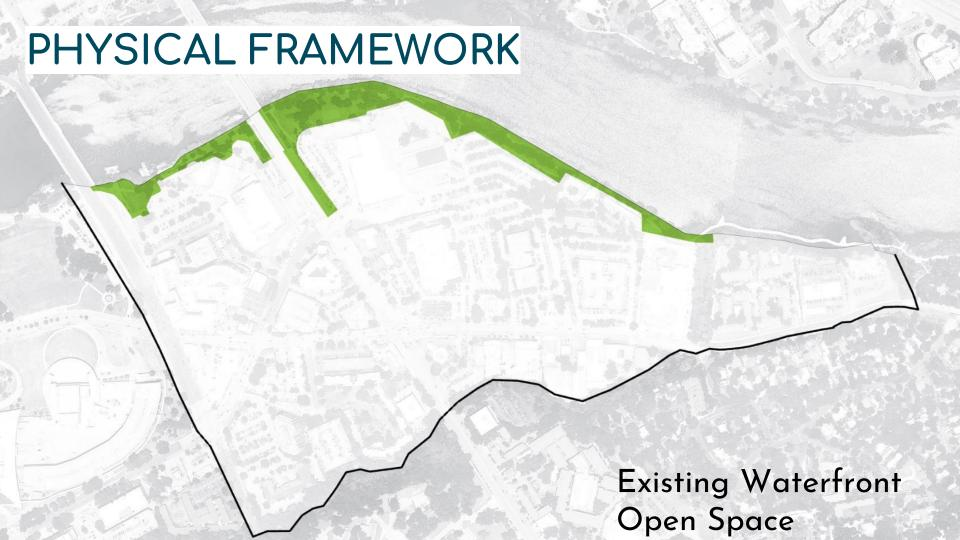
OVERVIEW

PHYSICAL FRAMEWORK

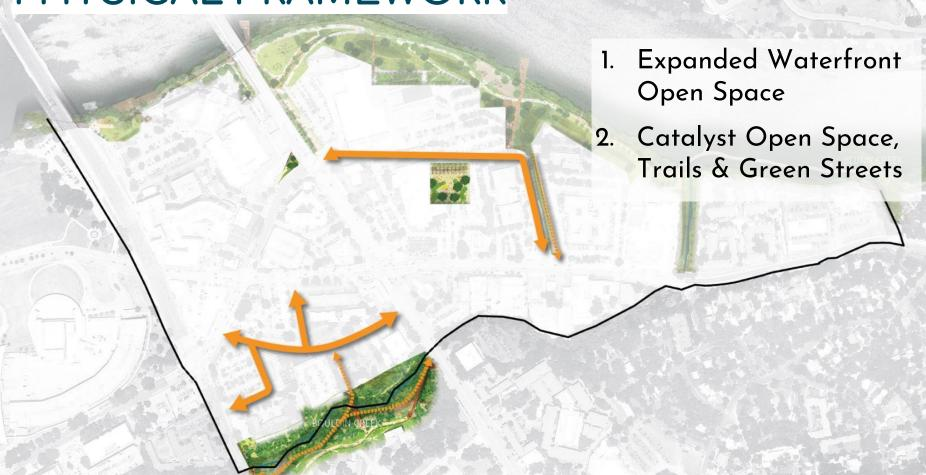
TRANSPORTATION IN SCW

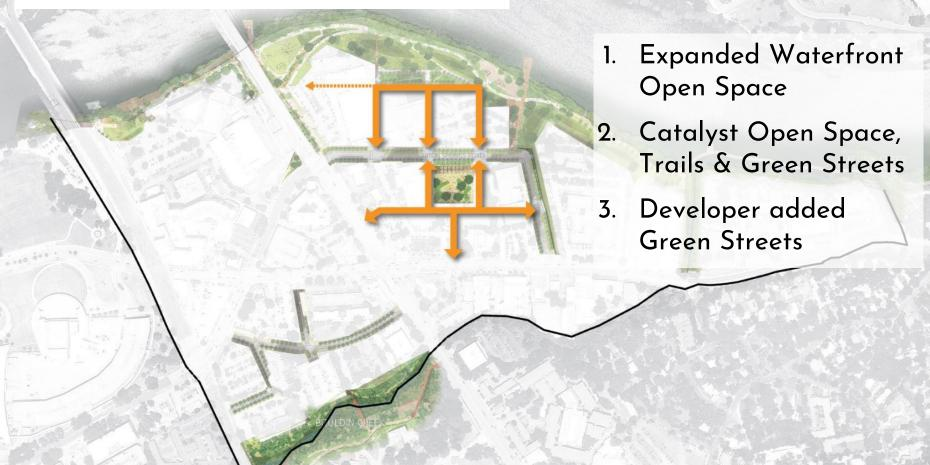
SCWAB

DISCUSSION



PHYSICAL FRAMEWORK **Expanded Waterfront** Open Space **BLUNN CREEK**



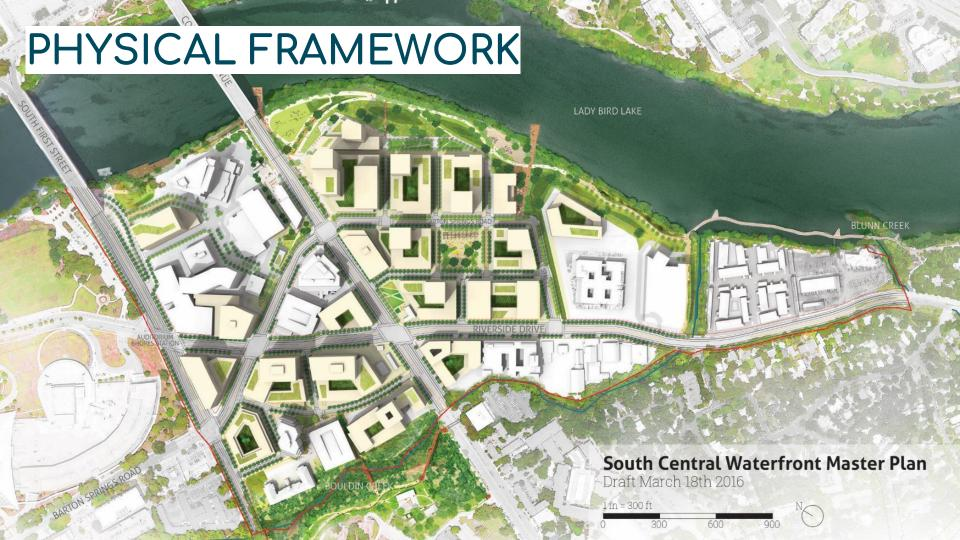





- Expanded Waterfront Open Space
- Catalyst Open Space, Trails & Green Streets
- Developer added Green Streets
- 4. Existing Roadway Improvements



- Expanded Waterfront Open Space
- Catalyst Open Space,
 Trails & Green Streets
- Developer added Green Streets
- 4. Existing Roadway Improvements
- Public Realm Framework for development





OVERVIEW

PHYSICAL FRAMEWORK

TRANSPORTATION IN SCW

SCWAB

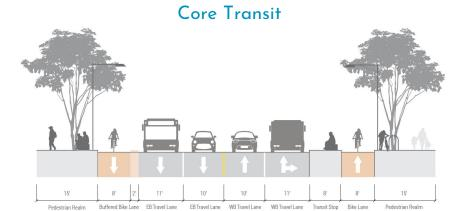
DISCUSSION

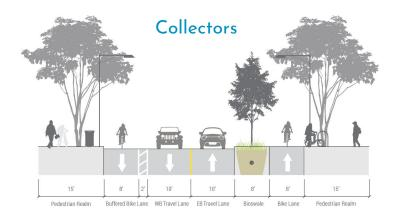
STREET HIERARCHY

Mobility Connections + Walkability + Public Space + Density

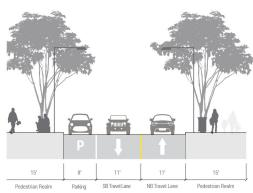


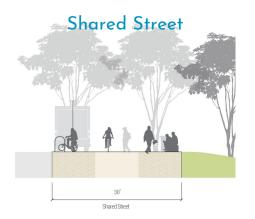
STREET HIERARCHY





Local Streets





COMPLETE STREETS

Transit Rich Now - High Capacity Transit in the future

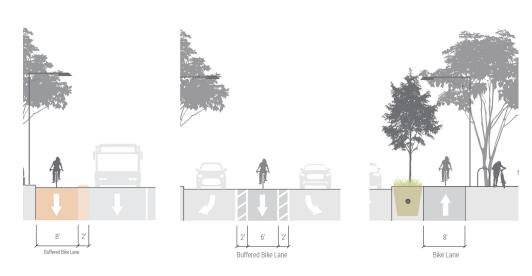


COMPLETE STREETS

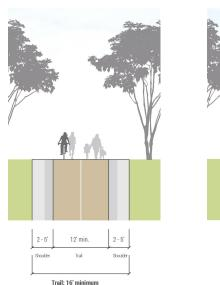
Transportation Framework for balancing needs of all users

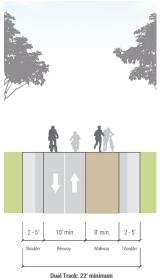


Pedestrian Realm



Bicycle & Trail Facilities





SCW REGULATING PLAN > TDM

Goal:

Reduce SOV trip rates by at least 40%



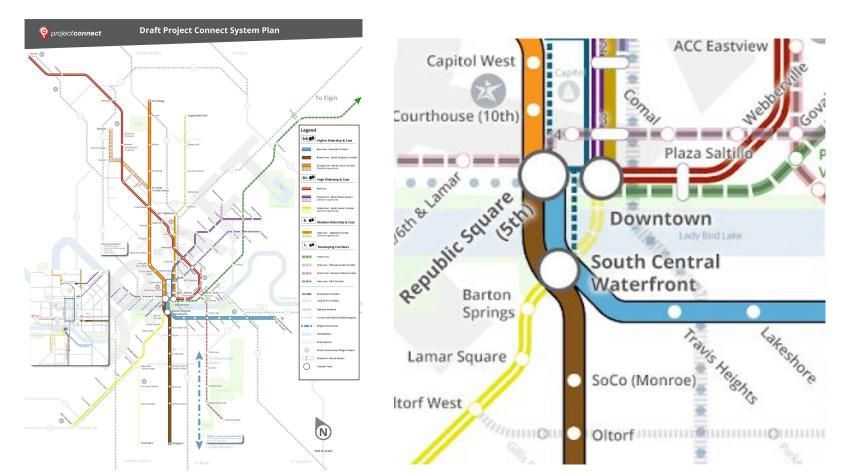










COORDINATION WITH PROJECT CONNECT



CONGRESS AVE URBAN DESIGN INITIATIVE





OVERVIEW

PHYSICAL FRAMEWORK

TRANSPORTATION IN SCW

SCWAB

DISCUSSION

SCWAB DUTIES & MEETINGS

The South Central Waterfront Advisory Board was established by Council Ordinance and has been in place since July 2017

- Provide Advice to City
 Council on Plan
 Implementation
- Provide Continuity and Communication among stakeholders and advocates

- 3rd Monday of every month
- 6 8 PM
- City Hall

CURRENT BOARD COMPOSITION

VOTING MEMBERS



Member of Design Commission



Member Nominated by The Trail Foundation



EX-OFFICIOS

Austin Transportation
Dept



Member of Planning Commission



Former Member of WPAB



Office of Real Estate
Services



Member of Environment Commission



Bouldin Creek NA Representative



Capital Contracting
Office



Member of Parks and Recreation Board



South River City Citizens NA Rep.



NHCD



Member Nominated by CDC



Downtown Austin Alliance

PROPOSED BOARD COMPOSITION

VOTING MEMBERS



Member of Design Commission



Member Nominated by Trail Foundation



Member of Urban Transportation Commission



Member of Planning Commission



Former Member of WPAB



Nomination by HIRC



Member of Environment Commission



Bouldin Creek NA Representative




Member of Parks and Recreation Board



South River City Citizens NA Rep.



Member of CDC



OVERVIEW
PHYSICAL FRAMEWORK
TRANSPORTATION IN SCW

DISCUSSION

SCWAB

DISCUSSION AND POSSIBLE ACTION

The SCWAB requests the Urban Transportation Commission to endorse their proposal to modify the SCWAB membership ordinance to include a member from the Urban Transportation Commission.

THANK YOU!