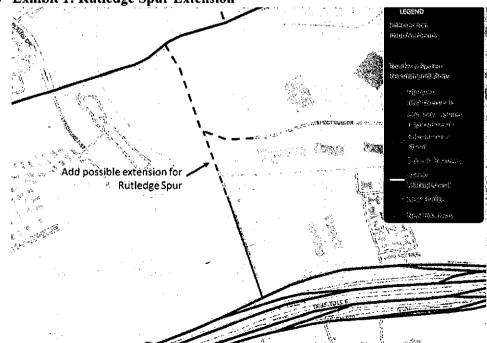
MOTION SHEET #1

I move to amend the Street Network Table, Street Network Map, and the Roadway Capacity Projects Map in Appendix C to accomplish the following:

1) Add the Rutledge Spur Extension

- a) Street Network Table:
 - i) Name = Rutledge Spur
 - ii) Segment Limits = Lakeline Mall Dr to Spectrum Dr
 - iii) Type = Local Mobility
 - iv) Improvement = New Roadway
 - v) Existing Cross Section = DNE
 - vi) Existing Number of Lanes = 0
 - vii) Future Cross Section = 2U
 - viii) Future Number of Lanes = 2
 - ix) Roadway Description = 2 travel lanes
 - x) Existing Bicycle Facility = NA
 - xi) Future Bicycle Facility = NA
 - xii) Bicycle Description = all ages and abilities bicycle facilities
 - xiii) Pedestrian Description = NA
 - xiv) Project Description = The improvements include constructing a new roadway with all ages and abilities bicycle facilities and sidewalks.
 - xv) Mean ROW = 0
 - xvi) Median ROW = 0
 - xvii) Minimum ROW = 0
 - xviii) Maximum ROW = 0
 - xix) Required ROW = 78
 - xx) ROW Remarks = Future Road. ROW assumed to be acquired for Ideal cross section


b) Exhibit 1: Rutledge Spur Extension



2) Add a RM 2222 to Four Points Dr Connector

- a) Street Network Table:
 - i) Name = RM 2222 to Four Points Dr Connector
 - ii) Segment Limits = RM 2222 to Four Points Dr
 - iii) Type = Corridor Mobility
 - iv) Improvement = New Roadway
 - v) Existing Cross Section = DNE
 - vi) Existing Number of Lanes = 0
 - vii) Future Cross Section = 4D
 - viii) Future Number of Lanes = 4
 - ix) Roadway Description = 4 travel lanes with raised median
 - x) Existing Bicycle Facility = NA
 - xi) Future Bicycle Facility = NA
 - xii) Bicycle Description = all ages and abilities bicycle facilities
 - xiii) Pedestrian Description = NA
 - xiv) **Project Description** = The improvements include constructing a new roadway with all ages and abilities bicycle facilities and sidewalks.
 - xv) Mean ROW = 0
 - xvi) Median ROW = 0
 - xvii) Minimum ROW = 0
 - xviii) Maximum ROW = 0
 - xix) Required ROW = 120
 - xx) ROW Remarks = Future Road. ROW assumed to be acquired for Ideal cross section.

b) Exhibit 2: RM 2222 to Four Points Dr Connector



3) Add a Pond Woods Rd to Pond Springs Rd Connector

- a) Street Network Table:
 - i) Name = Pond Woods Rd to Pond Springs Rd Connector
 - ii) Segment Limits = Pond Woods Rd to Pond Springs Rd
 - iii) Type = Local Mobility
 - iv) Improvement = New Roadway
 - v) Existing Cross Section = DNE
 - vi) Existing Number of Lanes = 0
 - vii) Future Cross Section = 2U
 - viii) Future Number of Lanes = 2
 - ix) Roadway Description = 2 travel lanes
 - x) Existing Bicycle Facility = NA
 - xi) Future Bicycle Facility = NA
 - xii) Bicycle Description = all ages and abilities bicycle facilities
 - xiii) Pedestrian Description = NA
 - xiv) **Project Description** = The improvements include constructing a new roadway with all ages and abilities bicycle facilities and sidewalks.
 - xv) Mean ROW = 0
 - xvi) Median ROW = 0
 - xvii) Minimum ROW = 0
 - xviii) Maximum ROW = 0
 - xix) Required ROW = 78
 - **ROW Remarks** = Future Road. ROW assumed to be acquired for Ideal cross section.

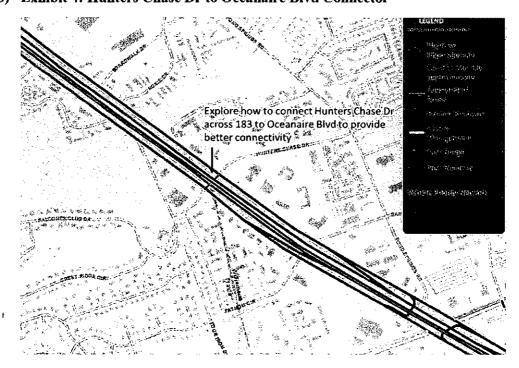
b) Exhibit 3: Pond Woods Rd to Pond Springs Rd Connector



4) Add a Hunters Chase Dr to Oceanaire Blvd Connector

- a) Street Network Table:
 - i) Name = Hunters Chase Dr to Oceanaire Blvd Connector
 - ii) Segment Limits = Hunters Chase Dr to Oceanaire Blvd
 - iii) Type = Corridor Mobility
 - iv) Improvement = New Roadway
 - v) Existing Cross Section = DNE
 - vi) Existing Number of Lanes = 0
 - vii) Future Cross Section = 4D
 - viii) Future Number of Lanes = 4
 - ix) Roadway Description = 4 travel lanes with raised median
 - x) Existing Bicycle Facility = NA
 - xi) Future Bicycle Facility = NA
 - xii) Bicycle Description = all ages and abilities bicycle facilities
 - xiii) Pedestrian Description = NA
 - xiv) **Project Description** = The improvements include constructing a new roadway with all ages and abilities bicycle facilities and sidewalks.
 - xv) Mean ROW = 0
 - xvi) Median ROW = 0
 - xvii) Minimum ROW = 0
 - xviii) Maximum ROW = 0
 - xix) Required ROW = 0
 - **ROW Remarks** = Future Road. ROW assumed to be acquired for Ideal cross section.

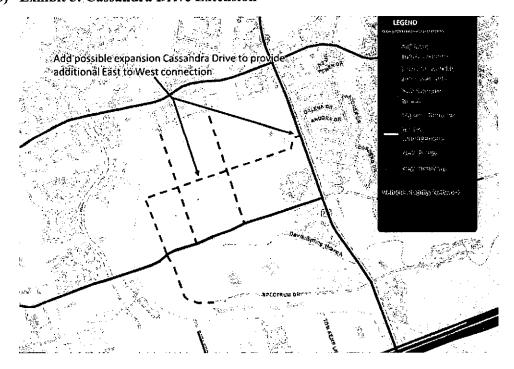
b) Exhibit 4: Hunters Chase Dr to Oceanaire Blvd Connector



5) Add the Cassandra Drive Extension

- a) Street Network Table:
 - i) Name = Cassandra Drive Extension
 - ii) Segment Limits = W Parmer Ln to Red Line tracts and down to Spectrum Dr
 - iii) Type = Local Mobility
 - iv) Improvement = New Roadway
 - v) Existing Cross Section = DNE
 - vi) Existing Number of Lanes = 0
 - vii) Future Cross Section = 2U
 - viii) Future Number of Lanes = 2
 - ix) Roadway Description = 2 travel lanes
 - x) Existing Bicycle Facility = NA
 - xi) Future Bicycle Facility = NA
 - xii) Bicycle Description = all ages and abilities bicycle facilities
 - xiii) Pedestrian Description = NA
 - xiv) **Project Description** = The improvements include constructing a new roadway with all ages and abilities bicycle facilities and sidewalks.
 - xv) Mean ROW = 0
 - xvi) Median ROW = 0
 - xvii) Minimum ROW = 0
 - xviii) Maximum ROW = 0
 - xix) Required ROW = 78
 - **ROW Remarks** = Future Road. ROW assumed to be acquired for Ideal cross section.

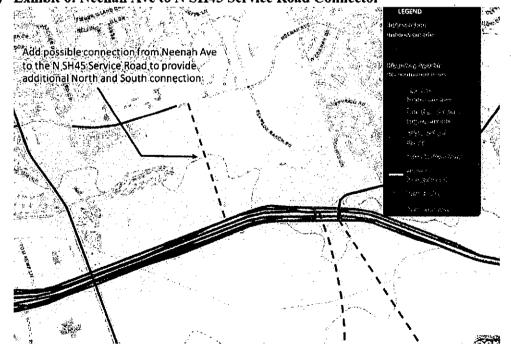
b) Exhibit 5: Cassandra Drive Extension



6) Add a Neenah Ave to N SH45 Service Road Connector

- a) Street Network Table:
 - i) Name = Neenah Ave to N SH45 Service Road Connector
 - ii) Segment Limits = Neenah Ave to N SH45 Service Road
 - iii) Type = Corridor Mobility
 - iv) Improvement = New Roadway
 - v) Existing Cross Section = DNE
 - vi) Existing Number of Lanes = 0
 - vii) Future Cross Section = 4D
 - viii) Future Number of Lanes = 4
 - ix) Roadway Description = 4 travel lanes with raised median
 - x) Existing Bicycle Facility = NA
 - xi) Future Bicycle Facility = NA
 - xii) Bicycle Description = all ages and abilities bicycle facilities
 - xiii) Pedestrian Description = NA
 - xiv) **Project Description** = The improvements include constructing a new roadway with all ages and abilities bicycle facilities and sidewalks.
 - xv) Mean ROW = 0
 - xvi) Median ROW = 0
 - xvii) Minimum ROW = 0
 - xviii) Maximum ROW = 0
 - xix) Required ROW = 120
 - **ROW Remarks** = Future Road. ROW assumed to be acquired for Ideal cross section.

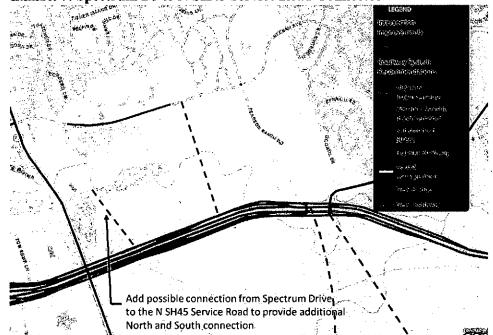




7) Add a Spectrum Dr to N SH45 Service Road Connector

- a) Street Network Table:
 - i) Name = Spectrum Dr to N SH45 Service Road Connector
 - ii) Segment Limits = Spectrum Dr to N SH45 Service Road
 - iii) Type = Local Mobility
 - iv) Improvement = New Roadway
 - v) Existing Cross Section = DNE
 - vi) Existing Number of Lanes = 0
 - vii) Future Cross Section = 2U
 - viii) Future Number of Lanes = 2
 - ix) Roadway Description = 2 travel lanes
 - x) Existing Bicycle Facility = NA
 - xi) Future Bicycle Facility = NA
 - xii) Bicycle Description = all ages and abilities bicycle facilities
 - xiii) Pedestrian Description = NA
 - xiv) **Project Description** = The improvements include constructing a new roadway with all ages and abilities bicycle facilities and sidewalks.
 - xv) Mean ROW = 0
 - xvi) Median ROW = 0
 - xvii) Minimum ROW = 0
 - xviii) Maximum ROW = 0
 - xix) Required ROW = 78
 - **ROW Remarks** = Future Road. ROW assumed to be acquired for Ideal cross section.

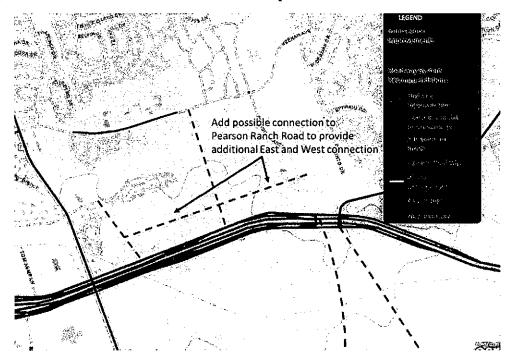
b) Exhibit 7: Spectrum Dr to N SH45 Service Road Connector



8) Add a Pearson Ranch Rd to the new Spectrum Dr/N SH45 Service Road Connector

- a) Street Network Table:
 - i) Name = Pearson Ranch Rd to the new Spectrum Dr/N SH45 Service Road Connector
 - ii) Segment Limits = Pearson Ranch Rd to the new Spectrum Dr/N SH45 Service Road Connector
 - iii) **Type** = Corridor Mobility
 - iv) Improvement = New Roadway
 - v) Existing Cross Section = DNE
 - vi) Existing Number of Lanes = 0
 - vii) Future Cross Section = 4D
 - viii) Future Number of Lanes = 4
 - ix) Roadway Description = 4 travel lanes with raised median
 - x) Existing Bicycle Facility = NA
 - xi) Future Bicycle Facility = NA
 - xii) Bicycle Description = all ages and abilities bicycle facilities
 - xiii) Pedestrian Description = NA
 - xiv) **Project Description** = The improvements include constructing a new roadway with all ages and abilities bicycle facilities and sidewalks.
 - xv) Mean ROW = 0
 - xvi) Median ROW = 0
 - xvii) Minimum ROW = 0
 - xviii) Maximum ROW = 0
 - xix) Required ROW = 120
 - **ROW Remarks** = Future Road. ROW assumed to be acquired for Ideal cross section.

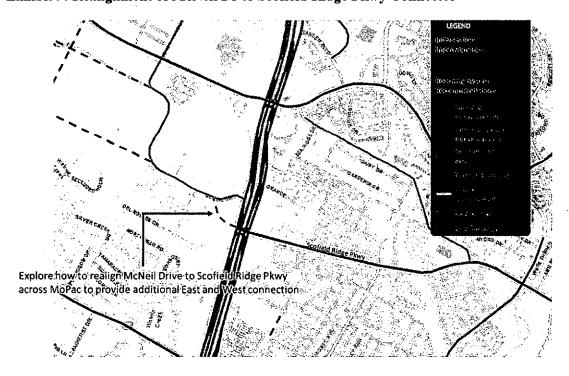
b) Exhibit 8: Pearson Ranch Rd to the new Spectrum Dr/N SH45 Service Road Connector



9) Add a Realignment of McNeil Dr to Scofield Ridge Pkwy

- a) Street Network Table:
 - i) Name = Realignment of McNeil Dr to Scofield Ridge Pkwy Connector
 - ii) Segment Limits = McNeil Dr to Scofield Ridge Pkwy
 - iii) Type = Corridor Mobility
 - iv) Improvement = New Roadway
 - v) Existing Cross Section = DNE
 - vi) Existing Number of Lanes = 0
 - vii) Future Cross Section = 4D
 - viii) Future Number of Lanes = 4
 - ix) Roadway Description = 4 travel lanes with raised median
 - x) Existing Bicycle Facility = NA
 - xi) Future Bicycle Facility = NA
 - xii) Bicycle Description = all ages and abilities bicycle facilities
 - xiii) Pedestrian Description = NA
 - xiv) **Project Description** = The improvements include constructing a new roadway with all ages and abilities bicycle facilities and sidewalks.
 - xv) Mean ROW = 0
 - xvi) Median ROW = 0
 - xvii) Minimum ROW = 0
 - xviii) Maximum ROW = 0
 - xix) Required ROW = 120
 - **ROW Remarks** = Future Road. ROW assumed to be acquired for Ideal cross section.

b) Exhibit 9: Realignment of McNeil Dr to Scofield Ridge Pkwy Connector



10) Amend Mc Neil Dr: Substandard Street to an Expand Roadway

- a) Street Network Table:
 - i) Name = Mc Neil Dr
 - ii) Segment Limits = Robinson Ranch Rd to new realignment of McNeil Dr
 - iii) Type = Local Mobility Corridor Mobility
 - iv) Improvement = Substandard Street Expand roadway
 - v) Existing Cross Section = 2U-N
 - vi) Existing Number of Lanes = 2
 - vii) Future Cross Section = 2U 4D
 - viii) Future Number of Lanes = 24
 - ix) Roadway Description = 2 travel lanes 4 travel lanes with raised median
 - x) Existing Bicycle Facility = NA
 - xi) Future Bicycle Facility = NA
 - xii) Bicycle Description = all ages and abilities bicycle facilities
 - xiii) Pedestrian Description = NA
 - xiv) **Project Description** = The improvements include expanding the roadway with all ages and abilities bicycle facilities and sidewalks.
 - xv) Mean ROW = Various
 - xvi) Median ROW = Various
 - xvii) Minimum ROW = Various
 - xviii) Maximum ROW = Various
 - xix) Required ROW = $\frac{78}{120}$
 - **ROW Remarks** = Future Road. ROW assumed to be acquired for Ideal cross section.

b) Exhibit 10: Mc Neil Dr: Substandard Street to an Expand Roadway

