## SECOND / THIRD READINGS SUMMARY SHEET

<u>CASE</u>: C14-2019-0155 – 4011 Convict Hill Road

DISTRICT: 8

ADDRESS: 4011 Convict Hill Road

PROPERTY OWNER: Devch, L.P. (Rick Anderson)

AGENT: LOC Consultants (Sergio Lozano)

CASE MANAGER: Wendy Rhoades (512-974-7719, wendy.rhoades@austintexas.gov)

<u>REQUEST</u>:Approve Second and Third ReadingsFrom single family residence – standard lot (SF-2)To townhouse and condominium residence – conditional overlay(SF-6-CO), with conditions

## <u>PREVIOUS CITY COUNCIL ACTION</u>: April 9, 2020:

March 12, 2020: APPROVED SF-6-CO DISTRICT ZONING, WITH THE CONDITIONAL OVERLAY FOR A MAXIMUM OF 15 UNITS AND CONDITIONS OF RIGHT-OF-WAY DEDICATION ON CONVICT HILL ROAD, AS THE ZONING AND PLATTING COMMISSION RECOMMENDED, ON FIRST READING. VOTE: 8-1. COUNCIL MEMBER FLANNIGAN VOTED NAY. MAYOR ADLER AND COUNCIL MEMBER HARPER-MADISON WERE OFF THE DAIS.

#### ORDINANCE NUMBER:

#### ISSUES:

The ordinance and Street Deed reflect Council action taken on First Reading.

#### ZONING CHANGE REVIEW SHEET

<u>CASE:</u> C14-2019-0155 – 4011 Con	nvict Hill Rezoning	DISTRICT: 8
ZONING FROM: SF-2		<u>TO:</u> SF-6
ADDRESS: 4011 Convict Hill Roa	ıd	SITE AREA: 2.986 acres
PROPERTY OWNER: Devch, L.P (Rick	Anderson)	AGENT: LOC Consultants (Sergio Lozano, P.E.)

CASE MANAGER: Wendy Rhoades (512-974-7719, wendy.rhoades@austintexas.gov)

#### STAFF RECOMMENDATION:

The Staff recommendation is to grant urban family residence (SF-5) district zoning.

If the rezoning request is granted, it is recommended that 39 feet of right-of-way from the existing centerline should be dedicated for Convict Hill Road according to the Transportation Plan prior to Third Reading of the ordinance at City Council [LDC 25-6-51 and 25-6-55]. For a summary of the basis of Staff's recommendation, see page 2.

## ZONING AND PLATTING COMMISSION ACTION / RECOMMENDATION: February 4, 2020: APPROVED SF-6-CO DISTRICT ZONING WITH THE CONDITIONAL OVERLAY FOR A MAXIMUM OF 15 UNITS AND CONDITIONS OF RIGHT-OF-WAY DEDICATION ON CONVICT HILL ROAD [T. BRAY; H. SMITH – 2<sup>ND</sup>] (8-1) D. KING – NAY; J. KIOLBASSA – ABSENT; 1 VACANCY ON THE COMMISSION

<u>CITY COUNCIL ACTION:</u> April 9, 2020:

March 12, 2020: APPROVED SF-6-CO DISTRICT ZONINGWITH CONDITIONS OF RIGHT-OF-WAY DEDICATION ON CONVICT HILL ROAD AS THE ZONING AND PLATTING COMMISSION, ON FIRST READING. VOTE: 8-1, COUNCIL MEMBER FLANNIGAN VOTED NAY. MAYOR ADLER AND COUNCIL MEMBER HARPER-MADISON WERE OFF THE DAIS.

#### **ORDINANCE NUMBER:**

#### **ISSUES:**

The Applicant is in agreement with City Council action taken on First Reading.

# CASE MANAGER COMMENTS:

The subject rezoning area is a 2.986 acre tract that contains a vacant religious assembly use and is zoned single family residence – standard lot (SF-2) district. The tract is situated on the south side of Convict Hill Road. There is one single family residence and a single family residential subdivision to the east and west (SF-2), a single family residential subdivision to the south, and a fitness center and single family residential subdivision to the north (PUD; SF-3). *Please refer to Exhibits A and A-1 – Zoning Map and Aerial Exhibit.* 

The Applicant proposes to rezone the property to the townhouse and condominium residence (SF-6) district and construct 15 stand-alone condominium units. The Applicant's conceptual site plan provided as *Exhibit C*, shows access to the condominiums from a single driveway and the development would be located closer to Convict Hill Road. This may be due to the property's location over the Edwards Aquifer Recharge Zone and impervious cover limit of 15 percent. The conceptual site plan also shows that except for a detention pond, the rear (south) one-half of the property would remain undeveloped.

# **BASIS FOR RECOMMENDATION**

1. The proposed zoning should be consistent with the purpose statement of the district sought.

*Applicant request:* The townhouse and condominium residence (SF-6) district is intended as an area for moderate density single family, duplex, two-family, townhouse and condominium use. The Applicant intends to develop the property with a condominium project consisting of stand-alone condominium units per structure.

*Staff recommendation:* The urban family residence (SF-5) district is the designation for a moderate density single-family residence on a lot that is a minimum of 5,750 square feet. A duplex, two-family, townhouse or condominium residential use is permitted in an SF-5 district under development standards that maintain single family characteristics. An SF-5 district designation may be applied to a use in an existing family residential neighborhood in a centrally located area of the City. An SF-5 district may be used as a transition between a single family and multifamily residential use or to facilitate the implementation of City affordable housing programs. As information, the SF-5 district requires location on a collector street and the maximum number of units allowed on an SF-5 zoned site is 10 (LDC Section 25-2-776 (D) (*Condominium Residential Use*)).

2. Zoning changes should promote compatibility with adjacent and nearby uses.

Based on the property's approximate location mid-block on a collector street, and surrounding SF-2 zoning and uses, Staff recommends SF-5 zoning. The size of the property allows for the property to be developed with additional units and a housing type that is still compatible with the surrounding area that is predominantly developed with single family residences.

## EXISTING ZONING AND LAND USES:

	ZONING	LAND USES
Site	SF-2	Religious assembly (vacant)
North	PUD; SF-3	Personal improvement services; Undeveloped; Single family
		residences in the Bannockburn subdivision
South	SF-2	Single family residences in the West Branch subdivision
East	SF-2	Single family residence; Single family residences in the West
		Branch subdivision
West	SF-2	Single family residence; Single family residences in the Sunset
		Addition subdivision

AREA STUDY: Not Applicable

TIA: Is not required

WATERSHED: Williamson Creek – Barton Springs Zone (Recharge Zone)

CAPITOL VIEW CORRIDOR: No

HILL COUNTRY ROADWAY: No

## SCHOOLS:

Boone Elementary School Covington Middle School Crockett High School

## NEIGHBORHOOD ORGANIZATIONS:

- 298 Oak Hill Association of Neighborhoods (OHAN)
- 384 Save Barton Creek Association 627 Onion Creek Homeowners Association
- 742 Austin Independent School District 943 Save Our Springs Alliance
- 947 Deer Park Owners Association, Inc. 967 Circle C Neighborhood Association
- 1059 Maple Run Wheeler Creek Woodstone Village
- 1228 Sierra Club, Austin Regional Group
- 1363 SEL Texas
- 1528 Bike Austin

- 1424 Preservation Austin
- 1530 Friends of Austin Neighborhoods

1343 – Oak Hill Trails Association

- 1531 South Austin Neighborhood Alliance (SANA) 1550 – Homeless Neighborhood Association
  - 1559 Palomino Park HOA
- 1596 TNR BCP Travis County Natural Resources
- 1616 Neighborhood Empowerment Foundation
- 1714 East Oak Hill Neighborhood Association

# AREA CASE HISTORIES:

NUMBER	REQUEST	COMMISSION	CITY COUNCIL
C814-98-0001.02 -	PUD to PUD, to	To Grant PUD relating	Apvd PUD w/conds as
Lifetime Fitness –	change the	to sf for a personal	recommended by the
7101 S MoPac	conditions of	improvement services	Environmental Board
Expy NB	zoning on 37.54	use, allowing a hike &	and ZAP
	acres	bike trail within the	(6-22-2006).
		vegetative buffer along	

Convict Hill Rd, and
clarifying the language
regarding drainage
facilities, including
Staff conds for
reductions in
impervious cover;
increasing capture
volume for water
quality pond(s);
adopting Landscape
and Exterior Design /
Heat Island Reduction
techniques; adopting
additional Green
Building standards;
providing an
environmental
compliance person on-
site during
construction; and,
establishing a building
envelope

## RELATED CASES:

A Land Status Determination was made on January 23, 1995 that excepts this property from the requirement to plat (C8I-95-009). *Please refer to Exhibit B*.

## ADJACENT STREET CHARACTERISTICS:

Name	ROW	Pavement	Classification	Sidewalks	Bicycle	Capital Metro (within
					Route	¼ mile)
Convict Hill	56	20 feet	Level 2	North side	Shared	None
Road	feet		(Collector)		Lane	

# OTHER STAFF COMMENTS:

## Comprehensive Planning

The subject tract for this rezoning case is located adjacent to the **William Cannon & Mopac Activity Center for Redevelopment in Sensitive Environmental Area** and is outside the boundaries of the Oak Hill Combined Neighborhood Plan. The property is located on the south side of Convict Hill Road, on a 2.98 acre lot that contains a vacant church. Surrounding land uses includes single family subdivisions to the east and west; undeveloped land and a single family subdivision to the south; and undeveloped land and a large commercial fitness center to the north. A public middle school is located within a quarter of a mile from the subject property. The proposed use is a 15 unit condominium project.

# Connectivity

There are public sidewalks located on both sides of Convict Hill Road. A Cap Metro transit stop is located 2,200 linear feet from the subject property, to the west. A large commercial shopping center is located within a half of a mile walking distance from the subject property. The mobility and connectivity options in this area are good.

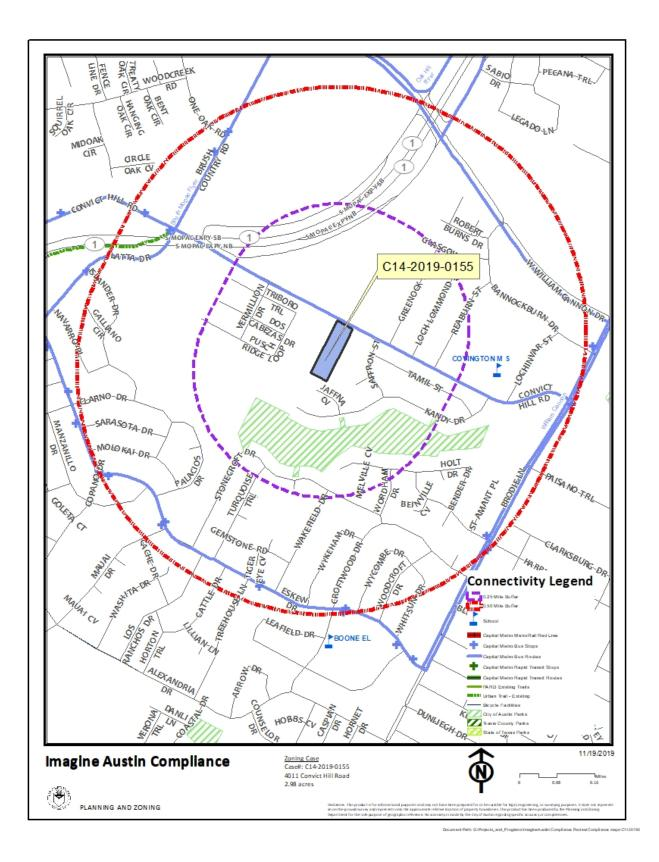
## **Imagine Austin**

The Imagine Austin Growth Concept Map identifies this property as being located within one of five 'Activity Centers for Redevelopment in Sensitive Environmental Areas' (Oak Hill Center.). Like many Imagine Austin Centers, this center is represented by a circle or globular shape that reflects the general location where the center should be located in the future. The center's actual boundaries would need to be clarified through a small area planning process. These centers are located on already developed areas and, in some instances, provide opportunities to address long-standing water quality issues and provide walkable areas in and near existing neighborhoods. State-of-the-art development practices will be required of any redevelopment to improve storm water retention and the water quality flowing into the aquifer or other drinking water sources.

The following Imagine Austin policies are also applicable to this case:

- LUT P4. Protect neighborhood character by directing growth to areas of change that includes designated redevelopment areas, corridors and infill sites. Recognize that different neighborhoods have different characteristics and new and infill development should be sensitive to the predominant character of these communities.
- LUT P5. Create healthy and family-friendly communities through development that includes a mix of land uses and housing types and affords realistic opportunities for transit, bicycle, and pedestrian travel and provides both community gathering spaces, parks and safe outdoor play areas for children.

The Imagine Austin Growth Concept Map identifies this area as being within an **Activity Center for Redevelopment in Sensitive Environmental Area**, which requires state-of-theart development practices and supports residential uses and infill redevelopment. Based on the subject tract's connectivity strengths and the infill and housing policies above, the proposed rezoning change request supports Imagine Austin.



## **Environmental**

This site is located over the Edwards Aquifer Recharge Zone. The site is in the Williamson Creek Watershed of the Colorado River Basin, which is classified as a Barton Springs Zone Watershed by Chapter 25-8 of the City's Land Development Code. It is in the Drinking Water Protection Zone.

Project applications at the time of this report are subject to the SOS Ordinance that allows 15% impervious cover in the recharge zone.

According to floodplain maps there is a floodplain adjacent to the project location. Based upon the location of the floodplain, offsite drainage should be calculated to determine whether a Water Quality Transition Zone / Critical Water Quality Zone exist within the project location.

Standard landscaping and tree protection will be required in accordance with LDC 25-2 and 25-8 for all development and/or redevelopment.

At this time, site specific information is unavailable regarding vegetation, areas of steep slope, or other environmental features such as bluffs, springs, canyon rimrock, caves, sinkholes, and wetlands.

Under current watershed regulations, development or redevelopment requires water quality control with increased capture volume and control of the 2 year storm on site. Runoff from the site is required to comply with pollutant load restrictions as specified in Land Development Code.

At this time, no information has been provided as to whether this property has any preexisting approvals that preempt current water quality or Code requirements.

#### Site Plan

Site plans will be required for any new development other than single-family or duplex residential.

Any development which occurs in an SF-6 or less restrictive zoning district which is located 540 feet or less from property in an SF-5 or more restrictive zoning district will be subject to compatibility development regulations.

Any new development is subject to Subchapter E. Design Standards and Mixed Use. Additional comments will be made when the site plan is submitted.

FYI: Additional design regulations will be enforced at the time a site plan is submitted.

# **COMPATIBILITY STANDARDS**

The site is subject to compatibility standards due to proximity and adjacency of SF-2 zoning to the west, south, and east. The following standards apply:

- No structure may be built within 25 feet of the property line to the west, south, and east.
- No structure in excess of two stories or 30 feet in height may be constructed within 50 feet of the property line to the west, south, and east.
- No parking or driveways are allowed within 25 feet of the property line.
- Landscaping or screening is required along the west, south, and east property lines in accordance with the screening requirements (Section 25-2-1006 and ECM 2.9.1.), Parking Design Standards (Section 25-6-563) and/or Screening Standards (Section 25.2.1066) to screen adjoining properties from views of parking, mechanical equipment, storage, and refuse collection.
- An intensive recreational use, including a swimming pool, tennis court, ball court, or playground, may not be constructed 50 feet or less from property in an SF-5 or more restrictive zoning district.

# **DEMOLITION AND HISTORIC RESOURCES**

The applicant is responsible for requesting relocation and demolition permits once the site plan is approved. The City Historic Preservation Officer will review all proposed building demolitions and relocations prior to site plan approval. If a building meets city historic criteria, the Historic Landmark Commission may initiate a historic zoning case on the property.

## **Transportation**

The Austin Strategic Mobility Plan (ASMP) adopted 04/11/2019, calls for 78 feet of right-ofway for Convict Hill Rd. It is recommended that 39 feet of right-of-way from the existing centerline should be dedicated for Convict Hill Rd according to the Transportation Plan prior to 3<sup>rd</sup> reading of City Council [LDC 25-6-51 and 25-6-55].

A traffic impact analysis was not required for this case because the traffic generated by the proposed zoning does not exceed the threshold of 2,000 vehicle trips per day [LDC 25-6-113].

A Neighborhood Traffic Analysis is not required for this case.

#### Water / Wastewater

The landowner intends to serve the site with City of Austin water and wastewater utilities. The landowner, at own expense, will be responsible for providing any water and wastewater utility improvements, offsite main extensions, utility relocations and or abandonments required by the land use. The water and wastewater utility plan must be reviewed and approved by Austin Water for compliance with City criteria and suitability for operation and maintenance. Based on current public infrastructure configurations, it appears that service extension requests (SER) will be required to provide service to this lot. For more information pertaining to the Service Extension Request process and submittal requirements contact Alberto Ramirez with Austin Water, Utility Development Services at 625 E. 10th St., 7<sup>th</sup> floor. Ph: 512-972-0211.

The landowner must pay the City inspection fee with the utility construction. The landowner must pay the tap and impact fee once the landowner makes an application for a City of Austin water and wastewater utility tap permit.

There are no records to indicate that the site is currently served by City of Austin wastewater. The owner must connect the site to city wastewater service through the cutover process. For more information pertaining to the wastewater cutover process, contact the AW OSSF team at OSSF@austintexas.gov or call 512-972-0050. The cutover process may also initiate a required review by the Industrial Waste Division and/or the Cross Connection Division depending on building usage.

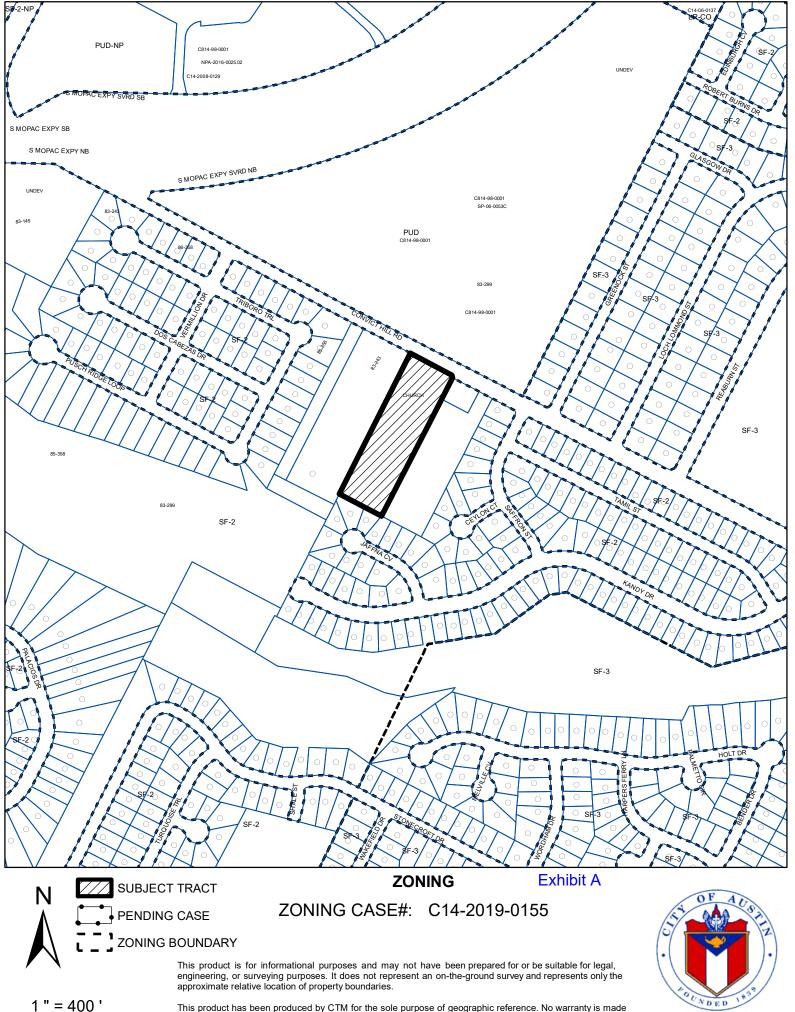
## INDEX OF EXHIBITS TO FOLLOW

A: Zoning Map A-1: Aerial Map

B: Land Status Determination

C: Applicant's Conceptual Site Plan

Correspondence Received



This product has been produced by CTM for the sole purpose of geographic reference. No warranty is made by the City of Austin regarding specific accuracy or completeness.

#### Created: 11/18/2019



This map has been produced by the Communications Technology Management Dept. on behalf of the Planning Development Review Dept. for the sole purpose of geographic reference. No warranty is made by the City of Austin regarding specific accuracy or completeness.

City of Austin Department of Planning and Development

> LAND STATUS DETERMINATION FINDINGS OF FACT

> > 23-JAN-1995

File Number: C8i-95-0009

Address: 4011 CONVICT HILL ROAD

Tax Parcel I.D.: 415300403 Map Date: 05/93

The Department of Planning and Development has determined that this property as described in the attached description and map:

Is a LEGAL TRACT consisting of 3.0 acres of land out of Thomas Anderson League Survey, County, Texas, created prior to 12/14/72 (Grandfather Date) as evidenced by deed recorded in Volume 11962, Page 476 of the Travis County Deed Records on 08/19/65 being the same property as currently described in deed recorded in Volume 3004, Page 1375 of the Travis County Deed Records, and is eligible to receive one utility service.

Additional Notes/Conditions: NONE

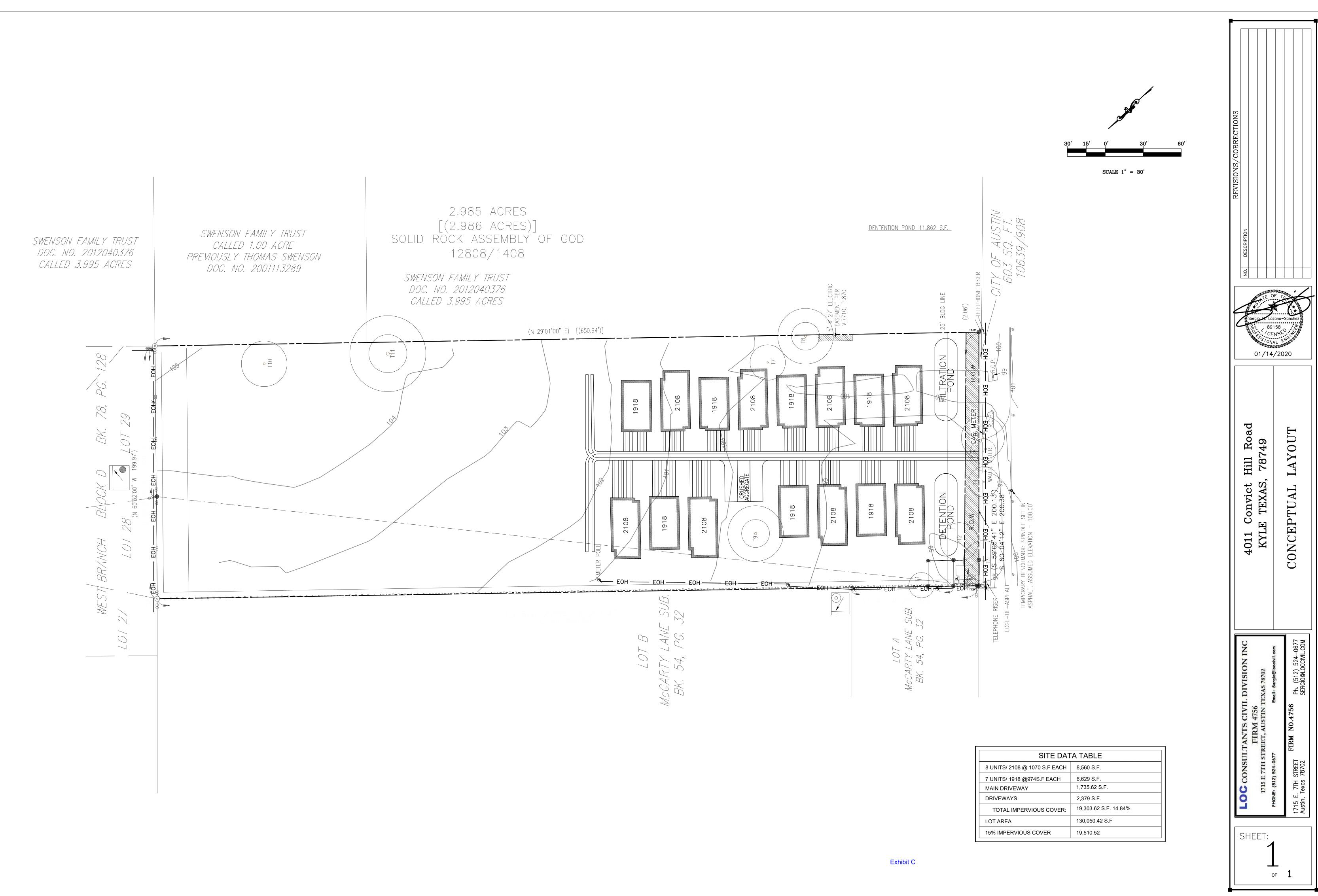
This determination of the status of the property is based on the application of Chapter 212, Municipal Regulation of Subdivisions and Property Development, Local Government Code, and Austin Land Development Code, Article VIII, Subdivisions. Recognition hereby does not imply approval of any other portion of the City Code or any other regulation.

By: <u>Buian P. Schulle</u> Director (or representative)

Director (or representative) Department of Planning and Development

> Exhibit B Land Use Determination

C81-95-009



#### **PUBLIC HEARING INFORMATION**

This zoning/rezoning request will be reviewed and acted upon at two public hearings: before the Land Use Commission and the City Council. Although applicants and/or their agent(s) are expected to attend a public hearing, you are not required to attend. However, if you do attend, you have the opportunity to speak FOR or AGAINST the proposed development or change. You may also contact a neighborhood or environmental organization that has expressed an interest in an application affecting your neighborhood.

During its public hearing, the board or commission may postpone or continue an application's hearing to a later date, or may evaluate the City staff's recommendation and public input forwarding its own recommendation to the City Council. If the board or commission announces a specific date and time for a postponement or continuation that is not later than 60 days from the announcement, no further notice is required.

During its public hearing, the City Council may grant or deny a zoning request, or rezone the land to a less intensive zoning than requested but in no case will it grant a more intensive zoning.

However, in order to allow for mixed use development, the Council may add the MIXED USE (MU) COMBINING DISTRICT to certain commercial districts. The MU Combining District simply allows residential uses in addition to those uses already allowed in the seven commercial zoning districts. As a result, the MU Combining District allows the combination of office, retail, commercial, and residential uses within a single development.

For additional information on the City of Austin's land development process, visit our website: www.austintexas.gov/planning.

Written comments must be submitted to the board or commission (or the contact person listed on the notice) before or at a public hearing. Your comments should include the board or commission's name, the scheduled date of the public hearing, and the Case Number and the contact person listed on the notice.

Case Number: C14-2019-0155	
Contact: Wendy Rhoades, 512-974-7719	
Public Hearings: February 4, 2020, Zoning and I	Platting Commission;
March 12, 2020, City Council	
Chad Zellers	
Your Name (please print)	I am in favor
7301 Pusch Ridge Loop	a Tobject
Your address(es) affected by this application	
a m	1-29-20
Signature	Date
Daytime Telephone: 512 - 785 - 4592	
Comments: I- Will cause traff - Decrease home value. - Too close to school	fic issues.
- Vecrease home value.	
- Too close to school	Zone.
- Noise concerns	
CONTRACTOR AND A RELATION OF A REAL OF	in a second channel
1 The second second at the real statements	i de la compañía de la
If you use this form to comment, it may be returned to:	
City of Austin	
Planning & Zoning Department	
Wendy Rhoades	
P. O. Box 1088	

Austin, TX 78767-8810

## **PUBLIC HEARING INFORMATION**

This zoning/rezoning request will be reviewed and acted upon at two public hearings: before the Land Use Commission and the City Council. Although applicants and/or their agent(s) are expected to attend a public hearing, you are not required to attend. However, if you do attend, you have the opportunity to speak FOR or AGAINST the proposed development or change. You may also contact a neighborhood or environmental organization that has expressed an interest in an application affecting your neighborhood.

During its public hearing, the board or commission may postpone or continue an application's hearing to a later date, or may evaluate the City staff's recommendation and public input forwarding its own recommendation to the City Council. If the board or commission announces a specific date and time for a postponement or continuation that is not later than 60 days from the announcement, no further notice is required.

During its public hearing, the City Council may grant or deny a zoning request, or rezone the land to a less intensive zoning than requested but in no case will it grant a more intensive zoning.

However, in order to allow for mixed use development, the Council may add the MIXED USE (MU) COMBINING DISTRICT to certain commercial districts. The MU Combining District simply allows residential uses in addition to those uses already allowed in the seven commercial zoning districts. As a result, the MU Combining District allows the combination of office, retail, commercial, and residential uses within a single development.

For additional information on the City of Austin's land development process, visit our website: www.austintexas.gov/planning.

Written comments must be submitted to the board or commission (or the contact person listed on the notice) before or at a public hearing. Your comments should include the board or commission's name, the scheduled date of the public hearing, and the Case Number and the contact person listed on the notice.

Case Number: C14-2019-0155 Contact: Wendy Rhoades, 512-974-7719 Public Hearings: February 4, 2020, Zoning and Platting Commission; March 12, 2020, City Council I am in favor Your Name (please print) I object Your address(es) affected by this application Date Signature Daytime Telephone: 5 oning will NOD Comments: 110 Increase narrous 110 ns as wel If you use this form to comment, it may be returned to: City of Austin Planning & Zoning Department Wendy Rhoades P. O. Box 1088 Austin, TX 78767-8810

#### **PUBLIC HEARING INFORMATION**

This zoning/rezoning request will be reviewed and acted upon at two public hearings: before the Land Use Commission and the City Council. Although applicants and/or their agent(s) are expected to attend a public hearing, you are not required to attend. However, if you do attend, you have the opportunity to speak FOR or AGAINST the proposed development or change. You may also contact a neighborhood or environmental organization that has expressed an interest in an application affecting your neighborhood.

During its public hearing, the board or commission may postpone or continue an application's hearing to a later date, or may evaluate the City staff's recommendation and public input forwarding its own recommendation to the City Council. If the board or commission announces a specific date and time for a postponement or continuation that is not later than 60 days from the announcement, no further notice is required.

During its public hearing, the City Council may grant or deny a zoning request, or rezone the land to a less intensive zoning than requested but in no case will it grant a more intensive zoning.

However, in order to allow for mixed use development, the Council may add the MIXED USE (MU) COMBINING DISTRICT to certain commercial districts. The MU Combining District simply allows residential uses in addition to those uses already allowed in the seven commercial zoning districts. As a result, the MU Combining District allows the combination of office, retail, commercial, and residential uses within a single development.

For additional information on the City of Austin's land development process, visit our website: www.austintexas.gov/planning.

Written comments must be submitted to the board or commission (or the contact person listed on the notice) before or at a public hearing. Your comments should include the board or commission's name, the scheduled date of the public hearing, and the Case Number and the contact person listed on the notice.

Case Number: C14-2019-0155 Contact: Wendy Rhoades, 512-974-7719 Public Hearings: February 4, 2020, Zoning and Platting Commission; March 12, 2020, City Council Mary Anne Bertialia I am in favor Your Name (please print) SI object ave Austin IX Your address(es) affected by this application 78149 1-29-2020 Date Signature 512892-6057 Daytime Telephone: comments: The change in Zoning is for the herefit of the developer to maximize was purchased Knowing his prof limited number INAS TONOL tor mily homes. The developer Sinale (PUSING NIS Marain DI quality of for existing Wabout Sp residents being consider If you use this form to comment, it may be returned to: City of Austin Planning & Zoning Department Wendy Rhoades P. O. Box 1088 Austin, TX 78767-8810

#### **Rhoades**, Wendy

From: Sent: To: Subject: order9066 . cidentity the fthusts @gandidates Thursday, February 20, 2020 7:04 AM Rhoades, Wendy; Adler, Steve; Ellis, Paige Request for privacy fencing adjacent to future development

## \*\*\* External Email - Exercise Caution \*\*\*

Greetings,

I'm the property owner who lives directly behind, and adjacent to 4011 Convict Hill Road.

The property was recently rezoned for multifamily dwellings and a developer will build multifamily units on the property. We request the builders install a privacy fence on their property, adjacent to 4014 Jaffna Cove, Austin Texas, 78749.

Regards,

John and Natomia Barksdale 4014 Jaffna CV Austin, TX 78749 512 891-0600

**CAUTION:**This email was received at the City of Austin, from an EXTERNAL source. Please use caution when clicking links or opening attachments. If you believe this to be a malicious and/or phishing email, please forward this email to CSIRT@austintexas.gov.

#### **Rhoades**, Wendy

From: Sent: To: Subject: Debi Hamilton Friday, March 06, 2020 4:53 PM Rhoades, Wendy Case #C14-2019-0155

\*\*\* External Email - Exercise Caution \*\*\*

Dear Ms. Rhoades, Council Woman Ellis and Mayor Adler,

I am writing concerned with case number C14-2019-0155. My property at 4105 Convict Hill Rd. Austin, TX 78749 is adjacent to 4011 Convict Hill Rd., which is in the rezoning process. I have lived at this property for 63 years and my family has owned this property for 4 generations. For the past 20 or so years the adjacent property (which was bought from my family) has run as a church. I am concerned with the rezoning and the building of multiple homes/ duplex/ townhouse/ condominiums. With the size of the property at 4011 Convict Hill Rd. I feel the SF-5 zoning is more fitting than the SF-6 that the new property owners are requesting. My concerns are the privacy of my home and property, as well as the water run off situation to my property from multiple homes. I am also concerned about the amount of traffic this new neighborhood will cause on Convict Hill Rd. considering the street is only 2 lanes.

I am requesting a fully enclosed privacy fence of at least 8 ft. in height between my property at 4105 and the property at 4011. This will help ensure my privacy with a larger amount of people roaming on the adjacent property.

Ms. Rhoades please let me know how I can forward this to Council Woman Ellis and Mayor Adler. As well as anyone else I need to address it to. The next zoning meeting is March 12th and I would like to make sure this email gets to who it needs to before the meeting.

Thank you for your time and consideration, Debi Hamilton (512)658-6285

Sent from my iPhone

CAUTION: This email was received at the City of Austin, from an EXTERNAL source. Please use caution when clicking links or opening attachments. If you believe this to be a malicious and/or phishing email, please forward this email to CSIRT@austintexas.gov.



March 10, 2020 *Via Electronic Delivery* 

Austin City Council City of Austin 301 2nd Street Austin, TX 78701

# Re: C14-2019-0155 - 4011 Convict Hill Road- Letter of Support

Dear Honorable Mayor and Council Members,

This letter is to express the Save Our Springs Alliance's *support* for the proposed zoning change at 4011 Convict Hill Road from single family residence-standard lot (SF-2) district zoning to townhouse and condominium residence (SF-6) district zoning with a conditional overlay of a 15-unit maximum, as approved by the Zoning and Platting Commission. [*Note: If the applicant were to protest the right-of-way dedication, we would support the removal of that condition, as the road does not need widening.*] Our support follows the applicant's clarification that it intends to comply with the Save Our Springs Initiative Ordinance ("SOS Ordinance"), as demonstrated by its revised submittal of an SOS-compliant conceptual site plan. Previously, the conceptual site plan provided exceeded the impervious cover limits of the SOS Ordinance, which flagged some concerns.

Generally, the subject lot is suitable for infill that respects the environmental sensitivity of the land. The lot is a relatively flat piece of property, located on a busy thoroughfare. With the SF-6 zoning category, the applicant can cluster the development towards the front of the property and leave a significant part of the property as native, undisturbed open space. This development represents a similar concept to the "Conservation Single-Family" use that is currently in the existing Land Development Code, which SOS has advocated to be preserved in the revised code.

Please feel free to contact me if you would like to discuss any of the above.

Many thanks,

Rujar

**Bobby Levinski** Attorney, Save Our Springs Alliance 512-636-7649 (mobile)

Austin's water watchdog since 1992\_

4701 Westgate Blvd, D-401, Austin, TX, 78745 • 512-477-2320 • SOSAlliance.org