JPH Land Surveying, Inc.

Dallas-Fort Worth \star Austin \star Abilene

EXHIBIT "___" (PARTIAL VACATION OF ALLEY) (PAGE 1 OF 4)

Surveying

LEGAL DESCRIPTION

FIELDNOTES for a 0.021 of an acre (±914 square feet) tract situated in a portion of an alley (20 feet wide), evidenced by found monumentation and DRISKILL'S AND RAINEY'S SUBDIVISION OF PART OF OUTLOTS 72 & 73, DIVISION E, AUSTIN TEXAS, an addition in the City of Austin, Travis County, Texas, according to the plat recorded in Volume 1, Page 22, of the Plat Records of Travis County, Texas (P.R.T.C.T.); the subject tract being more particularly described as follows:

BEGINNING at a 1/2 inch rebar found in the apparent north right of way (ROW) of River Street, a 60 feet wide right-of-way evidenced by found monumentation, (River Street cited as having been relocated by City Council Ordinance recorded in Volume 85, Page 62, of the Deed Records of Travis County, Texas (document illegible), and as referenced by Instrument Numbers 2011169769 and 20100134909, of the Official Public Records of Travis County, Texas (O.P.R.T.C.T.)), and being at the southwest corner of a tract of land described in a Special Warranty Deed with Vendor's Lien to River Street Partners, LLC, a Texas limited liability company, as recorded under Instrument Numbers 2020009096 and 2020009097, of said O.P.R.T.C.T. (hereinafter referred to as River Partners tract), having Texas State Plane Grid (Texas Central Zone, NAD83) coordinate values of N=10,067,041.46, E=3,115,746.04;

- **THENCE** NORTH 73° 39' 44" WEST, along the north right-of-way line of said River Street and the south line of said alley, a distance of 10.00 feet to a Mag nail with a metal washer stamped "JPH Land Surveying" set;
- **THENCE** through the interior of said alley, the following bearings and distances:
 - NORTH 16° 10' 31" EAST, a distance of 91.40 feet to a Mag nail with a metal washer stamped "JPH Land Surveying" set;

<u>Dallas-Fort Worth</u> 785 Lonesome Dove Trail Hurst, Texas 76054 (817)431-4971 Firm #10019500

<u>Austin</u> 1516 E. Palm Valley Blvd., Ste. A4 Round Rock, Texas 78664 (512)778-5688 Firm #10194073 WWW.JPHLANDSURVEYING.COM

(PAGE 2 OF 4)

- 2. SOUTH 73° 49' 29" EAST, a distance of 10.00 feet to a 1/2 rebar found on the east line of said alley, at the northwest corner of said River Partners tract;
- **THENCE**SOUTH 16° 10' 31" WEST, along the east line of said alley and the west line of said
River Partners tract, a distance of 91.43 feet to the **POINT OF BEGINNING** enclosing
0.021 of an acre (±914 square feet).

BEARING BASIS NOTE

The bearings described herein are Texas State Plane Grid bearings (Texas Central Zone, NAD83)

Sketch to accompany this legal description

Witness my hand this (To the City of Austin):

I, Cole Strevey, licensed to practice Land Surveying in the State of Texas, hereby certify that the foregoing metes and bounds description and sketch were based on an on the ground survey.

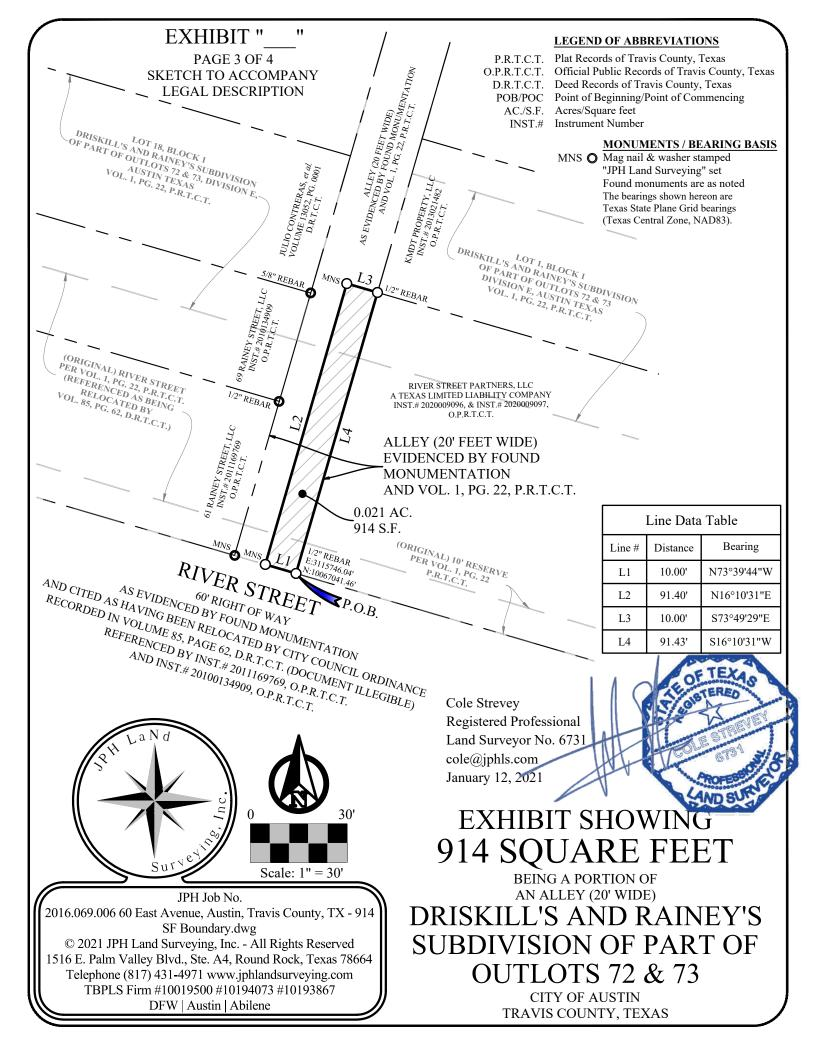
Witness my hand and seal this date January 12, 2021.

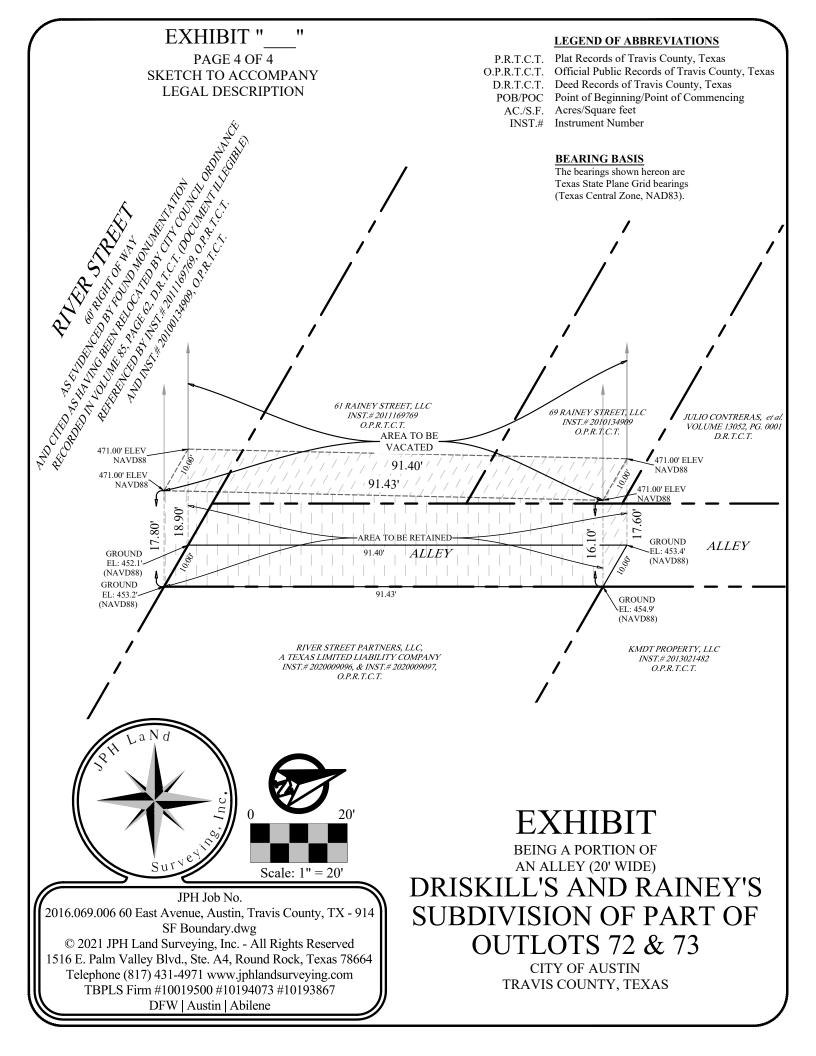


FIELD NOTES REVIEWED BY DATE: 03/02/21 CITY OF AUSTIN PUBLIC WORKS DEPARTMENT <u>REFERENCES</u> AUSTIN GRID J-21

Dallas-Fort Worth

785 Lonesome Dove Trail Hurst, Texas 76054 (817)431-4971 Firm #10019500 <u>Austin</u> 1516 E. Palm Valley Blvd., Ste. A4 Round Rock, Texas 78664 (512)778-5688 Firm #10194073





JPH Land Surveying, Inc.

Dallas-Fort Worth \star Austin \star Abilene

EXHIBIT "___" (PARTIAL VACATION OF ALLEY) (PAGE 1 OF 4)



LEGAL DESCRIPTION

FIELDNOTES for a 0.012 of an acre (±502 square feet) tract situated in a portion of an alley (20 feet wide), evidenced by found monumentation and DRISKILL'S AND RAINEY'S SUBDIVISION OF PART OF OUTLOTS 72 & 73, DIVISION E, AUSTIN TEXAS, an addition in the City of Austin, Travis County, Texas, according to the plat recorded in Volume 1, Page 22, of the Plat Records of Travis County, Texas (P.R.T.C.T.); the subject tract being more particularly described as follows:

COMMENCING at a 1/2 inch rebar found in the apparent north right of way (ROW) of River Street, a 60 feet wide right-of-way evidenced by found monumentation, (River Street cited as having been relocated by City Council Ordinance recorded in Volume 85, Page 62, of the Deed Records of Travis County, Texas (document illegible), and as referenced by Instrument Numbers 2011169769 and 20100134909, of the Official Public Records of Travis County, Texas (O.P.R.T.C.T.)), and being at the southwest corner of a tract of land described in a Special Warranty Deed with Vendor's Lien to River Street Partners, LLC, a Texas limited liability company, as recorded under Instrument Numbers 2020009096 and 2020009097, of said O.P.R.T.C.T. (hereinafter referred to as River Partners tract), having Texas State Plane Grid (Texas Central Zone, NAD83) coordinate values of N=10,067,041.46, E=3,115,746.04, **THENCE** NORTH 73° 39' 44" WEST, along the north right-of-way line of said River Street and the south line of said alley, a distance of 10.00 feet to a Mag nail with a metal washer stamped "JPH Land Surveying" set at the **POINT OF BEGINNING**;

THENCE NORTH 73° 39' 44" WEST, continuing with the north right-of-way line of said River Street and the south line of said alley, a distance of 10.00 feet to a Mag nail with a metal washer stamped "JPH Land Surveying" set at the southeast corner of a tract of land described in a General Warranty Deed Correction Affidavit to 61 Rainey Street, LLC (hereinafter referred to as 61 Rainey tract), as recorded under Instrument Number 2011169769, said O.P.R.T.C.T.;

Dallas-Fort Worth 785 Lonesome Dove Trail Hurst, Texas 76054 (817)431-4971 Firm #10019500

<u>Austin</u> 1516 E. Palm Valley Blvd., Ste. A4 Round Rock, Texas 78664 (512)778-5688 Firm #10194073 WWW.JPHLANDSURVEYING.COM

- **THENCE** NORTH 16° 10' 31" EAST, along the east line of said 61 Rainey tract and the west line of said alley, a distance of 50.15 feet to a 1/2 inch rebar found at the easterly common corner of said 61 Rainey tract and a tract of land described in a General Warranty Deed with Vendor's Lien to 69 Rainey Street, LLC (hereinafter referred to as 69 Rainey tract), as recorded in Instrument Number 2010134909, said O.P.R.T.C.T;
- **THENCE** through the interior of said alley, the following bearings and distances:
 - 1. SOUTH 73° 47' 44" EAST, a distance of 10.00 feet to a Mag nail with a metal washer stamped "JPH Land Surveying" set;
 - 2. SOUTH 16° 10' 31" WEST, a distance of 50.17 feet to the **POINT OF BEGINNING** enclosing 0.012 of an acre (±502 square feet).

BEARING BASIS NOTE

The bearings described herein are Texas State Plane Grid bearings (Texas Central Zone, NAD83)

Legal description to accompany a sketch

Witness my hand this (To the City of Austin):

I, Cole Strevey, licensed to practice Land Surveying in the State of Texas, hereby certify that the foregoing metes and bounds description and sketch were based on an on the ground survey.

Witness my hand and seal this date January 12, 2021.



FIELD NOTES REVIEWED BY DATE: 03/02/21 CITY OF AUSTIN PUBLIC WORKS DEPARTMENT

 Dallas-Fort Worth

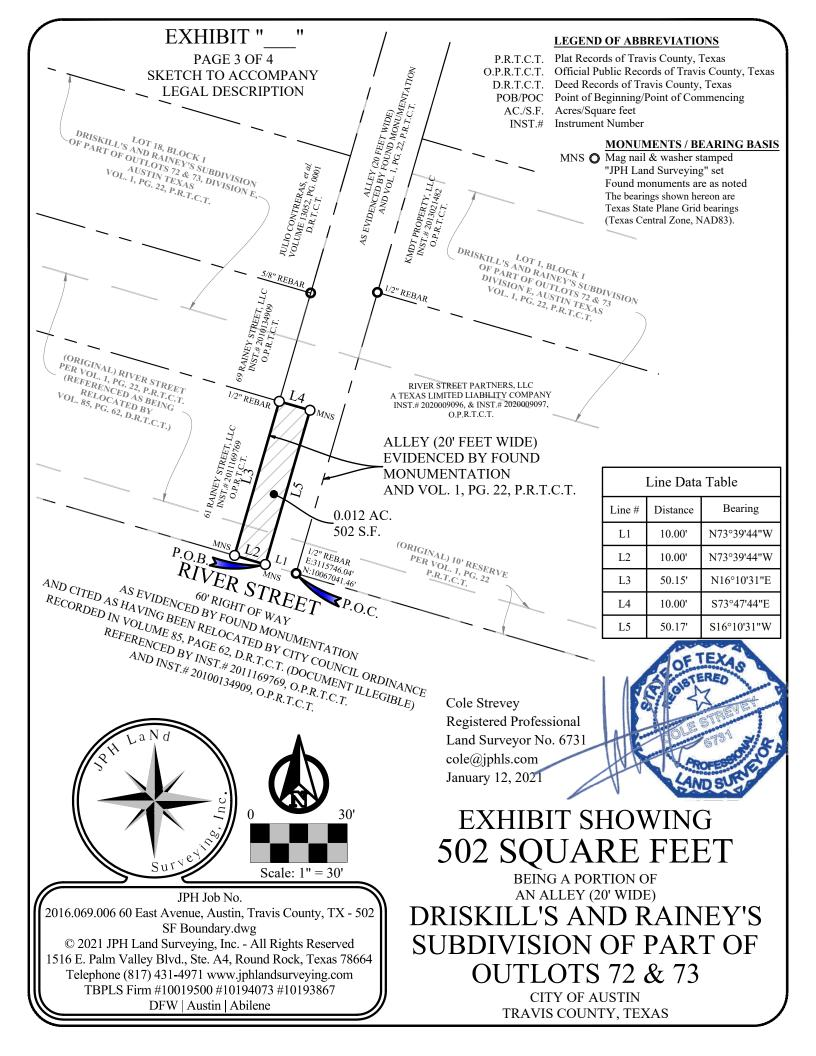
 785 Lonesome Dove Trail

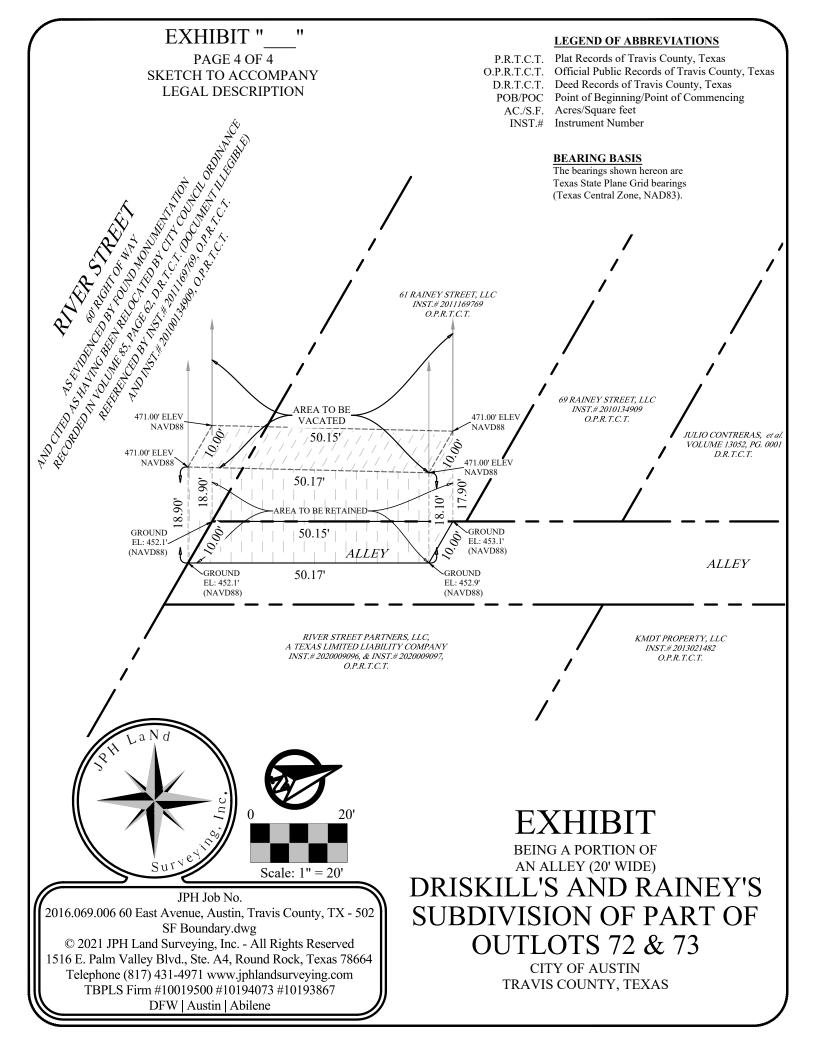
 Hurst, Texas 76054

 (817)431-4971

 Firm #10019500

<u>Austin</u> 1516 E. Palm Valley Blvd., Ste. A4 Round Rock, Texas 78664 (512)778-5688 Firm #10194073





JPH Land Surveying, Inc.

Dallas-Fort Worth \star Austin \star Abilene

EXHIBIT "___" (PARTIAL VACATION OF ALLEY) (PAGE 1 OF 4)

JRH LaNd JRH LaNd Surveyingo

LEGAL DESCRIPTION

FIELDNOTES for a 0.008 of an acre (±353 square feet) tract situated in a portion of an alley (20 feet wide), evidenced by found monumentation and DRISKILL'S AND RAINEY'S SUBDIVISION OF PART OF OUTLOTS 72 & 73, DIVISION E, AUSTIN TEXAS, an addition in the City of Austin, Travis County, Texas, according to the plat recorded in Volume 1, Page 22, of the Plat Records of Travis County, Texas (P.R.T.C.T.); the subject tract being more particularly described as follows:

COMMENCING at a 1/2 inch rebar found in the apparent north right of way (ROW) of River Street, a 60 feet wide right-of-way evidenced by found monumentation, (River Street cited as having been relocated by City Council Ordinance recorded in Volume 85, Page 62, of the Deed Records of Travis County, Texas (document illegible), and as referenced by Instrument Numbers 2011169769 and 20100134909, of the Official Public Records of Travis County, Texas (O.P.R.T.C.T.)), and being at the southwest corner of a tract of land described in a Special Warranty Deed with Vendor's Lien to River Street Partners, LLC, a Texas limited liability company, as recorded under Instrument Numbers 2020009096 and 2020009097, of said O.P.R.T.C.T. (hereinafter referred to as River Partners tract), having Texas State Plane Grid (Texas Central Zone, NAD83) coordinate values of N=10,067,041.46, E=3,115,746.04; **THENCE** NORTH 73° 39' 44" WEST, along the north right-of-way line of said River Street and the south line of said alley, a distance of 20.00 to a Mag nail with a metal washer stamped "JPH Land Surveying" set at the southeast corner of a tract of land described in a General Warranty Deed Correction Affidavit to 61 Rainey Street, LLC (hereinafter referred to as 61 Rainey tract), as recorded under Instrument Number 2011169769, said O.P.R.T.C.T., THENCE NORTH 16° 10' 31" EAST, along the east line of said 61 Rainey tract and the west line of said alley, a distance of 50.15 feet to a 1/2 inch rebar found at an easterly common corner of said 61 Rainey tract and a tract of land described in a General Warranty Deed with Vendor's Lien to 69 Rainey Street, LLC (hereinafter referred to as 69 Rainey tract), as recorded in Instrument Number 2010134909, O.P.R.T.C.T., at the POINT OF **BEGINNING**;

 Dallas-Fort Worth

 785 Lonesome Dove Trail
 1516 E. Palm

 Hurst, Texas 76054
 Round Ro

 (817)431-4971
 (512)

 Firm #10019500
 Firm

<u>Austin</u> 1516 E. Palm Valley Blvd., Ste. A4 Round Rock, Texas 78664 (512)778-5688 Firm #10194073 WWW.JPHLANDSURVEYING.COM

(PAGE 2 OF 4)

- **THENCE** NORTH 16° 10' 31" EAST, along the east line of said 69 Rainey tract and the west line of said alley, a distance of 35.25 feet to a 5/8 inch rebar found;
- **THENCE** through the interior of said alley, the following bearings and distances:
 - 1. SOUTH 73° 47' 44" EAST, a distance of 10.00 feet to a MAG nail with a washer stamped "JPH Land Surveying" set;
 - 2. SOUTH 16° 10' 31" WEST, a distance of 35.25 feet to a MAG nail with a washer stamped "JPH Land Surveying" set;
 - 3. NORTH 73° 47' 44" WEST, a distance of 10.00 feet to the **POINT OF BEGINNING** enclosing 0.008 of an acre (±353 square feet).

BEARING BASIS NOTE

The bearings described herein are Texas State Plane Grid bearings (Texas Central Zone, NAD83)

Sketch to accompany this legal description

Witness my hand this (To the City of Austin):

I, Cole Strevey, licensed to practice Land Surveying in the State of Texas, hereby certify that the foregoing metes and bounds description and sketch were based on an on the ground survey.

Witness my hand and seal this date January 12, 2021.



FIELD NOTES REVIEWED BY DATE: 03/02/21 CITY OF AUSTIN PUBLIC WORKS DEPARTMENT

> Dallas-Fort Worth 785 Lonesome Dove Trail Hurst, Texas 76054 (817)431-4971 Firm #10019500

<u>Austin</u> 1516 E. Palm Valley Blvd., Ste. A4 Round Rock, Texas 78664 (512)778-5688 Firm #10194073

REFERENCES

AUSTIN GRID J-21

