




Proposed Emergency Temporary Occupancy Agreement for Days Inn Located at 3105 North Interstate Highway 35



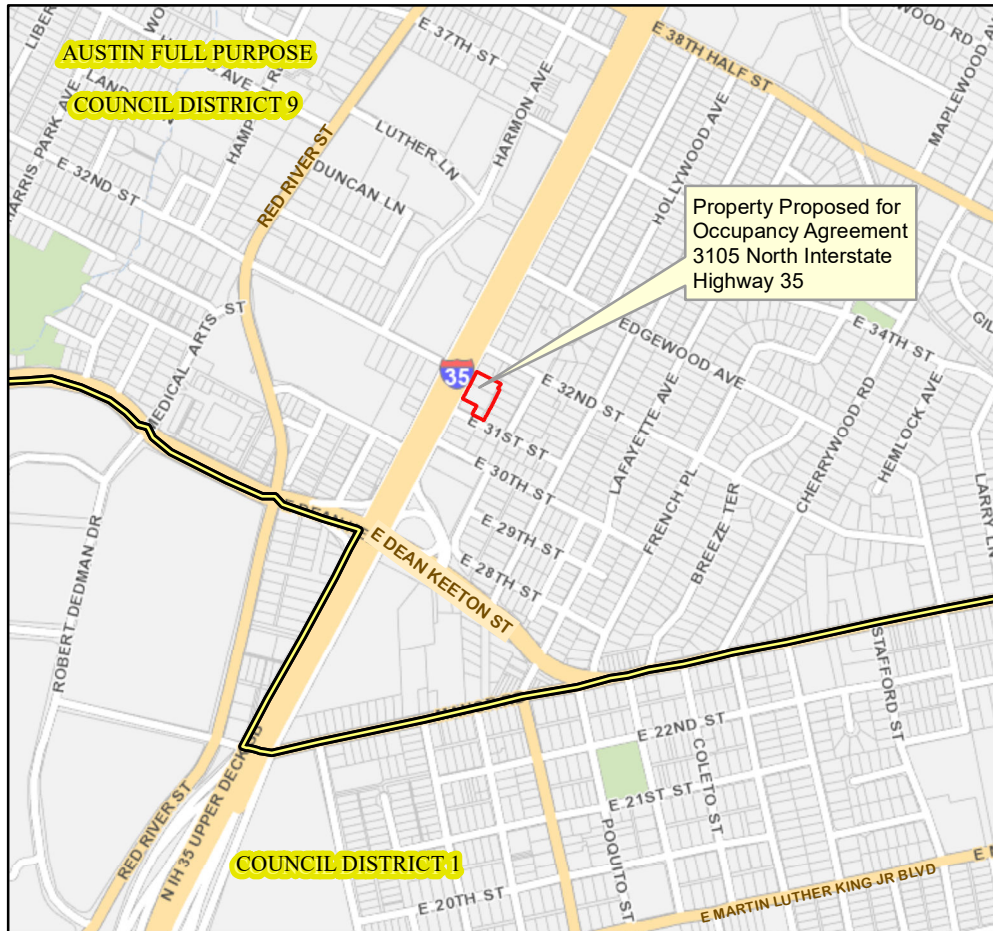
This product is for informational purposes and may not have been prepared for or be suitable for legal, engineering, or surveying purposes. It does not represent an on-the-ground survey and represents only the approximate relative location of property boundaries.

This product has been produced by the Office of Real Estate Services for the sole purpose of geographic reference. No warranty is made by the City of Austin regarding specific accuracy or completeness.

Produced by M McDonald, 4/27/2020
Revised 1/5/2021
File Number 07.0007

-  Property Proposed for Occupancy Agreement
-  City Council Districts
-  TCAD Parcels

Nearmap US Vertical Imagery, ESRI



0 1,000 2,000 Feet



0 100 200 Feet