

# Project Connect. A Transit Plan Designed for Austin.

BACPAC March 16, 2021



#### **Project Connect & How It All Came Together**

A comprehensive transit plan that will include multiple services to run simultaneously – that would create more frequent transit options for customers across the region. The result of:



The Public

The product of over **70,000+** conversations with Austin residents – **17,000** from virtual engagement in May, June, and July 2020.



**Community Leaders** Engaged with more than **150** community organizations and stakeholders.



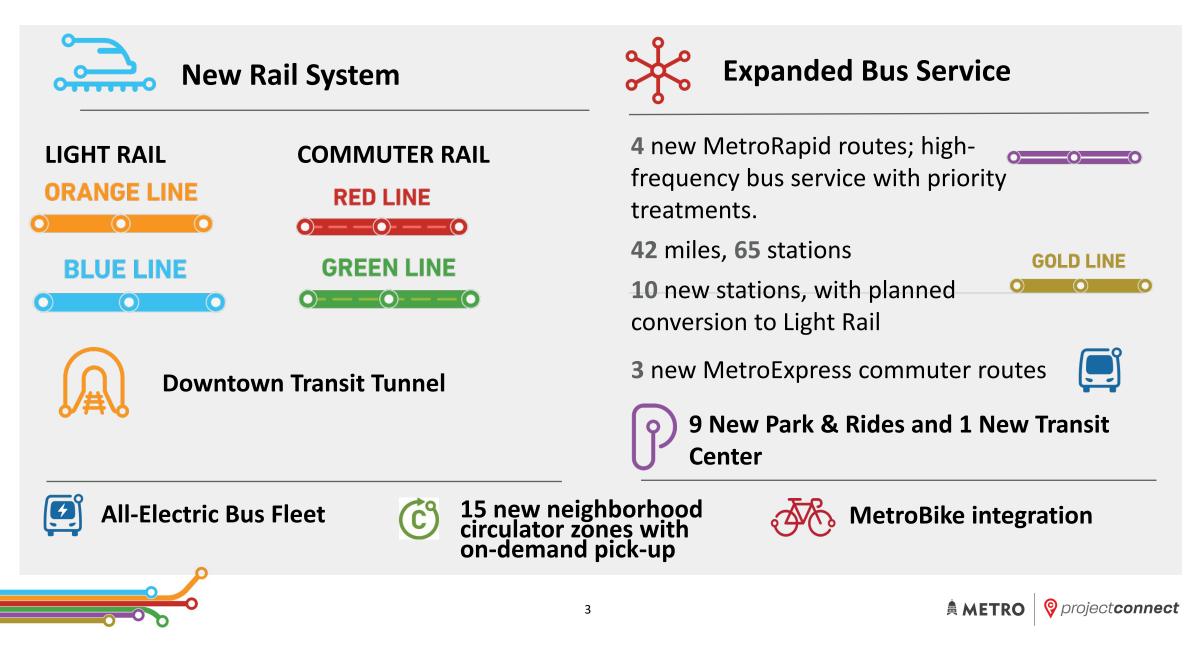
**Partnerships** Collaboration with dozens of local cities, counties, transportation agencies, and many others.



#### **Stakeholders**

Extensive outreach through neighborhood meetings, corridor working groups, and small-group presentations.

### **Initial Investment Plan**



## Light Rail Transit





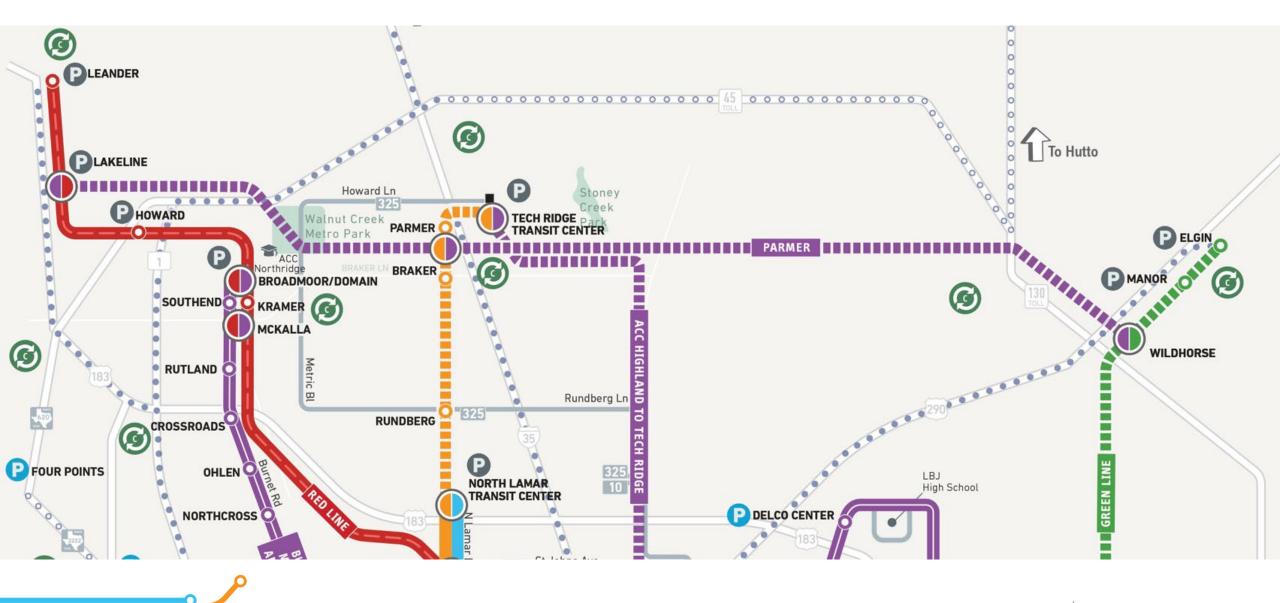
#### Park & Ride Station

Conceptual Illustration





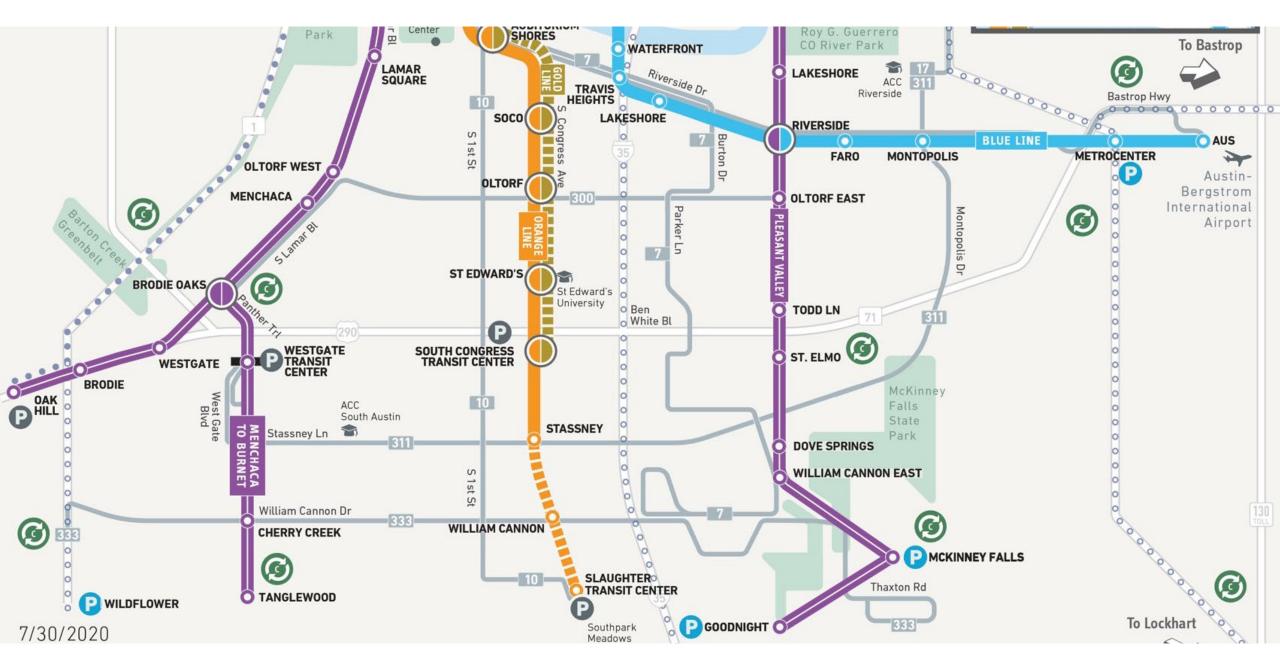
#### Initial Investment – Adopted July 27, 2020



#### Initial Investment – Adopted July 27, 2020



#### Initial Investment – Adopted July 27, 2020







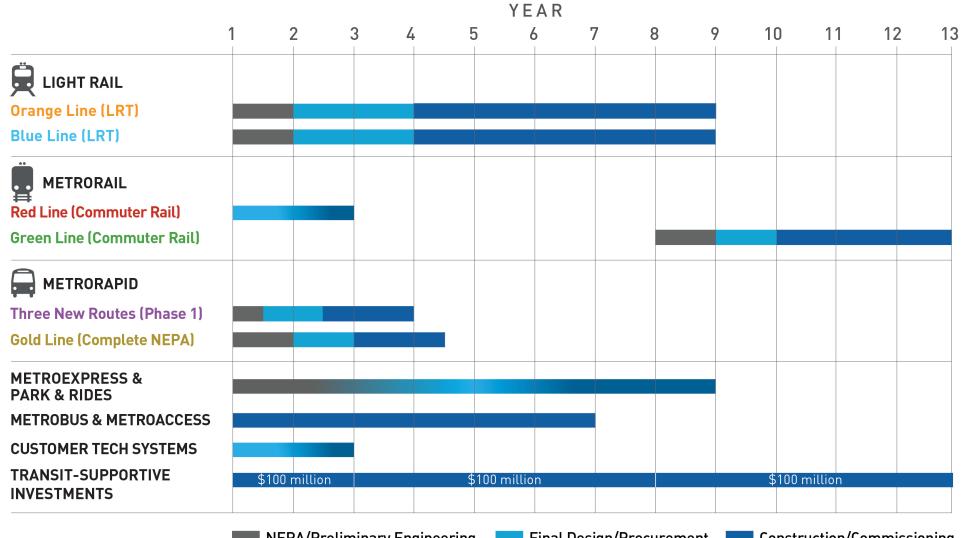






#### **Initial Investment Sequence**

Years based on federal NEPA and funding approvals



NEPA/Preliminary Engineering

Final Design/Procurement

Construction/Commissioning





## **Community Engagement**

### National Environmental Policy Act (NEPA)

Examines potential environmental impacts of the program, including physical, human and cultural impacts, with particular focus on low-income individuals and communities of color

- NEPA Scoping meetings for Orange and Blue Lines
  - Virtual Community Meetings January 25-29 (Spanish and English)
  - Month-Long Self-Guided Virtual Open House January 25-March 12
- MetroRapid Meetings and Station Amenities Survey
  - Virtual Community Meetings February 2-4 (Spanish and English)
  - Month-Lon Self-Guided Virtual Open House February 2-March 19
  - Ongoing outreach to neighborhood groups

