ORDINANCE NO. 20210826-085

AN ORDINANCE REZONING AND CHANGING THE ZONING MAP FOR THE PROPERTY LOCATED AT 5610 ROOSEVELT AVENUE IN THE BRENTWOOD/HIGHLAND COMBINED NEIGHBORHOOD PLAN AREA FROM FAMILY RESIDENCE-NEIGHBORHOOD PLAN (SF-3-NP) COMBINING DISTRICT TO MULTIFAMILY RESIDENCE MEDIUM DENSITY-NEIGHBORHOOD PLAN (MF-3-NP) COMBINING DISTRICT.

BE IT ORDAINED BY THE CITY COUNCIL OF THE CITY OF AUSTIN:

PART 1. The zoning map established by Section 25-2-191 of the City Code is amended to change the base district from family residence-neighborhood plan (SF-3-NP) combining district to multifamily residence medium density-neighborhood plan (MF-3-NP) combining district on the property described in Zoning Case No. C14-2021-0018, on file at the Housing and Planning Department, as follows:

Being 0.329 acre of land, more or less, out of the George W. Spear Survey No. 7, situated in the City of Austin, Travis County, Texas, being all that tract of land Lot 11, Block 15, Broadacres, an addition to Travis County, Texas, according the map or plat thereof recorded in Volume 3, Page 135, Plat Records of Travis County, Texas, save and except the east 10 feet conveyed to the City of Austin for right-of-way purposes by instrument recorded in Volume 700, Page 104, Deed Records of Travis County, Texas, said 0.329 acres of land being more particularly described by metes and bounds in **Exhibit "A"** incorporated into this ordinance (the "Property"),

locally known as 5610 Roosevelt Avenue in the City of Austin, Travis County, Texas, generally identified in the map attached as **Exhibit "B"**.

PART 2. The Property is subject to Ordinance No. 040513-33A that established zoning for the Brentwood Neighborhood Plan.

PART 3. This ordinance takes effect on September 6, 2021.	
PASSED AND APPROVED	
	Steve Adler Mayor
APPROVED: Anne L. Morgan Py M City Attorney	Jannette S. Goodall City Clerk

EXHIBIT "A"

BEING 0.329 OF AN ACRE OF LAND, MORE OR LESS, OUT OF THE GEORGE W. SPEAR SURVEY NO. 7, SITUATED IN THE CITY OF AUSTIN, TRAVIS COUNTY, TEXAS, BEING ALL OF THAT TRACT CALLED "LOT ELEVEN (11), BLOCK FIFTEEN (15), BROADACRES, AN ADDITION TO TRAVIS COUNTY, TEXAS ACCORDING TO THE MAP OR PLAT RECORDED IN BOOK 3, PAGE 135, PLAT RECORDS, TRAVIS COUNTY, TEXAS; LESS AND EXCEPT THE EAST TEN FEET (E 10') THEREOF CONVEYED TO THE CITY OF AUSTIN, FOR RIGHT-OF-WAY PURPOSES BY INSTRUMENT RECORDED IN VOLUME 700, PAGE 104, DEED RECORDS OF TRAVIS COUNTY, TEXAS" CONVEYED TO MCCARLEYS LLC BY GENERAL WARRANTY DEED RECORDED IN DOCUMENT NO. 2020151114, OFFICIAL PUBLIC RECORDS OF TRAVIS COUNTY, TEXAS; SAID 0.329 ACRE OF LAND BEING MORE PARTICULARLY DESCRIBED BY METES AND BOUNDS AS FOLLOWS:

BEGINNING at a 1/2" iron rebar found in common line of said Lot 11 and Lot 10 of said subdivision, said point being the north corner of said City of Austin tract in the existing northwest right-of-way line of Roosevelt Avenue, for the east corner hereof;

THENCE S 30º25'20" W, following said existing right-of-way line, same being northwest line of said City of Austin tract, a distance of 77.89 feet to a ½" iron rebar found in the common line of said Lot 11 and Lot 12 of said subdivision, for the south corner hereof;

THENCE N 59º43'00" W (Bearing Basis), leaving said existing right-of-way line, with the common line of said Lots 11 and 12, a distance of 184.31 feet to a ½" iron rebar found at the north corner of said Lot 12, the west corner of said Lot 11, same being the east corner of Lot 3 and the south corner of Lot 2 of said subdivision, for the west corner hereof;

THENCE N $30^{\circ}24'36''$ E, with the common line of said Lot 11 and said Lot 2, a distance of 77.67 feet to a $\frac{1}{2}$ '' iron rebar found at the east corner of said Lot 2, the north corner of said Lot 11, same being the west corner of said Lot 10 and the south corner of Lot 1 of said subdivision, for the north corner hereof;

THENCE S 59º47'14" E, with the common line of said Lot 11 and said Lot 10, a distance of 184.32 feet to the **PLACE OF BEGINNING** and containing 0.329 acre of land more or less.

BEARING BASIS: COMMON LOT LINE OF LOT 11 AND LOT 12, BLOCK 15, BROADACRES AS RECORDED IN BOOK 3, PAGE 135, PLAT RECORDS OF TRAVIS COUNTY, TEXAS.

THIS DESCRIPTION TO BE USED WITH THE ATTACHED SURVEY SKETCH ONLY.

B & G Surveying, LLC

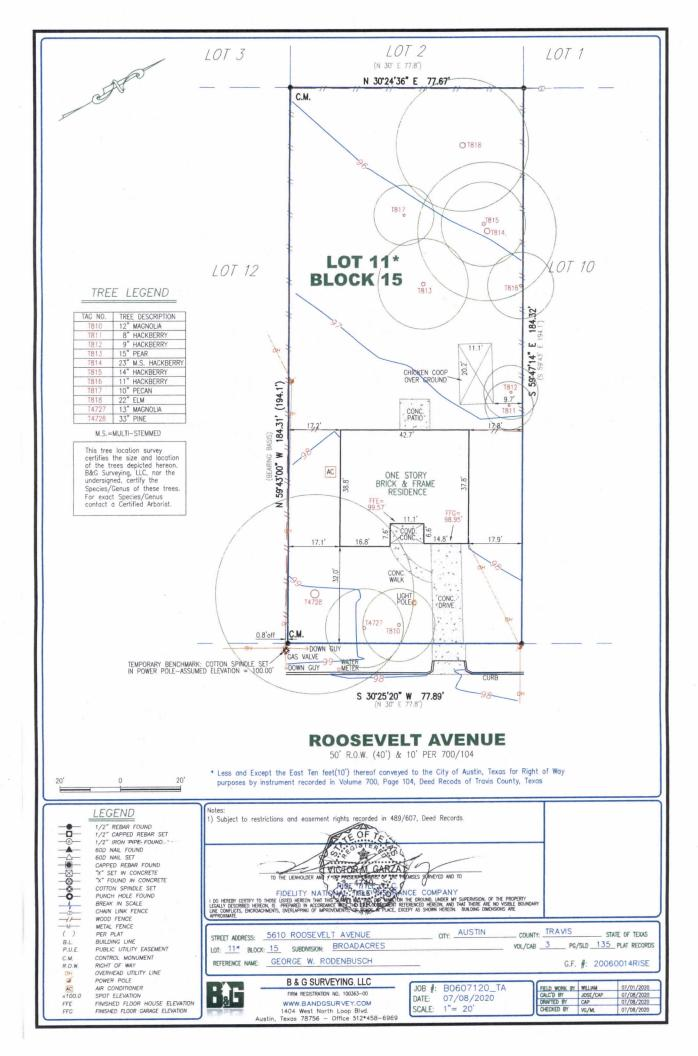
1404 W. North Loop Blvd. Austin, Texas 78756

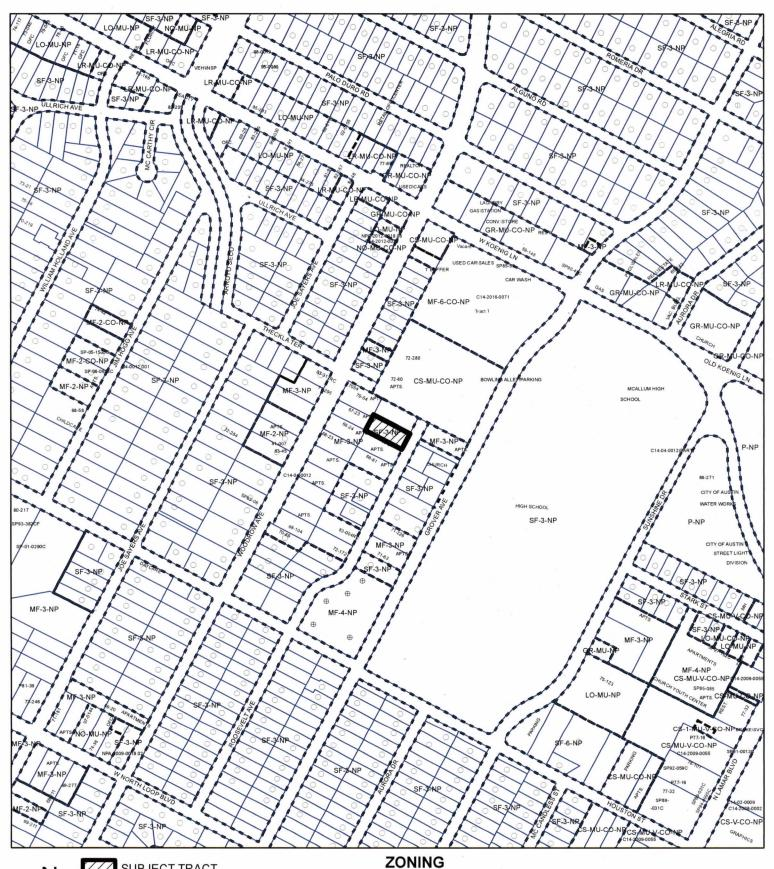
Phone (512) 458-6969 www.bandgsurvey.com

Firm Reg. No. 100363-00

B0106421_LEGAL

1/15/2021









ZONING CASE#: C14-2021-0018

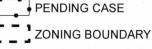


Exhibit B

This product is for informational purposes and may not have been prepared for or be suitable for legal, engineering, or surveying purposes. It does not represent an on-the-ground survey and represents only the approximate relative location of property boundaries.



This product has been produced by the Housing and Planning Department for the sole purpose of geographic reference. No warranty is made by the City of Austin regarding specific accuracy or



Created: 2/12/2021