ORDINANCE NO.

AN ORDINANCE AMENDING ORDINANCE NO. 990603-92 TO REZONE AND CHANGE THE ZONING MAP FROM LIMITED INDUSTRIAL-PLANNED DEVELOPMENT AREA (LI-PDA) COMBINING DISTRICT TO LIMITED INDUSTRIAL-PLANNED DEVELOPMENT AREA (LI-PDA) COMBINING DISTRICT FOR PROPERTY GENERALLY KNOWN AS THE PARMER CENTER DEVELOPMENT LOCATED AT 13300 CENTER LAKE DRIVE, 13100 ½ MCCALLEN PASS, 13112 ½ MCCALLEN PASS, 13200 ½ MCCALLEN PASS.

BE IT ORDAINED BY THE CITY COUNCIL OF THE CITY OF AUSTIN:

PART 1. The planned development area is comprised of property originally known as the Parmer Center planned development area ("Parmer Center PDA"). On June 3, 1999, the Parmer Center PDA was approved under Ordinance No. 990603-92, and amended under Ordinance No. 20141120-164. This ordinance adds approximately 3.859 acres to the Parmer Center PDA as described in Part 2 below.

PART 2. The zoning map established by Section 25-2-191 of the City Code is amended to change the base district from limited industrial planned development area (LI-PDA) combining district to limited industrial planned development area (LI-PDA) combining district on the property described in Zoning Case No. C14-2021-0080, on file at the Housing and Planning Department, as follows:

3.859 acres of land out of the Thomas C. Collins Survey No. 61, Travis County Texas, being a portion of Lot 3, Block A, Tech.Ridge Section 2, a subdivision recorded in Document No. 201300223 of the Official Public Records of Travis County, Texas and a portion of Lot 2B, Resubdivision of Lot 2, Block A, Tech.Ridge Section 2, a subdivision as recorded in Document No. 201700095 of the Official Public Records of Travis County, Texas, said 3.859 acres of land being more particularly described by metes and bounds in **Exhibit "A"** incorporated into this ordinance, and

9.651 acres of land out of the Thomas C. Collins Survey No. 61, Travis County Texas, being a portion of Lot 3, Block A, Tech.Ridge Section 2, a subdivision recorded in Document No. 201300223 of the Official Public Records of Travis County, Texas and a portion of Lot 2B, Resubdivision of Lot 2, Block A, Tech.Ridge Section 2, a subdivision as recorded in Document No. 201700095 of the Official Public Records of Travis County, Texas, said 9.651 acres of land being

38	more particularly described by metes and bounds in Exhibit "B" incorporated into				
3940	this ordinance, (collectively the "Property"),				
41	locally known as 13300 Center Lake Drive, 13100 ½ McCallen Pass, 13112 ½ McCallen				
42	Pass, and 13200 ½ McCallen Pass in the City of Austin, Travis County, Texas and				
43 44	generally identified in the map attached as Exhibit "C" .				
45	PART 3. This ordinance applies to the Parmer Center PDA as shown on the attached				
46	Exhibits "A" and "B".				
47 48	PART 4. Development of the Property is not subject to the 300 unit cap in Exhibit "E",				
49	Section 2, Subsection A in Ordinance No. 990603-92.				
50 51	PART 5. The provisions in Ordinance No. 990603-92, as amended, apply to the Property				
52	except as otherwise provided in this ordinance.				
53 54	PART 6. This ordinance takes effect on , 2021.				
55	ART 0. This ordinance takes effect on, 2021.				
56	PASSED AND APPROVED				
57 58	§ §				
59	, 2021				
60	Steve Adler Mayor				
61 62	WlayOI				
63	A DDD OVED				
64 65	APPROVED: ATTEST: Jannette S. Goodall				
66	City Attorney City Clerk				
67					

LEGAL DESCRIPTION

FIELD NOTES FOR 3.859 ACRES OF LAND OUT OF THE THOMAS C. COLLINS SURVEY NO. 61, TRAVIS COUNTY, TEXAS; BEING A PORTION OF LOT 3, BLOCK "A", TECH.RIDGE SECTION 2, A SUBDIVISION AS RECORDED IN DOCUMENT NO. 201300223 OF THE OFFICIAL PUBLIC RECORDS OF TRAVIS COUNTY, TEXAS, AND A PORTION OF LOT 2B, RESUBDIVISION OF LOT 2, BLOCK "A", TECH.RIDGE SECTION 2, A SUBDIVISION AS RECORDED IN DOCUMENT NO. 201700095 OF THE OFFICIAL PUBLIC RECORDS OF TRAVIS COUNTY, TEXAS; SAID LOT 3 BEING CONVEYED TO TECHRIDGE PLD, L.P. BY SPECIAL WARRANTY DEED RECORDED IN DOCUMENT NO. 2020032150 OF THE OFFICIAL PUBLIC RECORDS OF TRAVIS COUNTY, TEXAS, AND SAID LOT 2B BEING CONVEYED TO CENTERPOINT 99, LTD. BY SPECIAL WARRANTY DEED RECORDED IN DOCUMENT NO. 2018011295 OF THE OFFICIAL PUBLIC RECORDS OF TRAVIS COUNTY, TEXAS; SAID 3.859 ACRES OF LAND BEING MORE PARTICULARLY DESCRIBED BY METES AND BOUNDS AS FOLLOWS AND SHOWN ON THE ATTACHED SKETCH:

BEGINNING at a 1/2-inch iron rod with cap stamped "STANTEC" found on the west line of Lot 2-A, Block "B" of TECH.RIDGE SECTION 1, a subdivision as recorded in Document Number 200800346 of the Official Public Records of Travis County, Texas, at the most easterly northeast corner of said Lot 2B, for the northeast corner and **POINT OF BEGINNING** of the herein described tract;

THENCE, with the east line of said Lot 2B and west line of said Lot 2-A, the following three (3) courses:

- S 07°08'10" W a distance of 110.00 feet to a 1/2-inch iron rod with a cap stamped "BURY & PARTNERS" found for an angle point;
- 2) S 01°00'37" E a distance of 165.03 feet to a 1/2-inch iron rod with a cap stamped "BURY & PARTNERS" found for an angle point; and
- 3) S 07°47'37" E a distance of 105.43 feet to a 1/2-inch iron rod with a cap stamped "BURY & PARTNERS" found for at the southeast corner of said Lot 2B and the northeast corner of said Lot 3;

THENCE, with the east line of said Lot 3 and the west line of said Lot 2-A, the following six (6) courses:

- 1) S 07°47'37" E a distance of 34.52 feet to a 1/2-inch iron rod with a cap stamped "BURY & PARTNERS" found for an angle point;
- 2) S 07°11'44" W a distance of 28.03 feet to a 1/2-inch iron rod with a cap stamped "BURY & PARTNERS" found for an angle point;
- 3) S 14°58'18" E a distance of 470.27 feet to a calculated point for an angle point;
- 4) S 18°10'40" W a distance of 41.23 feet to a 1/2-inch iron rod with a cap stamped "BURY & PARTNERS" found for an angle point;

Exhibit A

- 5) S 28°49'47" W a distance of 118.08 feet to a 1/2-inch iron rod found for an angle point; and
- 6) S 22°13'21" W a distance of 73.52 feet to a calculated point on the northerly right-of-way line of Center Lake Drive (90' right-of-way) at the most southerly southeast corner of said Lot 3, being the southwest corner of said Lot 2-A, for the southeast corner of the herein described tract;

THENCE, with the northerly right-of-way line of said Center Lake Drive, along a curve to the right, an arc distance of 163.56 feet, having a radius of 735.00 feet, a central angle of 12°44'59" and chord which bears N 83°41'49" W a distance of 163.22 feet to a 1/2-inch iron rod with a cap stamped "BGE INC" set;

THENCE, continuing with the northerly right-of-way line of said Center Lake Drive, N 77°19'21" W a distance of 62.38 feet to a calculated point for the southwest corner of the herein described tract;

THENCE, departing the northerly right-of-way line of said Center Lake Drive, over and across said Lot 3 and said Lot 2B, N 08°39'51" E, a distance of 1,091.03 feet to a calculated point for on the common north line of said Lot 2B and south line of said Lot 2A for the northwest corner of the herein described tract;

THENCE, with the common north line of said Lot 2B and south line of said Lot 2A, S 81°19'44" E a distance of 30.49 feet to the **POINT OF BEGINNING** and containing 3.859 acres of land, more or less.

I hereby certify that these notes were prepared from a survey made on the ground by BGE, Inc. under my supervision on December 30, 2019 and are true and correct to the best of my knowledge. Bearing orientation is based on the Texas State Plane Coordinate System, Central Zone, NAD 83. This description may not meet monumentation requirements of Title 22, Part 6, Chapter 138, Subchapter E, Rule 138.85, as it was prepared to be used for zoning case purposes only and shall not be used to convey or establish interests in real property except for those rights associated with said zoning requirements

09/15/2021

Date

Jonathan O. Nobles RPLS No. 5777

BGE, Inc.

101 West Louis Henna Blvd., Suite 400

- 0. 11

Austin, Texas 78728

Telephone: (512) 879-0400

TBPELS Licensed Surveying Firm No. 10106502

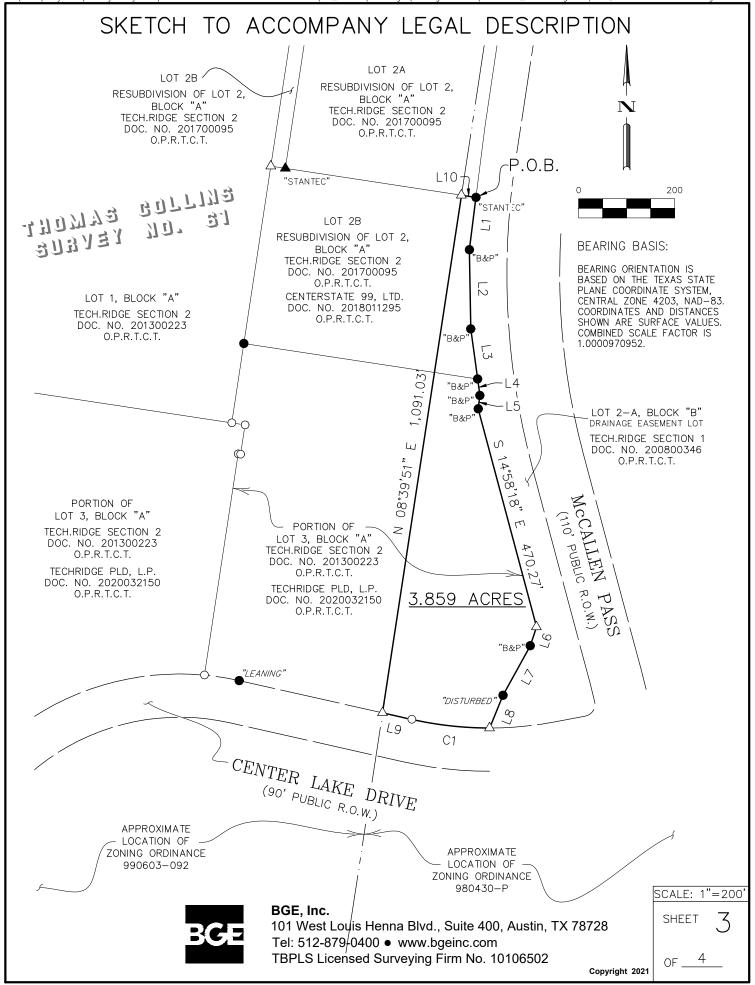
Client: Civilitude

Date: September 15, 2021

Job No.: 5637-02

TCAD No. 0260260209 & 0262260403

Austin Grid: N34



SKETCH TO ACCOMPANY LEGAL DESCRIPTION

LINE TABLE				
NUMBER	DISTANCE			
L1	S 07°08'10" W	110.00'		
L2	S 01°00'37" E	165.03'		
L3	S 07°47'37" E	105.43'		
L4	S 07°47'37" E	34.52'		
L5	S 07°11'44" W	28.03'		
L6	S 18°10'40" W	41.23'		
L7	S 28°49'47" W	118.08'		
L8	S 22°13'21" W	73.52'		
L9	N 77°19'21" W	62.38'		
L10	S 81°19'44" E	30.49'		

CURVE TABLE					
NUMBER	ARC LENGTH	RADIUS	DELTA	CHORD BEARING	CHORD DISTANCE
C1	163.56'	735.00'	12°44'59"	N 83°41'49" W	163.22'

LEGEND

O.P.R.T.C.T. OFFICIAL PUBLIC RECORDS, TRAVIS COUNTY, TEXAS

P.O.B. POINT OF BEGINNING P.O.R. POINT OF REFERENCE

"B&P"● FOUND 1/2-INCH IRON ROD W/"BURY & PARTNERS" CAP

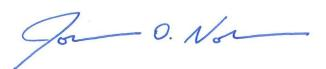
"STANTEC" ● FOUND 1/2-INCH IRON ROD W/"STANTEC" CAP

• FOUND 1/2-INCH IRON ROD

"STANTEC" FOUND MAG NAIL W/"STANTEC" WASHER

SET 1/2-INCH IRON ROD W/"BGE INC" CAP

CALCÚLATED POINT







0

BGE, Inc.

101 West Louis Henna Blvd., Suite 400, Austin, TX 78728 Tel: 512-879-0400 ● www.bgeinc.com

TBPLS Licensed Surveying Firm No. 10106502

SCALE: 1"=200"

SHEET

of <u>4</u>

LEGAL DESCRIPTION

FIELD NOTES FOR 9.651 ACRES OF LAND OUT OF THE THOMAS C. COLLINS SURVEY NO. 61, TRAVIS COUNTY, TEXAS; BEING A PORTION OF LOT 3, BLOCK "A", TECH.RIDGE SECTION 2, A SUBDIVISION AS RECORDED IN DOCUMENT NO. 201300223 OF THE OFFICIAL PUBLIC RECORDS OF TRAVIS COUNTY, TEXAS, AND A PORTION OF LOT 2B, RESUBDIVISION OF LOT 2, BLOCK "A", TECH.RIDGE SECTION 2, A SUBDIVISION AS RECORDED IN DOCUMENT NO. 201700095 OF THE OFFICIAL PUBLIC RECORDS OF TRAVIS COUNTY, TEXAS; SAID LOT 3 BEING CONVEYED TO TECHRIDGE PLD, L.P. BY SPECIAL WARRANTY DEED RECORDED IN DOCUMENT NO. 2020032150 OF THE OFFICIAL PUBLIC RECORDS OF TRAVIS COUNTY, TEXAS, AND SAID LOT 2B BEING CONVEYED TO CENTERPOINT 99, LTD. BY SPECIAL WARRANTY DEED RECORDED IN DOCUMENT NO. 2018011295 OF THE OFFICIAL PUBLIC RECORDS OF TRAVIS COUNTY, TEXAS; SAID 9.651 ACRES OF LAND BEING MORE PARTICULARLY DESCRIBED BY METES AND BOUNDS AS FOLLOWS AND SHOWN ON THE ATTACHED SKETCH:

COMMENCING for POINT OF REFERENCE at a 1/2-inch iron rod with cap stamped "STANTEC" found on the west line of Lot 2-A, Block "B" of TECH.RIDGE SECTION 1, a subdivision as recorded in Document Number 200800346 of the Official Public Records of Travis County, Texas, at the most easterly northeast corner of said Lot 2B;

THENCE, with the common north line of said Lot 2B and south line of Lot 2A, N 81°19'44" W a distance of 30.49 feet to a calculated point for the northeast corner and **POINT OF BEGINNING** of the herein described tract;

THENCE, departing said common line, over and across said Lot 2B and said Lot 3, S 08°39'51" W a distance of 1,091.03 feet to a calculated point on the northerly right-of-way line of Center Lake Drive (90' right-of-way) for the southeast corner of the herein described tract;

THENCE, with the northerly right-of-way line of said Center Lake Drive, N 77°19'21" W a distance of 306.40 feet to a 1/2-inch iron rod found at a point of curvature of a curve to the left;

THENCE, continuing with the northerly right-of-way line of said Center Lake Drive, along said curve to the left, an arc distance of 73.05 feet, having a radius of 563.00 feet, a central angle of 7°26'04" and a chord which bears N 81°00'45" W a distance of 73.00 feet to a 1/2-inch iron rod with a cap stamped "BGE INC" set for the southwest corner of the herein described tract;

THENCE, departing said northerly right-of-way line of Center Lake Drive, over and across said Lot 3, N 08°39'05" E a distance of 466.34 feet to a 1/2-inch iron rod with a cap stamped "BGE INC" set for an exterior corner of the herein described tract;

THENCE, continuing over and across said Lot 3, S 81°31'26" E a distance of 5.17 feet to a 1/2-inch iron rod with a cap stamped "BGE INC" set for an interior corner of the herein described tract;

Exhibit B

THENCE, continuing over and across said Lot 3, N 08°39'05" E a distance of 61.62 feet to a 1/2-inch iron rod with a cap stamped "BGE INC" set for an exterior corner of the herein described tract;

THENCE, continuing over and across said Lot 3, N 81°22'13" W a distance of 28.02 feet to a 1/2-inch iron rod with a cap stamped "BGE INC" set at the southeast corner of Lot 1 Block "A" of said TECH.RIDGE SECTION 2, being an interior corner of said Lot 3, for an exterior corner of the herein described tract;

THENCE, with the common west line of said Lot 3 and east line of said Lot 1, N 08°39'08" E, passing at a distance of 167.48 feet a 1/2-inch iron rod found for the most northerly northwest corner of said Lot 3 and the southwest corner of said Lot 2B, and continuing with the common west line of said Lot 2B and east line of said Lot 1 for a total distance of 541.27 feet to a calculated point for the northwest corner of the herein described tract;

THENCE, departing said common line, over and across said Lot 2B, S 81°19'44" E, passing at a distance of 30.76 feet a mag nail with a washer stamped "STANTEC" found at the southwest corner of Lot 2A of said RESUBDIVISION OF LOT 2, BLOCK "A", and continuing with the common north line of said Lot 2B and south line of Lot 2A for a total distance of 401.73 feet to the **POINT OF BEGINNING** and containing 9.651 acres of land, more or less.

I hereby certify that these notes were prepared from a survey made on the ground by BGE, Inc. under my supervision on December 30, 2019 and are true and correct to the best of my knowledge. Bearing orientation is based on the Texas State Plane Coordinate System, Central Zone, NAD 83. This description may not meet monumentation requirements of Title 22, Part 6, Chapter 138, Subchapter E, Rule 138.85, as it was prepared to be used for zoning case purposes only and shall not be used to convey or establish interests in real property except for those rights associated with said zoning requirements.

09/15/2021

Date

Jonathan O. Nobles RPLS No. 5777

BGE, Inc.

101 West Louis Henna Blvd., Suite 400

Austin, Texas 78728

Telephone: (512) 879-0400

TBPELS Licensed Surveying Firm No. 10106502

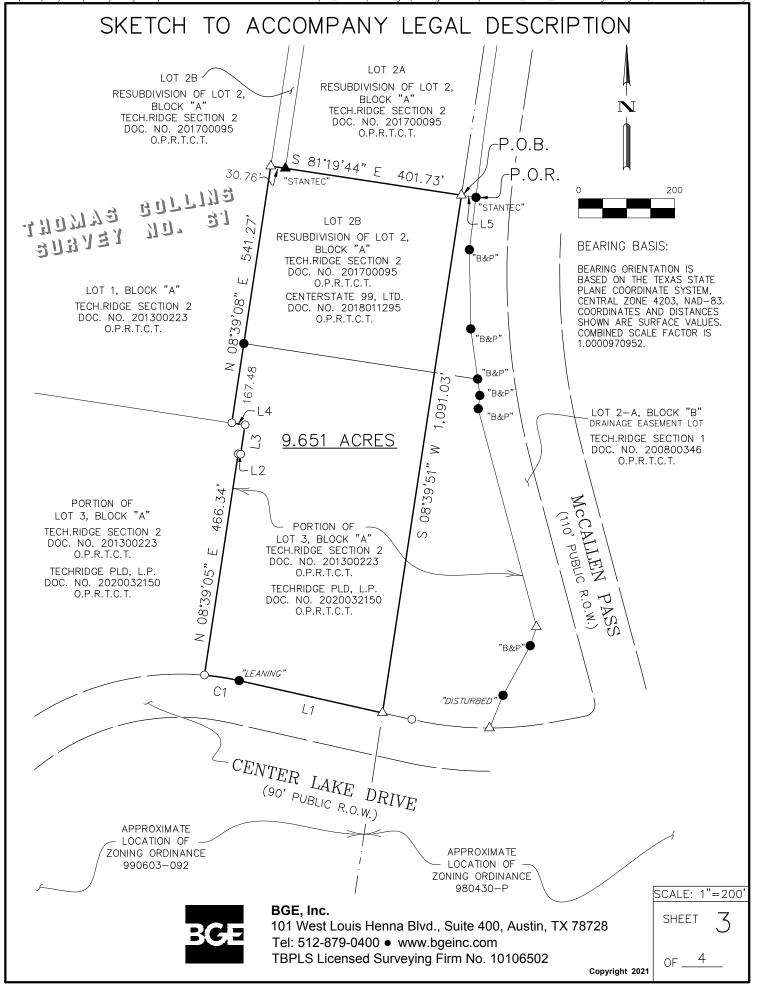
Client: Civilitude

Date: September 15, 2021

Job No.: 5637-02

TCAD No. 0260260209 & 0262260403

Austin Grid: N34



SKETCH TO ACCOMPANY LEGAL DESCRIPTION

LINE TABLE					
NUMBER	BEARING	DISTANCE			
L1	N 77°19'21" W	306.40'			
L2	S 81°31'26" E	5.17'			
L3	N 08°39'05" E	61.62			
L4	N 81°22'13" W	28.02'			
L5	N 81°19'44" W	30.49'			

CURVE TABLE					
NUMBER	ARC LENGTH	RADIUS	DELTA	CHORD BEARING	CHORD DISTANCE
C1	73.05'	563.00'	7°26'04"	N 81°00'45" W	73.00'

LEGEND

OFFICIAL PUBLIC RECORDS, TRAVIS COUNTY, TEXAS 0.P.R.T.C.T.

POINT OF BEGINNING P.O.B. P.O.R. POINT OF REFERENCE

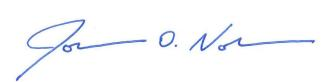
FOUND 1/2-INCH IRON ROD W/"BURY & PARTNERS" CAP "B&P"●

FOUND 1/2-INCH IRON ROD W/"STANTEC" CAP "STANTEC"●

FOUND 1/2-INCH IRON ROD

FOUND MAG NAIL W/"STANTEC" WASHER "STANTEC"▲ SET 1/2-INCH IRON ROD W/"BGE INC" CAP 0 Δ

CALCULATED POINT





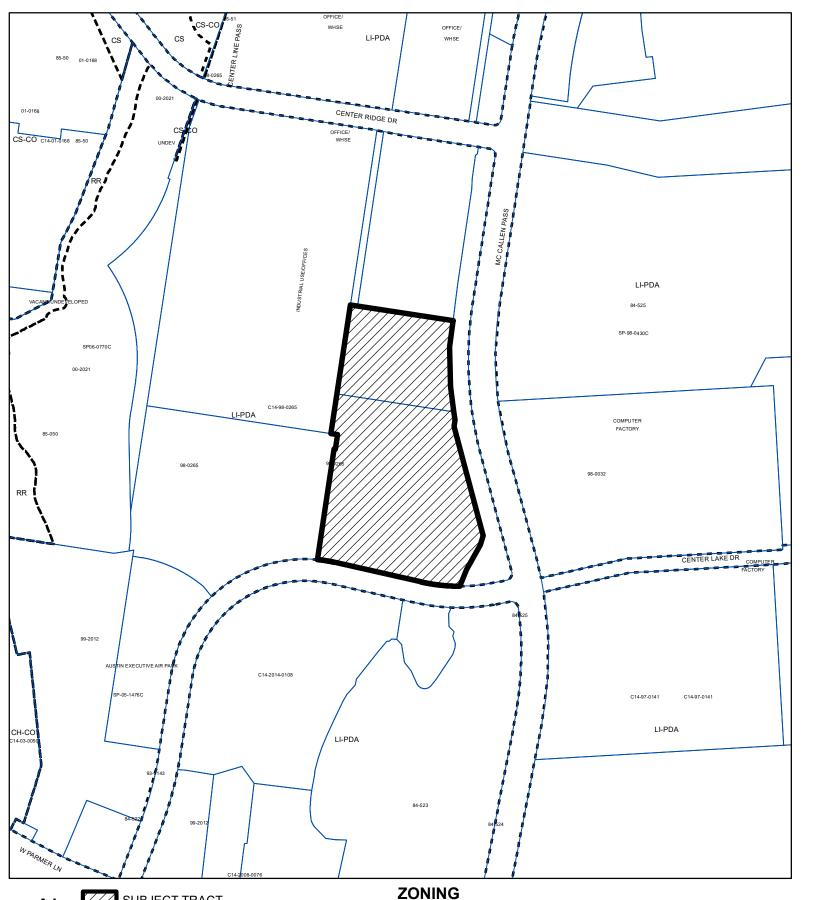


BGE, Inc.

101 West Louis Henna Blvd., Suite 400, Austin, TX 78728 Tel: 512-879-0400 • www.bgeinc.com TBPLS Licensed Surveying Firm No. 10106502

OF _

SCALE: 1"=200'







ZONING CASE#: C14-2021-0080 PENDING CASE

ZONING BOUNDARY

Exhibit C

This product is for informational purposes and may not have been prepared for or be suitable for legal, engineering, or surveying purposes. It does not represent an on-the-ground survey and represents only the approximate relative location of property boundaries.



This product has been produced by the Housing and Planning Department for the sole purpose of geographic reference. No warranty is made by the City of Austin regarding specific accuracy or



Created: 4/21/2021