

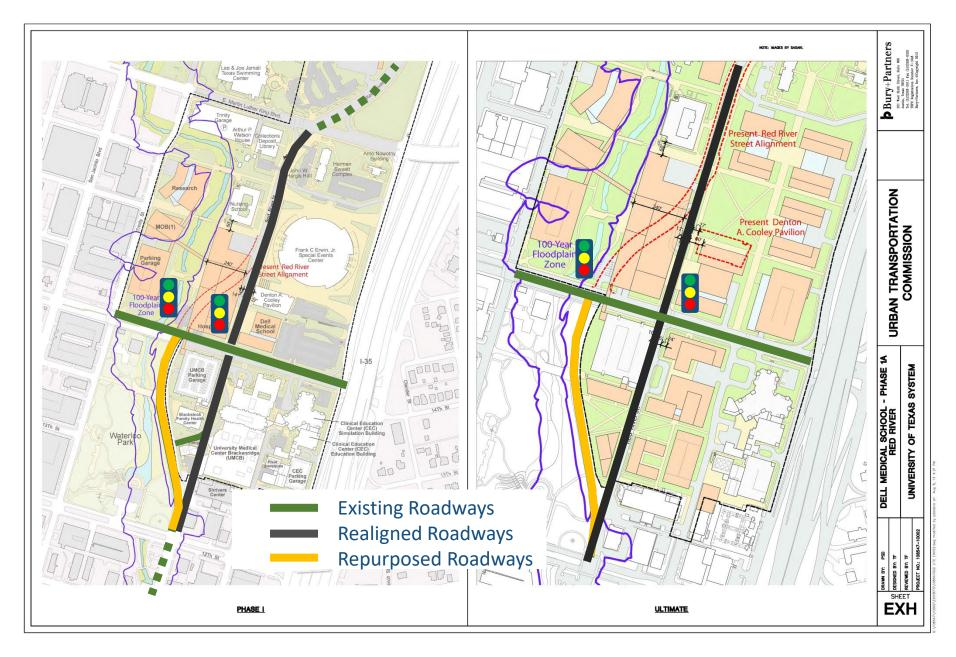
# Red River Street Realignment Update Between 12th to 15th Street





- Accommodate UT Master Plan and Moody Center: Phase 1
- Accommodate Central Health redevelopment: Phase 2

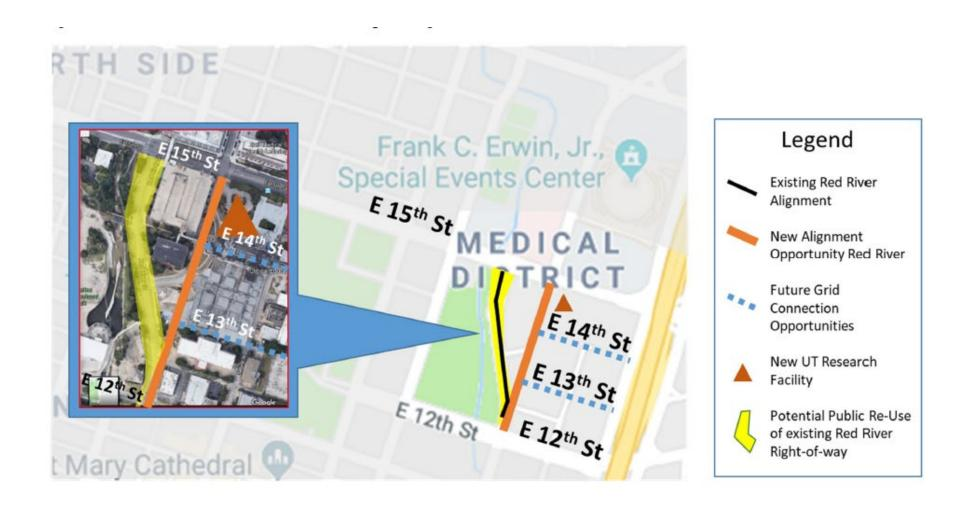






Realignment of Red River 12<sup>th</sup> to 15<sup>th</sup> Street









## **New Red River Alignment**

- Red River Street returned to historic alignment
- Ownership and operation of New Red River remains City of Austin
- New Red River constructed and utilities relocated by CH as part of their Block 164 campus redevelopment
- Achieves a complete street design
  - Transit (enhanced to accommodate future HC routes)
  - Pedestrian (enhanced)
  - Bikes (enhanced)
  - Autos (emphasis reduced)
- Most of Old Red River Street remains City of Austin for future pedestrian plaza/promenade



## New Red River Alignment


- Red River Street returned to historic alignment
- Ownership and operation of New Red River remains City of Austin
- New Red River constructed and utilities relocated by CH as part of their Block 164 campus redevelopment
- Achieves a complete street design
  - Transit (enhanced to accommodate future HC routes)
  - Pedestrian (enhanced)
  - Bikes (enhanced)
  - Autos (emphasis reduced)
- Most of Old Red River Street remains City of Austin for future pedestrian plaza/promenade

## **Next Steps**

- Central Health anticipates completion of Block 164 and New Red River Street construction in spring/summer 2022
- ATD staff to work with Central Health, Waterloo Greenway, other City departments, and public to transition Old Red River Street to a plaza/pedestrian-oriented amenity
- future opportunities to meet ASMP recommendations once ROW is conveyed to the City

## Aerial progress photo of the new paving and striping

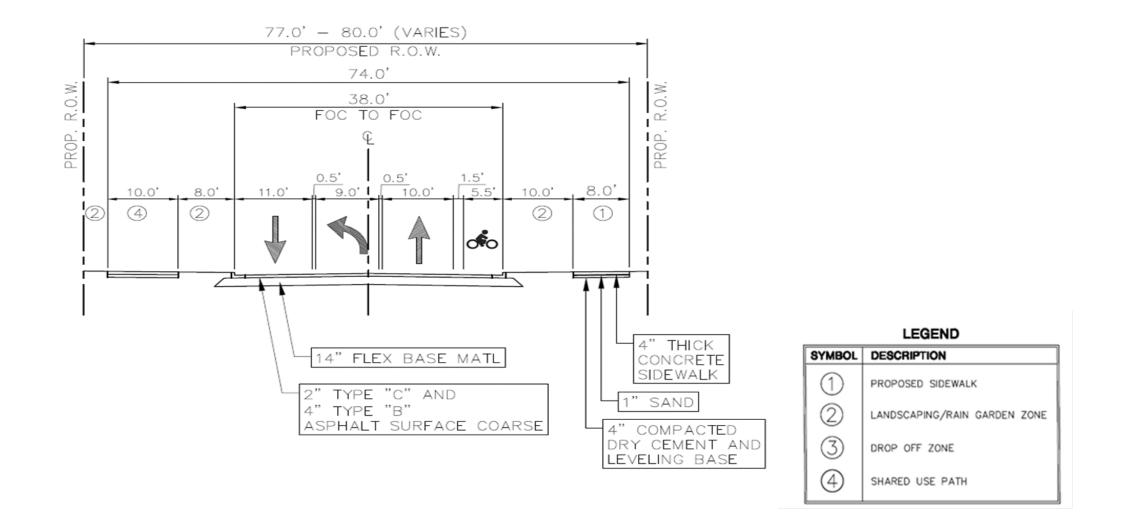




4/8/2022

# Proposed Typical Section From The Approved Site Plan SP-2019-0332D





4/8/2022





### **Future Council Items**

- Approve ROW reimbursement (ORES)
  - Vacation of 0.35 AC of Old Red River ROW to CH
- Approve WPD's \$75k contribution for requested enhanced storm-water drainage

#### **Prior Council Actions:**

- Negotiate & execute approval <u>February 7, 2019</u>
- Statement of Terms approved <u>June 20, 2019</u>
- Right-of-way fee waivers NTE \$3.3M approved <u>December 3, 2020</u>
- Central Health PUD zoning case approved June 10, 2021





### **Future Council Items**


- Approve ROW reimbursement (ORES)
  - Vacation of 0.35 AC of Old Red River ROW to CH
- Approve WPD's \$75k contribution for requested enhanced storm-water drainage

#### **Prior Council Actions:**

- Negotiate & execute approval February 7, 2019
- Statement of Terms approved <u>June 20, 2019</u>
- Right-of-way fee waivers NTE \$3.3M approved <u>December 3, 2020</u>
- Central Health PUD zoning case approved June 10, 2021

## **UT Moody Center**

 UT anticipates reopening the IH-35 SB shoulder for bicycle/pedestrian connectivity around the construction area mid-April





### December 2021



January 2022



December 2021



January 2022

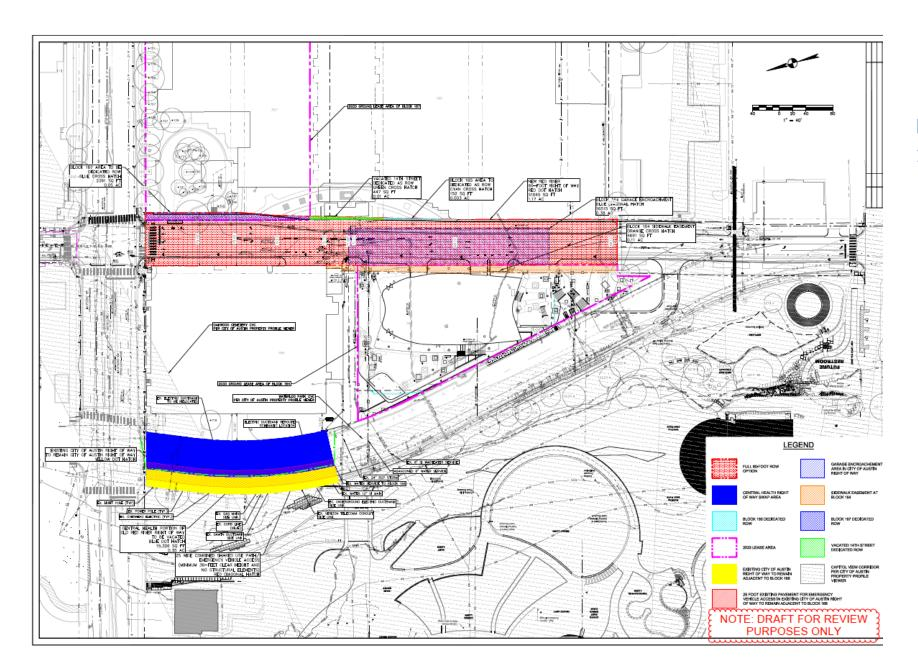


December 2021



Physical improvements will be completed in April/May 2022; closeout and ROW dedication will follow. Legal opening planned for summer 2022.

Bryant Bell, P.E. | Senior Project
Manager | GarzaEMC





## Realignment of Red River 12<sup>th</sup> to 15<sup>th</sup> Street





### Phase I:

Interim Short-Term Public Plaza

Regulate and maintain accessible walkable and shared mobility public plaza

Design and implement collapsible bollard blockade near 12<sup>th</sup> and 15<sup>th</sup> street


Provide emergency vehicle access with an unobstructed ROW width of no less than 25 feet.

Site Systems Assessment of existing infrastructure



TRANSPORTATION

<u>Phase I</u>: Interim Short-Term Public Plaza

















### Phase II:

## Community Engagement Process / Conceptual Design

### **Document Existing Conditions- Collaborate**

- Community engagement #1; collect community and targeted stakeholder input on concerns, desires, and preferences.
- Programming/input session: (1)
   general public, targeted stakeholder
   and city executive input session.

### Design Alternatives - Collaborate

- Community engagement #2; share aesthetic design concepts; development of no more than (3) alternative concepts based on information gathered from community and targeted stakeholder feedback. (1) community and targeted stakeholder input session.

### Design Alternatives - Collaborate

 Community engagement #3; Present draft conceptual plan, collect feedback, and incorporate features into design concept.



### Phase III:

### **Long-Term Public Plaza**

RFP for qualified licensed professionals to provide all necessary planning, design, cost estimating and engineering services necessary to refine conceptual design through PS&E services.





## **Thank You**