URBAN RENEWAL PLAN MODIFICATION # 12

Beginning in late 2018 the Urban Renewal Board of the City of Austin (URB) began working on updating the Urban Renewal Plan for the East 11th and12th Street Urban Renewal Area (URP) and associated Neighborhood Conservation Combining Districts (NCCDs). The purpose of their efforts was to update the URP and streamline the URP and NCCDs and to bring them into alignment.

Attached is the proposed URP as recommended by the Urban Renewal Board at their January 19, 2021 and February 8, 2021 meetings. Major proposed changes include:

- Replacing the existing definitions section which largely pertain to land uses with a Land Use section that mirrors the draft NCCDs.
- Moving most of the existing "project controls" for 22 distinct areas in the URP to the NCCD documents to ensure that the site development standards are in one document.
- Update the process to modify the URP to align with the rezoning process.
- Reorganization of sections that are outdated and adding information about changes to the area since the URP's adoption in 1999.

The URP does adopt the subdistrict boundaries and site development standards of the East 11th and East 12th Street NCCD. For the East 11th Street NCCD, staff's recommendation differs from the URB's only outside of the boundaries of the URP. Therefore, staff suggests no changes to this recommendation.

On June 22, 2021, Planning Commission (PC) recommended the modifications to the URP with one amendment to the vision statement, noted in the draft below. On August 16, 2021, the URB made an official recommendation in response to PC's action. Additionally, the URB made a recommendation on November 15, 2021, related to land uses in response to feedback from stakeholders and legal concerns. These recommendations are attached to the draft below.

DRAFT Recommended by the Urban Renewal Board January 19, 2021

URBAN RENEWAL PLAN

FOR THE

EAST 11TH AND 12TH STREETS URBAN RENEWAL PLAN AREA



East & 12th Street Urban Renewal Boundary

EAST 11TH AND 12TH STREETS URBAN RENEWAL PLAN

0.1

0

Prepared by the City of Austin Neighborhood Housing & Community Development Department March 11, 2020

0.2 Miles

TABLE OF CONTENTS

- **1. Boundary Description**
- 2. History
 - 2.1 Accomplishments
- 3. Vision, Purpose, Authority and Scope
- 4. Redevelopment Strategy
- 5. Applicability of NCCD Controls
- 6. Land Use
- 7. Relocation of Persons, Businesses (including individuals and families, business concerns, and others displaced by the project)
- 8. Duration and Modification Procedures of URP

Appendices:

Appendix A: East 11th and 12th Street Urban Renewal Plan; Amendments Appendix B: East 11th Street and East 12th Street Neighborhood Conservation Combining District (NCCDs); Amendments

Abbreviations commonly used in the document:

URP – Urban Renewal Plan

- URA-Urban Renewal Agency
- ARA Austin Revitalization Authority

Note: Some of the tables and figures from the original 1999 Urban Renewal Plan have been deleted or modified, as they were no longer accurate or relevant. The original plan is available at this website: http://www.austintexas.gov/department/urban-renewal-plan

EAST 11 TH & 12TH STREETS URBAN RENEWAL PLAN (URP)

1. BOUNDARY DESCRIPTION

The formal boundaries of the East 11th and 12th Streets Urban Renewal Area are set forth in the documents listed in Appendix A and the ordinance approving this URP. In general, the boundaries are:

The East 11th Street Corridor, including properties within one-half block of the north frontage of East 11th Street and south frontage of Juniper Street, from Branch Street on the west to Navasota Street on the east; and properties within one-half block of the south frontage of East 11th, from San Marcos Street on the west to Navasota Street on the east.

The East 12th Street Corridor, including properties within one-half block of the north frontage of East 12th and between the IH-35 Northbound Frontage Road on the west to Poquito Street to the east; and properties within one-half block of the south frontage of East 12th Street, from Branch Street on the west to Poquito Street on the east.

2. HISTORY

This East 11th and 12th Streets Urban Renewal Plan ("URP" also referred to as the East 11th and 12th Streets Community Redevelopment Plan or "CRP"), is a comprehensive document defining the official public policy guidelines of the City of Austin (City) for driving public and private redevelopment actions within the East 11th and 12th Streets Urban Renewal Area in compliance with Texas Local Government Code, Chapter 374.

The URP's original conceptual approaches and strategies for the entire Central East Austin area were defined as part of the Central East Austin Master Plan ("Master Plan") prepared in January 1999, by representative members and organizations of the Central East Austin community with the professional and technical assistance of the Crane Urban Design Team and the Austin Revitalization Authority (ARA). The Master Plan provided a general framework for developing the Central East Austin Neighborhood Plan which was adopted by Austin City Council under Ordinance No. 011213-41. Two critical Subareas of the Master Plan are the East 11th and 12th Street Corridors, which were identified to be the location of much of the new commercial/office redevelopment called for in the Master Plan. In November 1997, the City of Austin (City) declared this area to be slum and blighted and designated these corridors as appropriate for an urban renewal project.

Under Chapter 374 of the Texas Local Government Code, the Urban Renewal Agency (URA) and the City are granted a series of redevelopment roles and responsibilities regarding urban renewal areas including approval of projects for compliance with an urban renewal plan and the use of eminent domain powers. As originally adopted in 1999, the URP was intended to identify and implement mechanisms to eliminate the negative forces of urban blight, distress and impaired development within the area and to pursue a

fresh, self-determined vision of Central East Austin as a self-sustaining, progressive community for the 21st century. The overall goals and action priorities of this URP reflected a broad consensus of residents, businesses, property owners, institutions, and community activists. This consensus was the result of substantial cumulative planning and revitalization efforts over a period of three years and has been reconsidered and reestablished through this updated URP.

This URP defines specific redevelopment projects and associated regulatory controls intended to assure quality, compatible, mixed-use development along these critical commercial arteries. The redevelopment process has been guided by the URA consistent with state law, the Master Plan, the URP, and a Development Agreement that was negotiated between the City, URA, and the Austin Revitalization Authority (ARA).

In order to carry out specific redevelopment projects identified in the URP, the City of Austin secured a \$9,035,000 Section 108 Loan Guarantee Assistance Program (Section 108) from the U.S. Department of Housing and Urban Development (HUD) in December 1999.

Also in 1999, the City, the URA and the ARA entered into an Acquisition, Development and Loan Agreement (commonly referred to as the "Tri-Party Agreement") that identified the roles and responsibilities of the City, URA and the ARA as it related to the redevelopment activities of the URP area. This agreement expired in September 30, 2010. The City, in partnership with the URA, is now carrying out the redevelopment activities called for under the URP.

2.1. ACCOMPLISHMENTS

Since the adoption of the 1999 Plan, through efforts of the City of Austin, Urban Renewal Agency and Austin Revitalization Authority the following has been accomplished related to the Plan area:

Historic Preservation

- Haehnal Building located at 1101 East 11th Street
- Arnold Bakery located at 1010 East 11th Street
- Chapman House located at 901 East 12th Street
- Connelly-Yerwood House, a.k.a. the Pink House located at 1115 East 12th Street
- Dedrick-Hamilton House located at 912 East 11th Street: This house along with the African American Cultural and Heritage Facility are the flagship buildings for the African American Cultural and Heritage District.
- Travis County Negro Agricultural Extension Office (a.k.a., Herman-Schieffer House and/or East Room) located at 1154 Lydia Street
- Completion of East Austin Historic Resources Survey (by City of Austin through Hardy-Heck-Moore, Inc.) to identify potentially eligible structures and historic districts in areas including the URP area - copy available at this link: [insert link]
- Support of in-place renovation of historic landmarks in URP area through letter dated April 15, 2019; additional preservation efforts to IQ Hurdle House located at 1416 E 12th Street followed

Infrastructure Improvements – East 11th Street

- Streetscape improvements, i.e. sidewalks, furniture
- Upgraded the water and wastewater lines on East 11th and Juniper streets
- Converted utility and telecommunication lines from overhead to underground

Transportation and Streetscape Improvements – East 11th Street

- Completed streetscaping beautification project including widening of sidewalks, installing decorative light posts, the 11th Street Archway and the Dr. Charles Urdy Plaza that includes a clock tower and a tile mosaic art wall.
- Completed construction of a 10-space community parking facility at 1205 E 11th Street
- Completed construction of a 20-space community parking facility at 1400 E 12th Street

Residential Development – East 11th Street

Juniper Townhomes – Located on the south side of the 1000 Block of East 11th Street, between Curve Street and Olive Street. This project consists of 16 units, two of which are owned by the Austin Housing Finance Corporation and will be sold to households at or below 80% of the median family income (MFI) for the Austin-Round Rock area.

Residential Development – East 12th Street

- 1001-1105 East 12th Street Through a competitive process, the City of Austin sold the lots to the Butler Family Partnership, Ltd. Ten townhomes were constructed. One of the units was sold to a household at or below 80% MFI for the Austin-Round Rock area.
- 1190 -1198 Navasota Street Through a competitive process, the City of Austin sold the lots to the Butler Family Partnership, Ltd. Five townhomes were constructed. One of the units was sold to a household at or below 80% MFI for the Austin-Round Rock area.

Commercial Development – East 11th Street

- Street–Jones and Snell Building Construction– 57,000 SF Office and Retail space (Block 17 on East 11th Street)
 - Total of 50.5 low/mod new jobs
- East Village Lofts Vertical Mixed-Use Project (Block 19 of East 11th Street)
 - Project is a mix of 20 residential lofts and 11 retail and office units.

New Mixed-Use Development – East 12th Street

- 1120 East 12th Street Through a competitive process, the Urban Renewal Agency sold the lots to the Butler Equity Holdings, Ltd. to develop a mixed-use development in July 2015.
 - March 16, 2017 the property was transferred from Butler Equity Holdings, LLC to MSASSI, LLC.
 - March 16, 2017, the property was transferred from MSASSI, LLC to Badger Boulevard, LP. (Entity is now known as The Gilfillan Group.)

- While there is no active development at this site, in public meetings the Gilfillan Group has represented to the URA that it is actively planning for the future development of this and other parcels it owns in and around the URP area.
- 1322-1336 East 12th Street Through a competitive process, the Urban Renewal Agency sold the lots to the Butler Equity Holdings, Ltd. to develop a mixed-use development in July 2015. Ten percent of the residential units will be reserved to be sold to households at or below 80% of the median family income (MFI) for the Austin-Round Rock area.
 - The project is under construction with an estimated project completion time in Summer 2020.

Façade Improvements

- East 11th Street
 - 1115 East 11th Street (Blue Dahlia restaurant)
- East 12th Street
 - 901 East 12th Street (SNAP Management Group, Inc.)
 - 1818 East 12th Street (Mission Possible)
 - 1914 East 12th Street (Ideal Barber Shop and Galloway Sandwich Shop)

Private Investment

Several private developments on both East 11th and 12th Street have been completed, including a boutique hotel, restaurants, a grocery/café, bars and mixed-use developments.

NOTE: It is important to acknowledge that the above accomplishments have been made in the URP area, but also to note the URP area has not yet fulfilled its potential as a mixed-use, urban community. East 11th Street has experienced improvements whereas, East 12th Street still has numerous vacant parcels and/or vacant buildings, and the East 11th and 12th Street corridors remain underutilized and somewhat inconsistent with the community vision. In December 2018, and in support of the URP, the Austin City Council (Council) extended the Urban Renewal Plan's expiration date until 2028. In five years, 2024, the City Manager is to evaluate whether there is continued need for the URP and the URA. The evaluation and recommendation are to be provided to the URA and Council. The URA is also to provide Council with a recommendation. During the ten year extension, the City Manager is to work with the Urban Renewal Agency and other key community partners to carry out the strategies described in the Economic Opportunity and Affordability section in the City's strategic plan (Strategic Direction 2023) Council encouraged the City Manager to include the Office of Performance Management, Neighborhood Housing and Community Development, Planning and Zoning Department, Economic

3. VISION, PURPOSE, AUTHORITY AND SCOPE

VISION

Champion sustainable revitalization reflecting diversity, achieving equity, and preserving East Austin's cultural history.

[Planning Commission recommended vision statement: Champion community-informed, sustainable revitalization through compatible mixed use development that reflects diversity, achieves equity and preserves East Austin's cultural history.]

PURPOSE

Urban Renewal Plan's primary purpose is to eliminate slum and blighting influence within a designated area of the city. This plan will further that purpose by identifying and facilitating the development of mixed-use projects with affordable residential options for the 11° and 12° Street corridors that enhances where people work, live and play (e.g. entertainment) around neighborhood-oriented and pedestrian-friendly retail and office space while taking care to prevent displacement.

AUTHORITY

Under Texas Local Government Code, Chapter 374, Urban Renewal in Municipalities, upon the completion, adoption and recordation of the URP, the URA gains the authority to apply special urban renewal powers and tools to address existing "slum" and/or "blight" conditions which have been found to threaten the public safety, health, and welfare, and which act as impediments to sound private investment, stable property values, and viable conditions for rendering public services. The URA's Board of Commissioners' primary responsibility is to oversee the implementation and compliance of approved Urban Renewal Plans that are adopted by the Austin City Council.

SCOPE

This URP and the public purposes it fulfills extend well beyond the levels of public intervention that can occur through normal City development regulations, housing and community development assistance, or capital improvement programs. Under Texas Local Government Code, Section 374.014(f), the adopted urban renewal plan controls the land use and building requirements applicable to properties within an urban renewal area. If the Urban Renewal Plan is silent to provisions found in other adopted codes, ordinances or regulations of the City of Austin, those development regulations shall control. Where there is conflict between the Urban Renewal Plan provisions found in other adopted codes, or regulations of the City of Austin, the Urban Renewal Plan shall control.

The following is a summary listing of typical local government tools and tactics that are widely employed in responsive, preservation-oriented redevelopment implementation strategies in many local jurisdictions throughout the United States:

a. Urban renewal plan/development controls: These may include: designating areas within the redevelopment area that are set up as zoning districts; reducing land uses that are incompatible with the accepted development standards; restricting parking and access to properties; setting

guidelines which restrict design within the development area; and establishing project review and approval procedures. Actions specifically undertaken by the URB in the past have included:

- i. Reviewing periodically the plan and overlaying regulations, such as Neighborhood Conservation Combining Districts (NCCDs).
- ii. Reviewing requests to modify the URP and making recommendations to Austin City Council relating to such modifications.
- b. **Public improvements and area redevelopment financing:** A varied range of tax-exempt public and private financing mechanisms can be devised to support infrastructure and public facility improvements, property acquisition, site preparation, and other temporary or permanent redevelopment costs. Examples include Section 108 loan funds; G.O. Bonds; and tax-exempt revenue bonds.
- c. **Special private development incentives:** These may include financing, tax, and regulatory incentives linked with economic development, affordable housing, historic preservation and other public contributions keyed to revitalization of a blighted area. As one example, an NCCD is a zoning overlay that modifies zoning requirements in a specific area.
- d. **Property acquisition for public and private re-use sites:** This tool includes options for public acquisition for fair market value (FMV) by negotiated or eminent domain procedures. Special provisions can be designed to encourage private land assembly and/or development project participation by existing property owners and other community-based interests.
- e. **Property disposition and long-term covenants:** Orderly processes of project construction and long-term use agreements can be tailored to circumstances of any project where public development assistance is provided.

The URA desires to continue the consideration of the use of all of these tools, and others, in achieving the vision of this URP in accordance with the general principles of the East 11th and 12th Street Development Strategy conducted in 2012.

The East 11th and 12th Street Development Strategy can be found at this link: http://www.austintexas.gov/sites/default/files/files/Housing/Commercial_Revitalization/Final_11th_1 2th_Street_Technical_Report_-_March_5.pdf

4. REDEVELOPMENT STRATEGY

The previous version of the URP envisioned East 11th Street as a place for higher-intensity, mixed-use development, where new development can build on the historical strengths of the corridor for the creation of a dynamic entertainment/retail/housing area. This included potential hubs and mixed-use

developments for restaurants, nightclubs, clothing stores, antique stores, bookstores, coffeehouses, live-work offices and studios, and other uses.

The East 11th Street corridor has been largely developed since the date of the previous version of the URP adoption, but this URP continues to view this corridor as being appropriate for such developments.

In contrast, East 12th Street was considered to be a more residentially compatible opportunity for neighborhood-based retail, small-scale offices, and housing. Consistency with existing housing was of primary importance, and desired uses and development included professional offices, a laundry, convenience stores, bed and breakfasts, duplexes, and townhomes. The expressed community desire included encouraging as much retail development as possible along East 12th Street.

The East 12th corridor has seen smaller developments since the date of the previous version of the URP adoption, but remains largely undeveloped.

Infrastructure along the East 11th Street corridor has benefited in recent years from City investment in streetscape improvements, utility line burial and water/wastewater line upgrades. The infrastructure along East 12th Street was identified in the 2012 East 11th and 12th Street Development Strategy, Appendix B, as an area in need of improvement for streetscaping, the undergrounding of utilities and upgrades to water/wastewater lines.

5. APPLICABILITY OF NCCD CONTROLS

The previous version of the URP contained several distinct project areas that contained a near lot-by-lot description of development controls, including depictions referred to as "tear sheets" that among other things narrowly described the potential uses of a particular project area or lot. It has been determined that this lot-level of developmental control was far too limiting and confusing and did not encourage development of the URP area. In addition, at the time of the writing of this URP, overlapping developmental controls known as Neighborhood Combining Conservation Districts (NCCDs) are also being modified and updated in consultation with the URA and with local stakeholders. By streamlining the developmental controls under this URP to refer primarily to the NCCDs, the community vision and community input into development will be preserved, while greatly simplifying the process for interested parties to determine what uses and development are permissible throughout the URP area, and for any particular project area or lot.

NCCD's are zoning overlays that modify uses and site development regulations of a base district located in the NCCD in accordance with a neighborhood plan. In addition, the East 11th and 12th Streets NCCD's are zoning tools to implement the East 11th and 12th Street Urban Renewal Plan.

There are currently two NCCD's that contain site development controls that pertain to the URP area the East 11th Street and East 12th Street NCCDs.

This URP adopts, as its site development controls, the site development controls in those NCCDs as they exist on the date of the adoption of the URP. Pursuant to Texas Local Government Code Section 374.014(f), after a city approves an urban renewal plan, the provisions of the plan that relate to the future use of the affected property and the building requirements applicable to the property control with respect to that property, as such, future modifications to the NCCDs (or elimination of the NCCDs) shall not affect this URP unless such modifications are separately adopted as an amendment to the URP. The URP adopts the boundaries of Subdistrict 1 and 2 of the East 11th Street NCCD and the East 12th Street NCCD as they exist on the date of the adoption of the URP for the purpose of applying land use controls outlined in Part 6.

Additional information regarding the NCCDs is in Appendix B, attached hereto.

6. LAND USE

[This section will be updated to align with changes to the land use sections of the draft East 11th and 12th Street NCCDs. This will include adding the addresses all existing single family uses to the "save and except" section.]

Permitted, Conditional and Prohibited Uses

- A. For properties within the East 12th St NCCD:
 - a. Uses listed in the table in this section are only allowed if they are permitted, permitted with conditions, or conditional, in the base zoning district of a property as indicated by the Land Development Code's Zoning Use Summary Table.
 - b. For the uses allowed on properties zoned SF-3, refer to the Land Development Code's Zoning Use Summary Table. The use table in this section does not apply.
- B. In this section, unless provided for elsewhere, uses not listed in this table, or not listed in this table as Permitted (P), Permitted with Conditions (PC), Conditional (C) or Prohibited (-), are prohibited.
- C. Existing uses which are prohibited at the time of the adoption of this URP shall be considered existing non-conforming uses and shall be subject to the City's regulations regarding non-conforming uses. Those uses which are designated as a "save and except" exception in this section shall be considered existing legal conforming uses. The following are the "save and except" exceptions to the Permitted, Conditional, and Prohibited Uses described in the table in this section:
 - 1. A Cocktail Lounge is a permitted use limited to the ground floor of a building located at 1133 E 11th Street, 1104 East 11th Street, 1100 Block of East 11th Street, 900 Block of East 11th St, and 1808-1812 East 12th Street, 1900 East 12th Street, 1906 East 12th Street, 1201 Chicon Street, and 1203 Chicon Street. A cocktail lounge use is otherwise conditional and limited to under 3500 square feet of indoor space on East 12th Street, prohibited except as an accessory use to a hotel/motel use.
 - 1.2.
 - **2.**<u>3.</u> A Funeral Service is an allowed use at 1300 E 12th Street and 1410 E 12th Street.

3.4. A Condominium Residential and/or Townhome is an allowed use at 1001, 1003, 1007, 1009, 1011, 1013, 1015, 1101, 1103 and 1105 East 12th Street.

4.5. Single-Family Attached Residential, Single-Family Residential, Small Lot Single-Family Residential and Two-Family Residential is an allowed use at 1119 East 11th Street and 903, 904, 905, 1201, 1203, 1205, 1209, 1215, 1219, 1301, 1309, 1310, 1315, 1319, 1416, 1501, 1511, 1514, 1517, 1518, 1521, 1601, 1603, 1611, 1615, 1713, 1803 (A&B) East 12th Street, 1196, 1196 1/2, 1197, 1198 and 1199 San Bernard Street, 1194, 1195 ½, 1196 and 1198 Navasota Street.

5.6. A Club or Lodge Use is an allowed use at 1017 East 11th Street and 1704 East 12th Street.

6. Hotel/Motel with ground floor bedroom fronting East 12th Street is an allowed use at 810 and 900 East 12th Street.

Uses	11 th St – Subdistrict 1	11 th St– Subdistrict 2	12 th St	Permitted Conditions and Exceptions		
COMMERCIAL USES						
Administrative and Business Offices	PC	РС	РС	Not allowed on the ground floor of a building fronting East 11 th and 12 th Street		
Art Gallery	Р	Р	Р			
Art Workshop	Р	Р	Р			
Cocktail Lounge	- <u>C</u>	- <u>c</u>	<u>-C</u>	Limited to 3500 SF of indoor space on E 12th		
Food Sales	PC		РС	Only allowed on the ground floor of a building fronting East 11 th Street or 12 th Street		
General Retail Sales (Convenience)	РС		PC	Only allowed on the ground floor of a building fronting East 11 th Street or 12 th Street		
Hotel-Motel	PC	-	РС	Bedrooms may not be located on the ground floor of a building fronting East 11 th Street or 12 th Street.		
Indoor Entertainment	P	-	Р			
Liquor Sales	C	-	С	Limited to 3,000 square feet of gross floor area		
Medical Offices—not exceeding 5,000 sq./ft of gross floor space	PC	Р	PC	Not allowed on the ground floor of a building fronting East 11 th Street or 12 th Street		
Personal Improvement Services	Р	-	Р			
Personal Services	Р	-	Р			
Professional Offices	PC	-	Ρ	Allowed on East 11 th Street on the ground floor of a building with a historic landmark designation and on all other floors in buildings that do		

Uses	11 _{th} St –	11 th St-	12 th St	Permitted Conditions and Exceptions
	Subdistrict 1	Subdistrict 2		P
				not have a historic landmark designation but are allowed on East 12 th Street.
Restaurant (Limited)	PC	-	PC	Only allowed on the ground floor of a building fronting East 11 th Street and 12 th Street
Restaurant (General)	PC	-	РС	Only allowed on the ground floor of a building fronting East 11 th Street and 12 th Street
Special Use Historic	С	С	С	
Theater	РС	РС	Р	Not allowed on the ground floor of a building fronting East 11 th Street
	RESI	DENTIAL U	SES	
Condominium Residential	РС	PC	PC	Not allowed on the ground floor of a building fronting East 11 th Street or 12 th Street.
Group Residential	С	С	Р	
Multi-Family Residential	РС	Р	Р	Not allowed on the ground floor of a building fronting East 11 th Street.
Retirement Housing (Small Site)	Р	Р	-	
Townhouse Residential	-	Р	РС	Not allowed fronting East 11 th or 12 th Street.
Short-Term Rental (STR's)	PC	РС	-	Type 2, Short-term rental is prohibited.
	(CIVIC USES		
College & University facilities	С	С	PC	Only allowed on the second floor of a building.
Community Recreation (Private)	С	С	С	
Community Recreation (Public)	С	С	С	
Congregate Living	С	С	С	
Counseling Services	PC	PC	PC	Not allowed on the ground floor of a building on East 11 th Street or 12 th Street.
Cultural Services	Р	Р	Р	
Day Care Services (General)	С	С	С	
Day Care Services (Limited)	Р	Р	Р	
Family Home	Р	Р	Р	

Uses	11 th St – Subdistrict 1	11 th St– Subdistrict 2	12 th St	Permitted Conditions and Exceptions
Group Home Class I (General)	Р	Р	Р	
Group Home Class I (Limited)	Р	Р	Р	
Group Home Class II	Р	Р	Р	
Guidance Services	РС	PC	РС	Not allowed on the ground floor of a building for East 11 th Street or 12 th Street.
Local Utility Services	Р	Р	Р	
Private Primary Educational Services	С	С	С	
Private Secondary Educational Services	С	С	С	
Public Primary Educational Services	Р	Р	Р	
Public Secondary Educational Services	Р	Р	Р	
Religious Assembly	Р	Р	Р	
Safety Services	С	С	С	
Telecommunication Tower	РС	РС	РС	Prohibited unless located on a rooftop.

7. RELOCATION OF PERSONS, BUSINESSES (INCLUDING INDIVIDUALS AND FAMILIES), BUSINESS CONCERNS, AND OTHERS DISPLACED BY THE PROJECT

If the URA receives Federal funds for real estate acquisition and relocation, the URA shall comply with 24 C.F.R. Part 42, implementing the Uniform Relocation and Assistance and Real Property Acquisition Policies Act of 1970, as amended. The URA may also undertake relocation activities for those not entitled to benefit under federal law, as the URA may deem appropriate for which funds are available. Persons leasing property held for redevelopment (i.e., those tenants who commence tenancy after acquisition by the URA) shall not be eligible for relocation benefits. In the event the URA activities directly result in the displacement of families within the Area, the URA shall relocate such displaced families into decent, safe, and sanitary dwelling accommodations without undue hardship to such families as required by law. For any other activity, the URA will comply with the provisions of the Law regarding relocation benefits

as provided under the Act or the Law. All relocation activities of the URA will be conducted by the City of Austin.

8. DURATION AND MODIFICATION PROCEDURES OF URBAN RENEWAL PLAN (URP)

- A. <u>Termination of URP</u>. The URP and the controls described in Sections 5 and 6 for the URP area shall expire, and no longer be in force or effect, after September 30, 2028. In 2024, the URP will be evaluated to determine if there is a continued need for the URP and the Urban Renewal Agency.
- B. <u>Amendments to the URP</u>. The URP may be modified at any time in the following manner:
 - 1. The amendment proposal shall be submitted to the designated City staff of the Planning Commission and the Urban Renewal Agency (URA).
 - 2. The URA shall submit a written recommendation to the City Council.
 - 3. Planning Commission shall submit a written recommendation to the City Council.
 - 4. Notice of Public Hearing at Planning Commission on the proposed URP amendment will be mailed to all property owners, renters and registered community organizations within 500 feet affected by the proposed amendment.
 - 5. Upon receipt of a recommendation from the URA and the Planning Commission, the City Council shall hold a public hearing related to the proposed amendment.
 - 6. Notice of Public Hearing at Council on the proposed URP amendment shall be published in a newspaper of general circulation three times in advance of the public hearing, in accordance with Chapter 374, Local Government Code.
 - 7. After the public hearing, the City Council will consider the proposed amendment.

APPENDIX A

AMENDMENTS TO THE URP SINCE ADOPTION

Original Plan Adoption: Ordinance Number: 990114-G, Dec. 17, 1999, Prepared on behalf of the Austin Revitalization Authority by Crane Urban Design Group

Plan Modification #1: Ordinance Number, 010802-089, Aug. 3, 2001

Plan Modification #2: Ordinance Number, 030731-049, July 31, 2003

Plan Modification #3: Ordinance Number, 20050407-060, April 7, 2005

Plan Modification #4: Ordinance Number, 20080228-113, Feb. 28, 2008

Plan Modification #5: Ordinance Number, 20081120-104, Nov. 20, 2008

Plan Modification #6: Ordinance Number, 20120426-125, April 26, 2012

Plan Modification #7: Ordinance Number, 20130214-083, Feb. 14, 2013

Plan Modification #8: Ordinance Number, 20131003-098, Oct. 3, 2013

Plan Modification #9: Ordinance Number, 20131017-074, Oct. 17, 2013

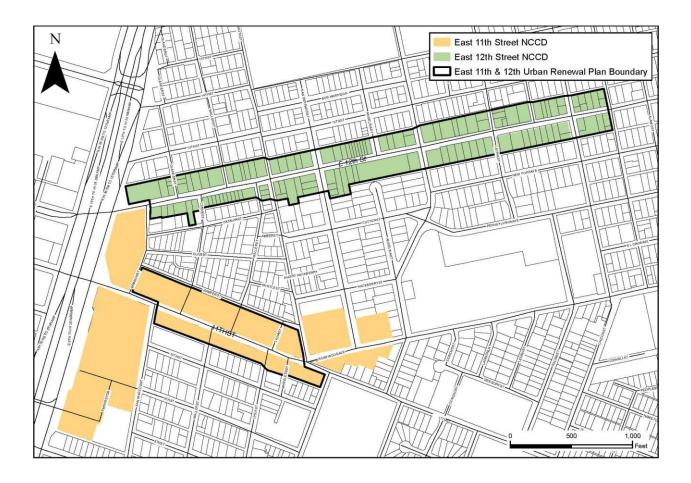
Plan Modification #10: Ordinance Number, 20171109-095, Nov. 9, 2017

Plan Modification #11: Ordinance Number, 20181213-101, Dec. 13, 2018

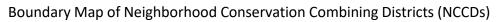
Further information regarding the East 11th and 12th Street Urban Renewal Plan and Amendments, can be found at this link: <u>http://www.austintexas.gov/department/urban-renewal-plan</u>.

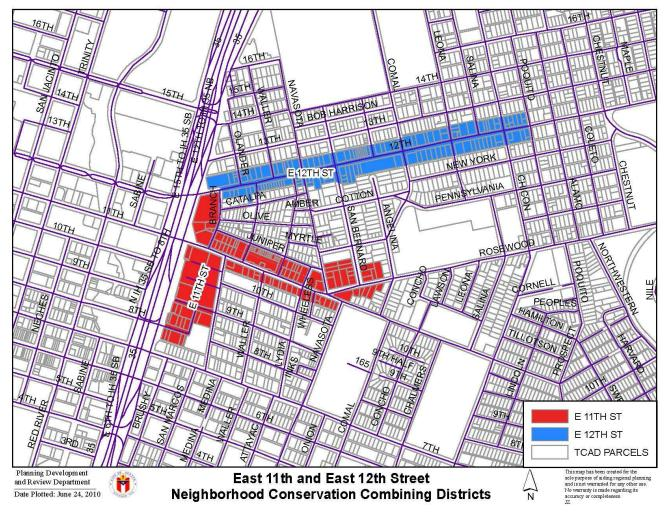
APPENDIX B

Overlay of the Urban Renewal Plan area, Neighborhood Conservation Combining Districts (NCCDs)









East 11th Street NCCD

Original NCCD Adoption: Ordinance Number, 910620-C, June 20, 1991

- Establish Interim Development Controls for Subdistrict 3, Bennett Tract
 - Ordinance Number 000323-20, March 23, 2000
- Extensions for Interim Development Controls, Subdistrict 3, Bennett Tract
 - Ordinance Number, 000518-90, May 18, 2000
 - Ordinance Number, 001012-11, October 12, 2000
 - Ordinance Number, 010118-10, January 18, 2001
 - Ordinance Number, 010322-47, March 22, 2001
 - Ordinance Number, 010503-28, May 3, 2001
 - Ordinance Number, 010524-69, May 24, 2001

Amendment No. 1: Ordinance Number, 010607-23, June 7, 2001 Amendment No. 2: Ordinance Number, 20081211-080, December 11, 2008

See attached Draft East 11th Street NCCD

East 12th Street NCCD

Original NCCD Adoption: Ordinance Number, 20080228-087, February 28, 2008 Amendment No. 1: Ordinance Number, 20081120-101, November 20, 2008 Amendment No. 1: Ordinance Number, 20171109-094, November 9, 2017

See attached Draft East 12th Street NCCD



URBAN RENEWAL BOARD RECOMMENDATION 20210816-2a

Date: August 16, 2021

Subject: Response to Planning Commission Action

Motioned By: Motwani

Seconded By: Tetey

Recommendation

Response to Planning Commission's recommendations on the proposed modifications to the East 11th and 12th Street Urban Renewal Plan and Neighborhood Conservation Combining Districts.

Description of Recommendation to Council

See attached

Vote

For: Escobar, Pierce, Motwani, Tetey, Watson, Bradford

Against: None

Abstain: None

Absent: Skidmore

Attest: Laura Keating

Laura Keating

То:	City Council of Austin
From:	Urban Renewal Board
Date:	August 16, 2021
Subject:	Response to Planning Commission's action on the Urban Renewal Plan and Neighborhood Conservation Combining Districts

The Urban Renewal Board (URB) engaged in a multiyear effort to update the Urban Renewal Plan (URP) and the East 11th and 12th Street Neighborhood Conservation Combining Districts (NCCDs). The goal of this effort was to update the zoning regulations to support the URP and to provide consistency and clarity regarding entitlements. The Board's recommendations were formed with the assistance of consultants, staff, and community input. The following response to the Planning Commission's (PC) amendments to the URP and NCCDs is to provide more background on the URB's recommendations.

• The URB does not support the amended vision statement proposed by PC.

The URB crafted and recommended the following vision statement for the URP:

Champion sustainable revitalization reflecting diversity, achieving equity, and preserving East Austin's cultural history.

While the URB agrees with PC that development should be community informed, compatible, and mixed use and previously considered the inclusion of this language in the vision statement, the URB does not believe this language should be in the vision statement. These elements either are currently addressed directly in the URP and NCCDs or will be included in the strategic plan to be developed by the URB that will drive its future efforts.

• The URB does not support FAR limits for Subdistrict 1, 2, and 3 in the East 11th Street NCCD.

On 11th Street, Council Resolution 20200423-039 directed modifications to the NCCD to both put in place the zoning to support the URP to maximize the value of the Urban Renewal Agency's properties while continuing to promote the vision set by the community and succinctly and clearly communicate property owners' entitlements. The URB considered and accepted the recommendation from staff and consultants that site development standards such as height, setbacks and impervious cover will effectively control the size of development and floor-to-area ratio (FAR) standards are not needed.

- The URB does not support FAR limits for all properties in the East 12th Street NCCD which would be a reduction in entitlements for many properties.
- The URB does not support the reduction of height entitlements for Subdistrict 2 in the East 12th Street NCCD.

On 12th Street, Council Resolution 20210127-054 directed modifications to the NCCD to both update the zoning regulations to ensure consistency with anticipated modifications to the URP and include any additional amendments necessary to succinctly and clearly communicate property owners' entitlements. The URB does not believe a reduction to currently existing height and FAR entitlements recommended by PC aligns with this direction.

• The URB does not support making hotel-motel use conditional in the East 11th and 12th Street NCCD.

The URB refined the list of allowed land uses in the URP and NCCDs to support an active street and uses that serve the community. With respect to hotel-motel uses on 11th Street, the URB accepted the recommendation from staff and consultants that the corridor has developed sufficiently to permit hotel-motel use generally, which will make it consistent with what currently is permitted on 12th Street. Hotel-motel use is currently permitted on 12th Street, and the URB believes that making this use conditional on both corridors does not align with the direction provided under the two Council Resolutions.

• The URB supports PC's recommendation to prohibit liquor sales use in the East 12th Street NCCD.

The original URB recommendation proposed that liquor sales, currently prohibited, be a conditional use on 12th Street. Because the use must also be allowed in the base zoning, only a few properties would be affected. The URB has reconsidered this change and supports liquor sales use remaining prohibited.

• The URB supports PC's intent that all existing single family uses will be able to rebuild with no restrictions.

The URB intended through the "save & except" provision to ensure that all existing single-family houses remain legal and are not subject to non-conforming regulations. The URB supports the PC action to ensure that if existing single-family homes are damaged or destroyed the property owner can rebuild as single-family and that homeowners have the right in perpetuity to use and improve their properties with no limits on value of improvement, repair, rebuild or sale as associated with a single-family use currently.

The URB would respectfully ask City Council to support the Urban Renewal Plan and Neighborhood Conservation Combining Districts as presented by the URB and as reflected above.



URBAN RENEWAL BOARD RECOMMENDATION 20211115-3a

Date: November 15, 2021

Subject: Land Use Regulations in the proposed Urban Renewal Plan and Neighborhood Conservation Combining Districts

Motioned By: Escobar

Seconded By: Watson

Recommendation

See attached letter.

Vote

For: Escobar, Pierce, Skidmore, Motwani, Watson

Against: None

Abstain: None

Absent: Tetey, Bradford

Attest: Laura Keating

Laura Keating

To: Mayor & City Council of Austin

From: Urban Renewal Board

Date: November 15, 2021

Subject: Land Use Regulations in the proposed Urban Renewal Plan and Neighborhood Conservation Combining Districts

The Urban Renewal Board (URB) engaged in a multiyear effort to update the Urban Renewal Plan (URP) and the East 11th and 12th Street Neighborhood Conservation Combining Districts (NCCDs). The Board's recommendations were formed with the assistance of consultants, city staff, and community input.

The URB refined the list of neighborhood-oriented and pedestrian-friendly land uses in the URP and NCCDs to support active streets that serve the community. In response to concerns from stakeholders about the reduction of uses allowed for some properties:

• The Board supports proposed regulations which continue to allow uses that are permitted or conditional under current regulations if they support the goals of the URP.

The URB intended outcome through the "save and except" provision in the proposed URP and NCCDs was for the uses listed by address, including existing single-family houses, to remain legal and not to be subject to non-conforming regulations. In response to legal concerns about this section, City legal is recommending the creation of a new permitted use, "conforming", that will be defined as a use that conformed to the regulations in effect at the time the use was established and existed on the date of adoption of the proposed ordinance.

• The Board supports the most appropriate mechanism to reduce the impact of non-conforming regulations on existing legal uses outlined in the "save and except" provision. This may include but is not limited to, inclusion of the "conforming" land use or other adjustments to the land use charts.

The URB does not see significant value in its holding additional meetings to specifically discuss proposed land use regulations and will defer to Council to identify the best practice strategies regarding the aforementioned changes.

Further, the URB encourages Council to prioritize taking immediate action on changes recommended to the NCCD and URP documents. Additional delays will have a direct impact on the URB's ability to move forward with developing Blocks 16 and 18 and facilitating the spirit of parts of the resolution (no. 20210902-48) recently approved by Council related to the African American Cultural Arts District.