ZONING CHANGE REVIEW SHEET

<u>CASE:</u> C814-2009-0139.03 – Bull Creek PUD Amendment #3 <u>DISTRICT:</u> 10

ZONING FROM: PUD

TO: PUD, to change conditions of zoning

<u>ADDRESS:</u> 5305, 5400, 5404, 5408, 5505 Paradox Cove; 4909, 4915-1/2, 4929 FM 2222 Road

SITE AREA: 54.70 acres

PROPERTY OWNER: David G. Booth, Trustee for the David Booth Revocable Trust

AGENT: Armbrust & Brown, PLLC (David Armbrust)

CASE MANAGER: Wendy Rhoades (512-974-7719, wendy.rhoades@austintexas.gov)

STAFF RECOMMENDATION:

The Staff recommendation is to grant an amendment to planned unit development (PUD) district zoning as outlined in the redlined draft PUD amendment ordinance, and as shown in Exhibit C – the revised Land Use Plan, and supporting Exhibits F, J, K, N, and O. *For a summary of the basis of Staff's recommendation, please see pages 2 - 6.*

ENVIRONMENTAL COMMISSION ACTION:

August 3, 2022: APPROVED AN AMENDMENT TO THE PUD AS THE STAFF RECOMMENDED, WITH ADDITIONAL CONDITIONS:

- 1. INCLUDE LANGUAGE ADDRESSING THE CEF BUFFER, STORMWATER, THAT WAS AGREED UPON BY STAFF, NEIGHBORHOOD GROUPS, AND THE APPLICANT ON AUGUST 3, 2022 SO IT IS REFLECTED IN THE PUD AND SITE PLAN.
- 2. INCLUDE LANGUAGE APPROVED BY STAFF ON AUGUST 3, 2022 PRIOR TO THE ENVIRONMENTAL COMMISSION MEETING TO BE INCLUDED IN THE FORTHCOMING SITE PLAN TO ADDRESS THE CEF INCLUDING ENGAGING GEOTECHNICAL AND STRUCTURAL EXPERTS TO DESIGN THE PROPOSED BUILDING TO THE HIGHEST STANDARD OF CARE FOR THE PRESERVATION AND PROTECTION OF THE CEF.
- 3. INCLUDE THE COMMITMENT TO MEET WITH TXDOT TO FINALIZE CONCERNS REGARDING THE ENTRANCE AND EXIT TO THE PROPERTY.
- 4. INCLUDE LANGUAGE THAT WAS AGREED UPON BY THE NEIGHBORHOOD GROUP, APPLICANT, AND STAFF REGARDING SOUND.
- 5. INCLUDE LANGUAGE TO AGREE TO KEEP THE SHORELINE CLEAN OF TRASH AND PROVIDE RECYCLING OPTIONS THROUGHOUT THE PROPERTY. (PLEASE REFER TO ATTACHMENT A)

6. ENCOURAGE THE APPLICANT TO MEET WITH NECESSARY PARTIES TO ESTABLISH A NO-WAKE ZONE.

July 6, 2022: APPROVED A POSTPONEMENT REQUEST BY THE NEIGHBORHOOD TO AUGUST 3, 2022

[J. BRISTOL; P. BEDFORD -2^{ND}] (9-0) K. RAMBERG; M. SHIERA -ABSENT

May 4, 2022: APPROVED A POSTPONEMENT REQUEST BY THE STAFF [P. BEDFORD; R. SCOTT – 2ND] (10-0) P. THOMPSON – ABSENT

ZONING AND PLATTING COMMISSION ACTION: August 16, 2022:

July 19, 2022: APPROVED A POSTPONEMENT REQUEST BY STAFF TO AUGUST 16, 2022

[H. SMITH; D. KING – 2^{ND}] (7-0) C. ACOSTA, N. BARRERA-RAMIREZ, A. DENKLER, R. WOODY – ABSENT

June 21, 2022: APPROVED A POSTPONEMENT REQUEST BY STAFF TO JULY 19, 2022, BY CONSENT

[H. SMITH; J. KIOLBASSA -2^{ND}] (11-0)

May 17, 2022: APPROVED A POSTPONEMENT REQUEST BY STAFF TO JUNE 21, 2022, BY CONSENT

[B. GREENBERG; C. THOMPSON – 2ND] (7-0) C. ACOSTA – OFF THE DAIS; J. KIOLOBASSA, H. SMITH, R. WOODY – ABSENT

April 19, 2022: APPROVED A POSTPONEMENT REQUEST BY STAFF TO MAY 17, 2022, BY CONSENT

[J. KIOLBASSA; A. DENKLER -2^{ND}] (11-0)

March 1, 2022: APPROVED A POSTPONEMENT REQUEST BY STAFF TO APRIL 19, 2022

[H. SMITH; A. DENKLER – 2ND] (9-0) S. BOONE; R. WOODY – ABSENT

January 18, 2022: APPROVED A POSTPONEMENT REQUEST BY STAFF TO MARCH 1, 2022

[H. SMITH; C. ACOSTA – 2ND] (10-0) R. WOODY – OFF THE DAIS

August 4, 2020: APPROVED AN INDEFINITE POSTPONEMENT REQUEST BY STAFF

[H. SMITH; D. KING – 2ND] (10-0) ONE VACANCY ON THE DAIS

<u>CITY COUNCIL ACTION:</u> To be scheduled

ORDINANCE NUMBER:

ISSUES:

The Applicant has discussed the proposed PUD amendment with Courtyard Homeowners Association, Cat Mountain Homeowners Association, North West Austin Civic Association, and 2222 Coalition of Neighborhood Associations (CONA). Correspondence from neighborhood groups is attached at the back of this report.

The Applicant's team and representatives of the surrounding neighborhood groups are scheduled to meet with TXDoT staff regarding FM 222 access to the site on Thursday, August 11th.

The Applicant is in agreement with the recommendations of Staff and the Environmental Commission.

EXHIBITS AND ATTACHMENTS TO THE STAFF REPORT:

Exhibits A and A-1: Zoning Map and Aerial

Exhibit B: Applicant's Summary Letter; Redlined, draft PUD Amendment Ordinance; Code Comparison Chart, Code Modifications, and Tier 1 / Tier 2 Chart

Revised Exhibits to the PUD:

Exhibit C: Land Use Plan Exhibit F: Restoration Plan and Details Exhibit J: Cut and Fill Exhibit K: Construction on Slopes Exhibit N: Critical Environmental Features Exhibit O: Tree Protection

Attachment A: Environmental Commission support material

Correspondence Received

CASE MANAGER COMMENTS:

The proposed third amendment to the Bull Creek Planned Unit Development (PUD) consists of a single family residence with several accessory structures located at the confluence of Lake Austin and Bull Creek. Access is taken to FM 2222 via two driveways. The driveway on the north side of the property is adjacent to a "Tower" building that functions as security, property management, and guest quarters. The second driveway is approximately mid-point along the FM 2222 frontage and provides access to the residence. There are single family residences across Bull Creek in the Courtyard subdivision to the north (PUD), the Holdsworth Center, a non-profit retreat center is to the south (PUD), and single family residences in the Northwest Hills and Cat Mountain subdivisions are across FM 2222 to the east (SF-2; PUD). *Please refer to Exhibits A (Zoning Map) and A-1 (Aerial View).*

The proposed third amendment to the PUD would allow for conversion of the property to a cultural services use (a museum with exhibition space), which is a type of civic use. Accessory uses to the cultural services use would include an art studio, classroom facilities, meeting space and food services, along with more immediate landscape design improvements. The "Tower" building on the north side of the property may be converted to a caretaker residence or other accessory use. The existing auto court, sports court and barn area on the north side of the property and near the "Tower" building could be converted to an onsite parking area. The existing walkways will be enhanced and additional walkways created to improve accessibility and connectivity between art installations. The Applicant has worked with Austin Transportation Department (ATD) staff to limit traffic to the site to 400 vehicles per day and no more than 100 parking spaces.

Below is a description of the **proposed superiority items** associated with the PUD amendment:

Green Building: All new buildings associated with a cultural services use in the Bull Creek PUD will achieve a two-star or greater rating under the Austin Energy Green Building program using the applicable rating version in effect at the time a rating registration application is submitted for the building. *(Please note that the current green building language in the original PUD was specific to the residential structure previously developed.)*

Open Space: Upon conversion of the Property to a cultural services use, open space within the PUD will exceed 50 percent.

Environment / Drainage:

Compliance with Current Code: After the Property is converted to a cultural services use, the Landowner is required to complete the Restoration Plan and Details as shown in Exhibit F. Except for the relevant regulations and Code modifications included in the PUD amendment ordinance, further development or redevelopment is subject to current Code at the time of site development permit application.

Water Quality: Upon conversion of the Property to a cultural services use, new parking lots and new buildings greater than 8,000 square feet will provide water quality controls, as described in Section 1.6.7 of the Environmental Criteria Manual (ECM) (*Green Storm Water Quality Infrastructure*), to treat 100% percent of the water quality volume required by Code. This may include: rain gardens, vegetative filter strips, pervious pavers, porous pavement, non-required vegetation.

Volumetric Flood Detention: The proposed Habitat Pond as shown on Exhibit C (*Land Use Plan*) and Exhibit F (*Restoration Plan and Details*) will provide an additional 40,000 cubic feet of storage volume for the area, further eliminating direct discharge to Lake Austin.

Trees: Upon conversion of the Property to a cultural services use, twenty (20) large caliper, transplanted Class A trees (predominately Live Oak and Cedar Elm at 8 - 11 caliper inch), and approximately 1,670 caliper inches of canopy trees, and approximately 3,000 more

understory trees and shrubs will be planted as shown in Exhibit O (*Tree Protection*). Approximately 23 existing Pecan and Bur Oak Trees ranging from 7 - 12.75 caliper inches will also be relocated on the Property. Additionally, 75% of native caliper inch will be preserved, to be determined at the time of site plan application. 75% native caliper inch of protected trees and 100% native caliper inch of heritage trees shall be preserved to be determined at the time of site plan application.

All trees will be sourced from nurseries within 300 miles of the site and considered native to the Edwards Plateau or surrounding ecoregions and will be selected from the ECM Appendix N *(City of Austin Preferred Plant List)*, the "Grow Green Native and Adapted Landscape Plants Guide", and/or the lists provided in the Restoration Plan.

Woodland Habitat Enhancements: Upon conversion of the Property to a cultural services use, 7.28 acres of woodland habitat enhancements including 1.20 acres of floodplain forest expansion, 1.10 acres of floodplain forest enhancements, 2.30 acres of lowland woodlands, and 2.68 acres of escarpment woodlands will be provided as shown in Exhibit F.

Porous Pavement: Upon conversion of the Property to a cultural services use, 50% of new walkways outside of the floodplain shall be constructed of porous pavement subject to compliance with Americans with Disabilities Act (ADA) Standards.

Rainwater Harvesting for Landscape Irrigation: One hundred percent (100%) of irrigation water will be alternate water (non-potable) sourced from Lake Austin.

Innovative Measures to Provide Environmental Protection: The existing turf lawn around the main house will be revegetated to a minimum of 52,105 square feet or 1.20 acres of native planting areas.

Additional sustainability facilities on the Property may include but are not limited to solar panels, battery storage, wind appliances, thermal energy, and other components of a microgrid at locations to be determined. Such facilities shall be in compliance with applicable City of Austin requirements.

Proposed code modifications are listed below:

- 1. Section 25-2-491(C) *(Permitted, Conditional, and Prohibited Uses)* is modified to allow cultural services as an additional permitted use of the Property.
- 2. Section 25-2-551(B)(3) (*Lake Austin (LA) District Regulations*) is modified to allow additional improvements within the shoreline setback area including: a habitat pond, artwork and its supporting foundations.
- 3. Section 25-2-897 (*Accessory Uses for a Principal Civic Use*) is modified to allow an art studio, classroom, meeting facility, gift shop, coffee bar, snack shop, and cafeteria, as an accessory use to a principal civic use.

- 4. Section 25-2-1122 (*Floor to Area Ratio of a Nonresidential Building*) is modified to allow artwork and its supporting foundations and buildings associated with the civic use to be excluded from FAR calculations.
- 5. Section 25-2-1124 (*Building Height*) is modified to allow a maximum building height of 35 feet for a civic use and its related accessory uses (*currently limited to 28 feet*). Artwork is excluded from the height limitation.
- 6. Development of the Property shall not be subject to Chapter 25-2, Subchapter E Design Standards and Mixed Use, Section 2.2 (*Relationship of Buildings to Streets and Walkways*), 2.3 (*Connectivity Between Sites*), 2.4 (*Building Entryways*), 2.8 (*Shade and Shelter*), and Article 3 (*Building Design Standards*).
- 7. Section 25-5-81(B) *(Site Plan Expiration)* is modified to allow an expiration date of 10 years after a site plan is approved for a civic use.
- 8. Section 25-6-472(A) Appendix A (*Tables of Off-Street Parking and Loading Requirements*) is modified to require a minimum of 50 parking spaces, but no more than 100 parking spaces, for a civic use and its related accessory uses.
- 9. Section 25-8-261(C) (*Critical Water Quality Zone Development*) is modified to allow the habitat pond, riparian habitat, wetland planting exclosures, existing and proposed guest house, caretaker residence, pervious and impervious walkways, low water crossings, site electrical, weir systems, and artwork and its supporting foundations within the critical water quality zone. This code section is also modified to allow cut and fill as required for the above improvements in accordance with Exhibit J (*Cut and Fill*).
- 10. Expanding upon the existing code modifications referenced in Part 5 Section D(11) of the approved PUD Ordinance No. 20111215-079, Section 25-8-281 (*Critical Environmental Features*) and Section 25-2-282 (*Wetland Protection*) is modified to allow the following improvements within the 150-foot wide setback for the emergent wetland fringe and fringe wetland located within Bull Creek: habitat pond and riparian habitat restoration, artwork and its supporting foundations; pervious and impervious walkways, and the restored existing boat house.
- 11. Section 25-8-341 (*Cut Requirements*) is modified to allow cuts to exceed four feet to allow for the construction of the proposed habitat pond as shown in Exhibit J.
- 12. Section 25-8-342 (*Fill Requirements*) is modified to allow fills to exceed four feet for the construction of the berm as shown in Exhibit J.

BASIS OF STAFF RECOMMENDATION:

1. The proposed zoning should be consistent with the purpose statement of the district sought.

Per the Land Development Code, PUD district zoning was established to implement goals of preserving the natural environment, encouraging high quality, sustainable development and innovative design, and ensuring adequate public facilities and services. The City Council intends PUD district zoning to produce development that achieves these goals to a greater degree than and thus is superior to development which could occur under conventional zoning and subdivision regulations. The PUD provides a canvas for the design of a large scale project, with the end goal to allow flexibility, and also inform and communicate the possibilities for development. Additional effort is required by all parties to ensure that development standards are clear and municipal and citizen needs are addressed. The PUD ordinance and related exhibits are key because once approved, they provide the regulations under which the project will be built, which provides certainty for developers and their agents.

The Bull Creek PUD is comprised of approximately 54 acres of land fronting on Bull Creek and Lake Austin. PUD zoning is in keeping with the purpose statement of the district to preserve the natural environment, encourage high quality development, and innovative design.

2. Zoning should allow for a reasonable use of the property.

The proposed PUD amendment still offers a development on the subject property that can create a distinct space that complements its unique location on Lake Austin and Bull Creek. It involves a change in land use from a residential project to a cultural services use, enhances the environmental features on the property and limits daily vehicular traffic to the site.

	ZONING	LAND USES
Site	PUD	Single family residence and several accessory uses
North	PUD (Across Bull	Single family residences in the Courtyard subdivision
	Creek)	
South	PUD	Holdsworth Center, a non-profit retreat center dedicated to training and leadership development for public educational facilities
East	SF-2; PUD	Single family residences in the Northwest Hills and Cat Mountain subdivisions
West	Lake Austin	Not applicable

EXISTING ZONING AND LAND USES:

NEIGHBORHOOD PLANNING AREA: Not applicable

TIA: Waiver approved by Austin Transportation Department staff in February 2022

WATERSHEDS: Bull Creek Watershed; Lake Austin Watershed – Water Supply Suburban

CAPITOL VIEW CORRIDOR: No

HILL COUNTRY ROADWAY: Yes, Low Intensity

SCHOOLS:

Highland Park Elementary School Lamar Middle School McCallum High School

COMMUNITY REGISTRY LIST:

- 53 Northwest Austin Civic Association 157 Courtyard Homeowners Association
- 245 Cat Mountain Homeowners Association
- 416 Long Canyon Phase II & III Homeowners Association
- 425 2222 Coalition of Neighborhood Associations, Inc. 475 Bull Creek Foundation
- 511 Austin Neighborhoods Council 605 City of Rollingwood

742 – Austin Independent School District 943 – Save Our Springs Alliance

- 1228 Sierra Club, Austin Regional Group 1363 SEL Texas
- 1424 Preservation Austin
- 1507 NW Austin Neighbors
- 1530 Friends of Austin Neighborhoods
- 1596 TNR BCP Travis County Natural Resources 1603 Westminster Glen HOA
- 1616 Neighborhood Empowerment Foundation 1774 Austin Lost and Found Pets

AREA CASE HISTORIES:

NUMBER	REQUEST	COMMISSION	CITY COUNCIL
C814-2017-0024 -	LA; SF-2 to	To Grant PUD	Apvd PUD as
Holdsworth Center	PUD for a 44.17	including the	Commission
PUD – 4907 FM	acre non-profit	Transportation Demand	recommended
2222 Rd	retreat center	Management (TDM)	w/revised and new
	dedicated to	program,	conds relating to
	training and	improvements to RM	development of the
	leadership	2222 as agreed to with	property, Heritage
	development	TXDoT, and	trees, establishment
	Texas public	prohibiting hotel-motel	and use of the public
	school districts	use	access easement along
			RM 2222, defining and
			monitoring vehicular
			trips, requiring a new
			TDM program upon
			transfer of the
			Property, compliance
			with the TDM
			program, clarifying
			lighting language,
			adding property lines
			to fence requirements,
			requiring an

			ornamental fence on RM 2222 and installation criteria, and restricting sound amplification (12-14-2018).
C814-74-005 – Cat Mountain Villas – Lookout Mountain Drive at FM 2222 Rd	SF-3 to PUD for 372 single family detached and attached units w/common space and amenities	To Grant	Apvd (11-13-1975).

RELATED CASES:

City Council approved the Bull Creek PUD which consists of one single family residence with several accessory structures in July 2010 (C814-2009-0139). Note that PUD zoning does not include the additional 17.23 acres that was conveyed to the Owner in 2015 and is inundated by the Lake Austin and Bull Creek. The first amendment to the PUD related to tree protection was approved administratively in April 2011. The second amendment added a 0.83 acre tract known as the Tower Lot to the PUD and was approved by Council on December 15, 20112 (C814-2009-0139; C814-2009-0139.01; C814-2009-0139.02).

ADDITIONAL STAFF COMMENTS:

Inclusive Planning

This property is located on the northeast side of Bull Creek and the Colorado River, and to the west of FM 2222. The subject area is not located within the boundaries of a small area plan, an Activity Center or Activity Corridor. The project area 54.7 acres in size and contains one large single family house and several accessory buildings. This is a third amendment to an existing PUD and calls for the approval of art exhibition space, several accessory structures (several that are pre-existing) and additional landscaping to augment the existing single-family compound.

Imagine Austin

There are no Capitol Metro transit stops, bike lanes or public sidewalks located within a mile of this site.

Based upon the scale of the proposed and existing improvements in relation to the 54.7 acres site, and the property not being located along an Activity Corridor or Center, this PUD amendment is beyond the scope of policies of the Imagine Austin Comprehensive Plan.

Drainage

The developer is required to submit a pre- and post-development drainage analysis at the subdivision and site plan stage of the development process. The City's Land Development Code and Drainage Criteria Manual require that the Applicant demonstrate through engineering analysis that the proposed development will have no identifiable adverse impact on surrounding properties.

Environmental

Please refer to Attachment A (Environmental Commission support material).

Floodplain

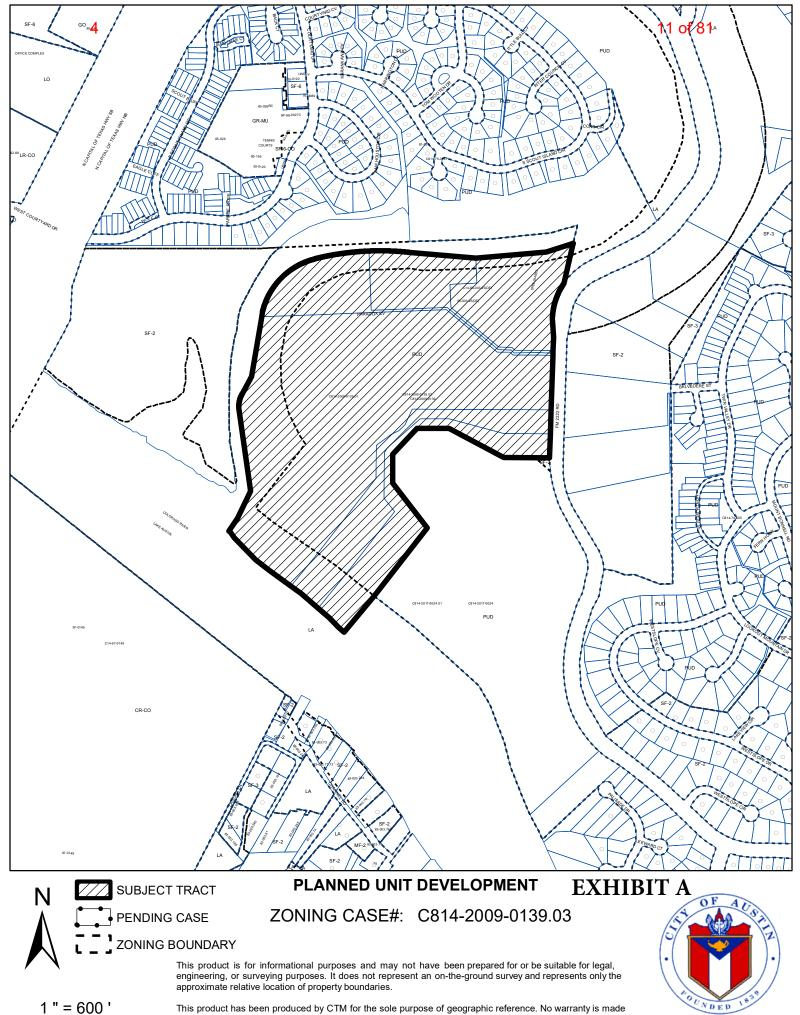
The location of the PUD zoning case is on Lake Austin near the confluence of Bull Creek. The Applicant is not requesting any code modifications regarding floodplain ordinances. The Applicant has stated in the superiority table that there will be no modification to the existing 100-year floodplain.

Impervious Cover

The proposed maximum percentage of impervious cover is 20% on a net site area basis.

Austin Water Utility

No comments on PUD amendment.



This product has been produced by CTM for the sole purpose of geographic reference. No warranty is made by the City of Austin regarding specific accuracy or completeness.



ARMBRUST & BROWN, PLLC

ATTORNEYS AND COUNSELORS

100 CONGRESS AVENUE, SUITE 1300 AUSTIN, TEXAS 78701-2744 512-435-2300

FACSIMILE 512-435-2360

David Armbrust (512) 435-2301 darmbrust@abaustin.com

10 .--

4

February 4, 2020

VIA HAND DELIVERY

Jerry Rusthoven Assistant Director City of Austin Planning and Zoning Department 505 Barton Springs Road, 5th Floor Austin, Texas 78704

> Re: PUD Amendment Application #3 for the Bull Creek PUD; C814-2009-0139 (the "Application")

Dear Mr. Rusthoven:

This Application is submitted to amend Ordinance 20111215-079, associated with zoning case C814-2009-0139, for property located at 5305, 5400, 5404, 5408, 5505 Paradox Cove and 4909, 4915 1/2, 4929 FM 2222 Road (the "Property") to allow civic and cultural uses as well as other related modifications to the existing PUD. The Property is \pm 71.931 acres of land, of which, only \pm 54.70 acres are included in this Application (\pm 17.231 acres are submerged under Lake Austin and Bull Creek). The Property is currently used as a single-family residence and ancillary uses.

The Holdsworth Center is currently under construction adjacent to the Property. The Holdsworth Center includes numerous structures that are visible from many areas of the Property. In order to maintain and enhance the sense of serenity that currently exists on the Property, the Application proposes to incorporate some immediate landscape design improvements, such as the following:

- 1. A wet pond on the southern portion of the Property. The pond will serve as both an aesthetic and environmental amenity and will serve as a migratory habitat for wildlife.
- 2. The material generated from the construction of the wet pond will be used to construct two berms to screen the Property from the Holdsworth development. These berms will average 6-ft to 8-ft in height and will then be landscaped.

In addition to the landscape improvements, this amendment includes the ability to convert the Property in the future to a civic use to accommodate a public art and exhibition {W0946380.2}

ARMBRUST & BROWN, PLLC Page 2

14 ...

4

space. At some point in the future, the owner intends to gift the Property to be used for cultural services and exhibition space. Improvements associated with the conversion of the Property to a cultural services use include, but are not limited to:

- 1. The construction of a new building for uses that may include, but are not limited to, an art studio, classroom facilities, meeting space, food services, and restrooms.
- 2. The existing auto court, sports court, and barn parking area will be modified to accommodate onsite parking spaces.
- 3. Existing walkways will be enhanced and new walkways will accommodate accessibility requirements and provide paths connecting art pieces.

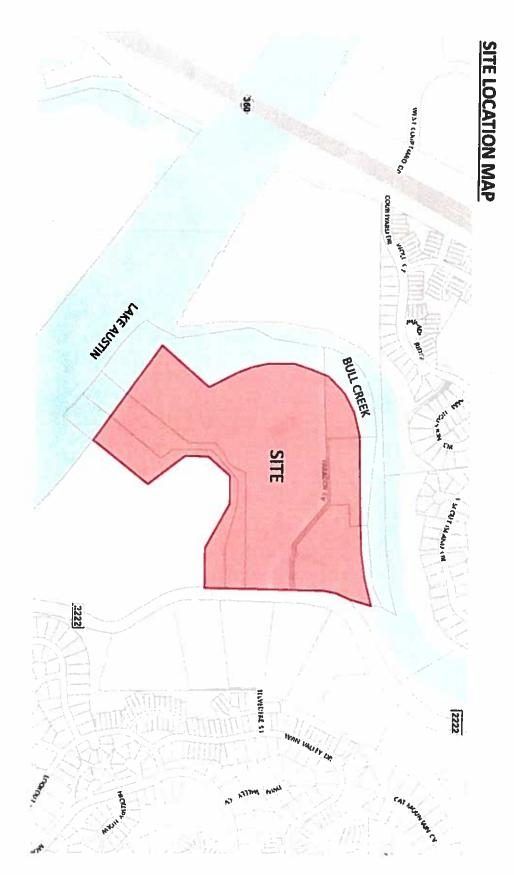
The owner is sensitive to the concerns of residents in the vicinity as well as traffic safety issues relative to FM 2222. The owner intends to work with the City and other interested parties to address screening, lighting, noise, and limitations on roadway access as well as other issues.

Enclosed with this Application are the corresponding exhibits we intend to modify that reflect the changes required to allow the immediate improvements to be constructed and the future conversion of the Property to a civic use. Thank you for your time and consideration of this matter. If you have any questions, comments, or need additional information, please do not hesitate to contact me at (512) 435-2301.

Respectfully,

id Armbrust

cc: Amanda Morrow Amanda Surman Mickey Jamail Scott Smiley Daniel Woodroffe



16 of 81

ORDINANCE NO. 20111215-079

AN ORDINANCE AMENDING ORDINANCE NO. 20100729-120 TO INCREASE BY 0.83 ACRES THE BOUNDARIES OF THE PROJECT KNOWN AS THE BULL CREEK PLANNED UNIT DEVELOPMENT PROJECT AND REZONING THE 0.83 ACRES FROM INTERIM-LAKE AUSTIN RESIDENCE (I-LA) DISTRICT TO PLANNED UNIT DEVELOPMENT (PUD) DISTRICT; MODIFYING THE LAND USE PLAN, REZONING AND CHANGING THE ZONING MAP FROM PLANNED UNIT DEVELOPMENT (PUD) DISTRICT TO PLANNED UNIT DEVELOPMENT (PUD) DISTRICT TO PLANNED UNIT DEVELOPMENT (PUD) DISTRICT FOR THE PROPERTY LOCATED AT 4909, 4923, 4925, AND 4929 FM 2222 ROAD.

BE IT ORDAINED BY THE CITY COUNCIL OF THE CITY OF AUSTIN:

PART 1. Bull Creek Planned Unit Development ("Bull Creek PUD") is comprised of approximately 55 acres of land located generally in the 4900 block of FM 2222 Road in Travis County and more particularly described by metes and bounds in the land use plan incorporated into Ordinance No. 20100729-120 (the "Original Ordinance") as approved July 29, 2010.

PART 2. The zoning map established by Section 25-2-191 of the City Code is amended to change the base district from planned unit development (PUD) district to planned unit development (PUD) district on the property described in the Original Ordinance and as Tract One below, and to change the base district from interim-Lake Austin residence (I-LA) district to planned unit development (PUD) district on the property being added as Tract Two to the Bull Creek PUD, as follows:

Tract One: Approximately 53.8741 acres in Travis County, consisting of two tracts of land and being more particularly described in Exhibit "A" incorporated into this ordinance; and

Tract Two (the "Tower Lot"): A 0.83 acre tract being all of Lot 2, Bull Creek Road Subdivision, a subdivision in Travis County, Texas, according to the map or plat of record in Volume 28, Page 17, of the Plat Records of Travis County, Texas (collectively, the "Property"),

locally known as 4909, 4923, 2925, and 2929 FM 2222 Road, in the City of Austin, Travis County, Texas, and further described in Zoning Case No. C814-2009-0139.02, on file at

5505 Paradox Cove,

4

the Planning and Development Review Department, and generally identified the map attached as Exhibit "B".

PART 3. This ordinance and the attached Exhibits "A" through "O" are the amended land use plan ("Bull Creek Land Use Plan") for the Bull Creek PUD and amends the Original Ordinance. Development of and uses within the Bull Creek PUD shall conform to the limitations and conditions set forth in this ordinance and in the attached Bull Creek Land Use Plan. If this ordinance and the attached exhibits conflict, this ordinance controls.

PART 4. The attached exhibits are incorporated into this ordinance in their entirety as though set forth fully in the text of this ordinance. The exhibits are as follows:

- Exhibit A: Description of Property: Tracts One and Two
- Exhibit B: Amended Zoning Map
- Exhibit C: Amended Land Use Plan
- Exhibit D: Amended Notes Residential Notes
- Exhibit X F Ecological Preservation/Rehabilitation Plan Restoration Plan
- Exhibit F: Constructed Habitat for Migratory Waterfowl Plan
- Exhibit G: Amended Green Building & Environmental Benefits (G-1, G 2, G- 3)

Exhibit E: Civic Notes

- Exhibit H: Artwork
- Exhibit I: Swim Pier
- Exhibit J: Environmental Modification Plan Cut & Fill
- Exhibit K: Environmental Modification Plan Construction on Slopes
- Exhibit L: Amended Slope Analysis (L -1, L 2)
- Exhibit M: Driveway Details
- Exhibit N: Amended Critical Environmental Features (N-1)
- Exhibit O: Amended Tree Protection (O 1, O- 2)

PART 5. In accordance with Chapter 25-2, Subchapter V, Article 2, Division 5 (*Planned Unit Developments*) of the Code, the Bull Creek PUD development shall comply with the requirements for a PUD, except as otherwise modified by this ordinance.

- A. Use Regulations.
 - 1. Except as otherwise provided in this ordinance the Property is subject to Lake Austin residence (LA) district permitted and conditional uses and site development regulations.
 - 2. Crop production use and urban farm use are additional permitted uses of the Property.

4

Cultural Services use is a by-right permitted use of the Property.

4.

3.

4

Section 25-2-863 (C) (*Urban Farms*) of the Code is modified to allow an urban farm on a site greater than five acres.

Section 25-2-893 (C) (Accessory Uses for a Principal Residential Use) of the Code is modified to allow two guest houses. <u>The structure</u> on the Tower Lot may be used as a guest house, in addition to the two guest houses on the Tract One property. Upon conversion of the Property, the guest houses may be converted to a civic use.

6. 🗙

1.

Section 25-2-900 (*Home Occupations*) of the Code is modified so that only the following home occupation regulations apply: a) a home occupation may occur within the primary residence, <u>the Tower Lot</u>, or accessory structures, and b) a home occupation may include the occupant of the primary residence and staff assisting with property and household management, domestic service household maintenance (interior and exterior), landscaping, security, bookkeeping, and personnel working for the owner or owner's nonprofit foundation. Please reference the following page for additional sections added to Part 5. Section A.

- B. Zoning and Site Development Regulations.
- 20 percent.

With the addition of the Tower Lot, the maximum impervious cover is $\frac{15 \text{ percent.}}{14}$ [14] percent. Section 25-8-64 (*Impervious Cover Assumptions*) of the Code is modified to allow impervious cover to be calculated over the entire Property and not on a lot by lot basis.

- Section 25-2-551(B)3(X) (Lake Austin (LA) District Regulations) of the Code is modified to allow additional improvements within the shoreline setback area as shown on Exhibits C and J. These improvements may include a constructed habitat for migratory waterfowh, decks, trails, impervious walks, boardwalk, terraces, skyspace structure, site electrical, weir system, berms, swimming area, and related improvements. Maintenance and remodel of existing swimming area, boat docks, walkways, and associated facilities is allowed. artwork and their supporting foundations, (E)(2)
 - 3. Section 25-2-551(B) (5) (Lake Austin (LA) District Regulations) of the Code is modified to allow development of a guest house and recreation building on limited gradients that exceed 35 percent in accordance with Exhibit K.

Additional Use Regulations:

Add new Part 5. Section A(7):

7. Section 25-2-897 (*Accessory Uses for a Principal Civic Use*) of the Code is modified to allow an art studio, classroom, meeting facility, gift shop, coffee bar, snack shop, and cafeteria as an accessory use to a principal civic use.

Add new Part 5. Section A(8):

8. Upon conversion of the Property to a civic use, any structure, including the parking areas located on the Property may be used for a civic use.

- Section 25-2-492 (*Site Development Regulations*) of the Code is modified to allow interior side yard setbacks to be zero feet.
- 6.

X

4

- Section 25-2 Subchapter F: Residential Design and Compatibility Standards, 2.5 (*Side Yard Setbacks*) and 2.6 (*Setback Planes*) of the Code are modified to allow interior side yard setbacks to be zero feet and interior lot line setback planes not to apply.
- C. Hill Country Roadway.
 - 1. The PUD shall comply with the Hill Country Roadway Ordinance except as shown in this Subsection C.
 - a) Section 25-2-1122 (Floor to Area Ratio of a Nonresidential Building) of the Code is modified to allow compliance with Exhibit K for construction on slopes. Artwork and its supporting foundations, and buildings associated with the civic use shall be excluded from FAR Calculations.
 - b) Section 25-2-1123 (Construction on Slopes) of the Code is modified to allow construction of the guest house to comply only with Exhibit K.
 - c) Section 25-2-1126 (*Building Materials*) of the Code is modified to allow reflective and non-native building materials for structures built 100 feet behind a 10-foot high masonry wall that is constructed 100 feet from the right-of-way of FM 2222 Road. A vegetative buffer with native plants and trees shall be provided as additional screening.
 - d) A 100-foot wide vegetative buffer shall be provided and maintained along the property line adjacent to the FM 2222 right-of-way. At approximately the 100-foot setback line a 10-foot high wall or fence shall be constructed for visibility and sound attenuation. Additional native trees will be planted to supplement the existing native vegetation. Entryway features are allowed within the setback in the vicinity of the driveways.

including, but not limited to, monument signs, artwork, lighting, and flag poles,

e) At least 40 percent of the site within the Hill Country Roadway 1000 foot setback area shall be left in a natural state, except for vegetative management activities in accordance with a) the existing wildlife management plan approved by the Travis County

21 of 81 4 Appraisal District for the property and, b) the Ecological Conservation and Preservation Plan outlined in Exhibit **X** of this ordinance. Please reference the following page for additional sections added to Part 5. Section C(1). 2. The City acknowledges and agrees that the existing building on the Tower Lot is a legal noncomplying structure, and as such, shall be AND THE RESTORED subject to applicable City Code provisions. EXISTING BOAT HOUSE D. Environmental Regulations. 1. Development of the Property shall comply with the criteria, plans, or requirements as written or illustrated on Exhibits D, E, F, G, J, K, L, N, and O. 2. Section 25-8-261(C) (Critical Water Quality Zone Development) of the Code is modified to allow the following improvements within the , Habitat Pond, Riparian critical water quality zone as shown on Exhibit C and described in Habitat, Exclosures. Existing and Proposed Exhibit J: Guest House, Caretaker Residence a) migratory bird habitat, birdbath facilities, decks, levees, trails, sidewalks, boardwalk, remnant foundation, terraces, skyspace structure, security equipment, wiring, swimming area, and related pervious & impervious walkways, low water facilities; crossing artwork and its site electrical, weir supporting foundations, system. b) maintenance and remodel of existing swimming area, boat docks, walkways, and terraces; and c) cut and fill as required for the above improvements in accordance with Exhibit J. 3. Section 25-8-281(B) (Critical Environmental Features) of the Code is modified to allow critical environmental features ("CEF") to be located on a residential lot. 4. Section 25-8-281(C) (Critical Environmental Features) of the Code is modified to provide buffer requirements for the CEFs on the Property in accordance with Exhibit N. 5. For the purposes of calculating impervious cover for the Property, walkways built in accordance with the pervious walkways detail provided in Exhibit F shall be counted as pervious cover and shall satisfy the requirements outlined in Section 1.6.7 of the ECM. Page 5 of 9

Additional **H**ill Country Roadway Regulations:

Add new Part 5. Section C(1)(f):
f) For a civic use and its related accessory uses, the maximum building height shall not exceed 35 feet. Artwork is excluded from the height limitation.

5. Sections 25-8-281 (*Critical Environmental Features*) and Section 25-8-282 (*Wetland Protection*) of the Code do not apply to any proposed manmade environmental features.

4

AS SHOWN ON

XHIBIT N.

- 6. Section 25-8-302 (*Construction of a Building or Parking Area*) of the Code is modified to allow small portions of building and parking areas to be constructed on slopes greater than 25 percent, as shown on Exhibit K. Terracing shall be optional for portions of the slopes that are not constructed on, but spanned by a building.
- 7. Section 25-8-341 (*Cut Requirements*) of the Code is modified to allow cuts to exceed four feet in accordance with Exhibit J.
- 8. Section 25-8-342 (*Fill Requirements*) of the Code is modified to allow fills to exceed four feet in accordance with Exhibit J.
- 9. The requirements of Sections 3 through 3.3.5 (*Tree Survey*) of the Environmental Criteria Manual ("ECM") are modified to allow only trees of eight inch and greater diameter to be surveyed and for single family tree regulations to apply. Upon conversion of the Property to a civic use, this provision shall not apply.
- 10. CEF Buffers and Construction. The following conditions apply to the 50-foot wide buffer for Rimrocks 1 and 2 as shown on Exhibit N:
 - a) a 40-foot limit of construction shall be maintained from Rimrock 1 and 2;
 - b) the 10-foot wide area with the CEF buffer that is disturbed during construction must be revegetated with plants and seeds from the City of Austin Standard Specification Item No. 609S, and
 - c) erosion and sedimentation controls must be placed at the limits of construction.
- 11. A 150-foot wide buffer shall be provided for the emergent wetland fringe located within Bull Creek. The following may be located within the buffer area:

4	Habitat pond & riparian habitat, pervious and impervious walkways, restored existing boat house
artwork and its supporting	Trails, existing retaining wall, proposed trees, stone stairs, regraded slope, migratory habitat for waterfowl, raised wood boardwalk, native plant garden, security equipment, wiring, and related facilities.
E. Shore	A setback is not required for or associated with a cypress fringe located on portions of the Property. Artwork may not be installed within 50-ft of a Critical Environmental Feature. The PUD will establish a Sustainable Land Management Plan and manage invasive eline Swim Area/Docks and Wetlands Area. species in accordance with Note 1 vill be preserved, to be determined at time of site plan review and 2 on Exhibit F(Restoration Plan rinch of protected trees and 100% of native caliper inch of heritage trees will be preserved to be determined Swim area reconstruction shall not exceed 50 feet from the shoreline in accordance with Exhibit I.
2.	Shoreline modifications for the swim area will exceed Code and ECM requirements in order to preserve the natural and traditional character of the shoreline as set forth under Section 25-7-61(A)(5) (<i>Criteria for Approval of Plats, Construction Plans, and Site Plans</i>), maintain the integrity of protected riparian areas and minimize damage to physical and biological characteristics set forth in Section 1.7.7(A) ECM. Parts of the proposed plan will:
	a) maintain the water quality benefits and biological integrity of a functioning, natural vegetated shoreline by providing landscape details which replace existing shoreline vegetation with more desirable native species that provide bank stabilization and natural character;
	b) provide the slope of a natural shoreline with minimal stone toe armor pursuant to the current recommendations for bank stabilization of City of Austin Environmental Resource Management Division wetlands biologist;
	c) provide native wetland plantings as mitigation for any impacts to protected wetland areas with the approval of City of Austin Environmental Resource Management Division wetlands biologist; and
	d) provide the seal of a Texas professional engineer to certify that the hydraulic and structural design of dock and shoreline treatment are adequate that the improvement complies with the ordinances of the City, Drainage Criteria Manual, and the laws of the State as set
	Page 7 of 9

forth in Section 25-7-62 (*Certificate of Professional Engineer* Required for Certain Alterations and Improvements) of the Code.

- 3. Additionally, boat slips may not exceed 12, and a boat slip may not be used for commercial purposes. <u>The Tower Lot may maintain the two</u> additional boat slips associated with it, in addition to the 12 boat slips existing on the Tract One property. However, they may not be used for commercial purposes.
- F. Transportation Regulations

4

- 1. The southern internal driveway shall be built in accordance with Exhibit M.
- 2. The requirements of the Transportation Criteria Manual Section 5.3P and the City of Austin Standard Detail 433S-1 are modified to allow a driveway apron to slope away from the street and to exceed a two percent grade for the driveway apron. (See Exhibit M)

Please reference the following page for additional sections added to Part 5. Section F.

- G. Drainage Regulations.
 - Section 25-7-152 (Dedication of Easements and Rights-of Way) of the Code is modified so that a drainage easement dedicated to the public is not required for flows onto the property; provided however, the property shall accept flows from adjacent tracts in accordance with natural drainage patterns. An easement for the FEMA floodplain shall satisfy dedication requirements along Bull Creek.
- H. Artwork. At least 2 art installations shall be provided on the Property in accordance with Exhibit H.

Please reference the following page for additional sections added to Part 5.

PART 6. Except as otherwise specifically provided for in this ordinance, the terms and conditions of Ordinance No. 20100729-120, as amended, remain in effect.

and Ordinance No. 20111215-079 Additional Transportation Regulations:

Add new Part 5. Section F(3):

Modify Section 25-6-472(A) Appendix A to require a minimum of 50 parking spaces, but no more than 100 parking 3. spaces, for a civic use and its related accessory uses.

Add new Part 5. Section F(4):

Daily vehicular trips shall not exceed 400. A trip is defined as the one-way direction of a vehicle onto or off the 4. Property. Upon conversion of the site to a civic use, traffic data shall be captured and provided to the City of Austin six months after opening for a period of two (2) years to ensure daily traffic volumes have stayed within the threshold outlined above. The City shall have the right to audit the supporting documents for the annual report. If the owner meets the trip cap each year with proof in the annual report for two consecutive years, the annual reporting will no longer be required. ATD may require additional traffic count reports if complaints are received within the first five years the civic uses are in operation. ATD may enforce compliance with this section through legal means including injunction relief. Any use of the property for any purpose shall be required to comply with the limitations on vehicle trips set forth in this section.

Add new Part 5. Section F(5):

The driveway design and location on RR 2222 is subject to TxDOT approval. Any changes to the PUD resulting 5. from and related to the driveway design may be approved administratively.

Additional Sections added to Part 5:

- I. Utilities.
 - 1. Notwithstanding any code requirements to the contrary, private utility lines may cross lot lines if contained within a private easement.
- Sound Amplification J.
 - The use of sound equipment to amplify sound in an area that is not fully enclosed by permanent, solid 1. walls and a roof may not exceed 30 days per calendar year.
 - 2. The use of sound equipment that produces sound audible beyond the property line is prohibited between 10 p.m. and 10 a.m.

3. Regardless of the proposed use, the PUD shall be subject to the sound restrictions outlined in Section 9-2-5 (Restriction on Use of Sound Equipment in a Residential Area) of the City of Austin Land Development Code.

Κ. Lighting

- 1. Lighting for the artwork and trees may be low level lighting. Only a very small amount of light will escape skyward. Light fixtures will have a diffusing cover over them. Luminaries shall not shine directly onto neighboring properties, roadways, or distribute excessive light skyward.
- All other lighting for the property will comply with the following standards: 2.
 - a. Require warm light: Low Kelvin rated lights (3000 Kelvin or less) are warm and emit less harmful blue-violet light than high Kelvin rated.
 - b. Shielding: outdoor lighting shall be shielded so that the luminous elements of the fixture are not visible from any other property. Outdoor lighting fixtures are not allowed to have light escape above a horizontal plan running through the lowest point of the luminous elements.
 - c. Set a Total Outdoor Light Output: maximum lumens allowed per net acre:
 - i. Nonresidential Property: 100,000 lumens/net acre
 - ii. Residential Property: 25,000 lumens/net acre
 - d. Prevent light trespass: focus light on activity and use activity appropriate lighting
 - e. Use full cut off or fully shielded light fixtures
- **Green Energy Facilities** J.
 - Owner may construct/place additional sustainability facilities on the Property in the future including but not 1. limited to solar panels, battery storage, wind appliances, thermal energy, and other components of a micro grid at locations to be determined. Such facilities shall be in compliance with applicable City of Austin requirements.




EXHIBIT A

TRACT I

FIELD NOTES

44.572 ACRES OF LAND

ALL OF THAT CERTAIN TRACT OR PARCEL OF LAND OUT OF THE THOMAS J. CHAMBERS 8 LEAGUE GRANT IN TRAVIS COUNTY, TEXAS, BEING ALL OF THAT CERTAIN 44 572 ACRE TRACT OF LAND CONVEYED TO KEY ENTERPRISES, INC., TED L. STEWART AND RON AMINI BY INSTRUMENT RECORDED IN DOCUMENT NO. 2004145327 OF THE OFFICIAL PUBLIC RECORDS OF TRAVIS COUNTY, TEXAS, SAID TRACT BEING MORE PARTICULARLY DESCRIBED BY MET 3 AND BOUNDS AS FOLLOWS:

BEGINNING at a ½ inch iron pin found at the Northeast corner of said 44.572 acre tract, being at the Southeast corner of Lot 1, Bull Creek Road Subdivision, a subdivision recorded in Plat Book 28, Page 17 of the Plat Records of Travis County, Texas, being in the West r.o.w. line of F.M. Hwy No. 2222, for the PLACE OF BEGINNING hereof;

THENCE along the East line of said 44.572 acre tract, being a ... g the West r.o.w. line of F.M. Hwy No. 2222 for the following courses:

Along a curve to the left whose radius is 408.15 feet, whose are is 57.65 feet and whose chord bears S 07°20'50" W for a distance of 57.60 feet to a ½ inch iron pin found

S 01°29'54" E for a distance of 119.52 feet to a 1/2 inch iron pin found

S 03°17'00" W for a distance of 751.90 feet to a 1/2 inch capped iron pin set for the Southeast corner of said 44.572 acre tract;

THENCE along a Southerly line of said 44.572 acre tract for the following courses:

N 88°15'00" W for a distance of 287.50 feet to a 1/2 inch capped iron pin set

N 60°30'00" W for a distance of 387.50 feet to a 1/4 inch capped iron pin set

N 88°30'00" W for a distance of 200.00 feet to a 1/2 inch capped iron pin set

S 44°30'00" W for a distance of 222.50 feet to a 1/4 inch capped iron pin set

S 01°30'00" \. for a distance of 180.00 feet to 2 1/2 inch capped iron pin set

S 36°20'00" E for a distance of 353.21 feet to a 1/2 inch capped iron pin set

S 39°20'00" W for a distance of 540.43 feet to a point at the water's edge of the North bank of Lake Austin, for a Southerly corner of said 44.572 acre tract;

THENCE along the water's edge of the North bank of Lake Austin for the following courses:

N 50°41'13" W for a distance of 293.66 feet to an angle point

N 54°13'30" W for a distance of 481.15 feet to an angle point

ł

.

FIELD NOTES	
44.572 ACRES	OF LAND - Page Two
	0'24" W for a distance of 135.83 feet to a point at the water's edge of the East Bull Creek, for the Southwest corner of said 44.572 acre tract;
THENCE along	the water's edge of the East bank of B Creek for the following courses:
N 03°09	'58" E for a distance of 9.95 feet to an angle point
N 39°03	'55" E for a distance of 500.02 feet to an angle point
N 33°35	'47" W for a distance of 57.70 feet to an angle point
N 25°18	'41" W for a distance of 152.65 feet to an angle point
N 17°04	'31" W for a distance of 23.61 feet to an angle point
N 13°59'	42 W for a distance of 159.33 feet to an angle point
-N-00°28'	15" W for a distance of 177.67 feet to an angle point
N 11º27'	02" E for a distance of 183,31 feet to an angle point
	28" E for a distance of 73.27 feet to a 60-d nail set in a tree stump for the at corner of said 44.572 acre tract;
THENCE along	the North line of said 44.572 acre tract for the following courses:
N 89°29"	31" E for a distance of 232.09 feet to a ½ inch iron pin found
N 89°10'	10" E for a distance of 76.00 feet to an iron bolt found
N 89°15'	25" E for a distance of 569.23 feet to a ½ inch iron pin found
N 89°00'(2" E for a distance of 555.61 feet to a ½ inch iron pin found
	44" E for a distance of 216.58 feet to the PLACE OF BEGINNING and excres of land, more or less.
SURVEYED BY Roy D. Smith Sur ROY D., SMITH REGISTERED PI August 18, 2005 44.572 ac T.J.	Veyors, P.C. OF ROY D SMITH ROFESSIO ASSUME YOR O. 4094

•

; : ÷ : ÷ • :

......

ŧ -

.

.

TRACT 2

Part A: Lot 1, BULL CREEK ROAD SUBDIVISON, a subdivision in Travis County, Texas, according to the map or plat thereof, recorded in Volume 28, Page(s) 17 of the Plat Records of Travis County. Texas

<u>and</u>

Part B: Being 8.495 acres of land, more or less, and lying in and situated out of the Thomas J. Chambers Survey in Travis County, Texas and being more particularly described on Exhibit B-1 attached hereto and made a part hereof.

.

EXHIBIT B-1

LEGAL DESCRIPTION: BEING A 8.495 ACRE TRACT OF LAND LYING IN AND BEING SITUATED OUT THE THOMAS J. CHAMBERS SURVEY, ABSTRACT NO. 198 IN TRAVIS COUNTY. TEXAS AND BEING ALL OF THOSE CERTAIN FOUR PARCELS OF LAND CONVEYED TO 4-D PARTNERS L.P. AS IRACTS 2-5 BY DEED RECORDED IN DOCUMENT NO. 19999133413 OF THE OFFICIAL PUBLIC RECORDS OF TRAVIS COUNTY, TEXAS; SAID 8.495 ACRE TRACT BEING MORE PARTICULARLY DESCRIBED AS FOLLOWS AND AS SURVEYED UNDER THE SUPERVISION OF JAMES E. GARON & ASSOCIATES IN OCTOBER, 2007:

BEGINNING at an iron pipe found in the northerly line of that certain 44.572-acre tract of land conveyed to Danforth Partners I, LTD by deed recorded in Document No. 2001057457 of said deed records for the southeast corner of said 4-D Partners Tract 5 (3.845 acres) and the southwesterly corner of Lot 1, Buil Creek Road Subdivision, a subdivision of record in plat book 28, page 17 of the Plat Records of Travis County, Texas:

THENCE along the north line of said Danforth tract and the south line hereof and said 4-D Partners tract the following six (6) calls:

- 1. N 894540" W a distance of 555.41 feet to a 1/2" iron rod found for angle point and common corner of tracts 2 and 5;
- N 89"25'30" W a distance of 152.99 feet to a ½" iron pipe found for angle point and common corner of tracts 2 and 3;
- 3. N 89°22'13" W a distance of 122.77 feet to a ½" iron rod found for angle point;
- 4. N 89'36'49" W a distance of 293.52 feet to a 5/8" iron bolt found for angle point and common corner of tracts 3 and 4;
- 5. N 89"35'58" W a distance of 75.97 feet to a ½" I ron rod found for angle point;
- N 89°26'01" W a distance of 234.85 feet to a calculated point in Lake Austin for the southwest corner hereof and said 4-D Partners L.P. Tract 4;

THENCE air g Lake Austin and Bu¹⁷ Creek the following e¹⁷ ven (11) calls:

- 1. N 33"56'59" E a distance of 39.50 feet to a ½" i ron rod found for angle point;
- N 38°51'40" E a distance of 162.51 feet to a ½" iron rod found for angle point;

ł

. .

Page 2

October 9, 2007

- 3. N 58*15'39" E a distance of 92.69 feet to a ½" i ron rod found for angle point;
- 4. N 67*58'38" E a distance of 140.40 feet to a ½" iron rod found for angle point;
- 5. N 81"34'15" E a distance of 137.21 feet to a ½" iron rod found for angle point:
- 6. S 89'24'48" E a distance of 209.81 feet to a ½" iron rod found for angle point;
- 7. N 89*52*53" E a distance of 85.01 feet to a 1/2" i ron rod set for angle point;
- B. S 78'00'25" E a distance of 71.35 feet to a ½" i ron rod found for angle point;
- 9. N 89"12"18" E a distance of 215.78 feet to a calculated point in water;
- 10. S 81"08'51" E a distance of 94.90 feet to a calculated point in water;
- 11. N 87'20'09" E a distance of 373.03 feet to a ½" iron rod set for the northeast corner hereof and said 4-D Partners tract 5 and the northwest corner of the aforesaid Lot 1, Buil Creek Road Subdivision;

THENCE S 15'57'31" W a distance of 291.00 feet along the west line of said Lot 1 to the POINT OF BEGINNING, containing 8.495 . acres of land, more or less and as shown on sketch of survey prepared herewith.

Surveyed by:

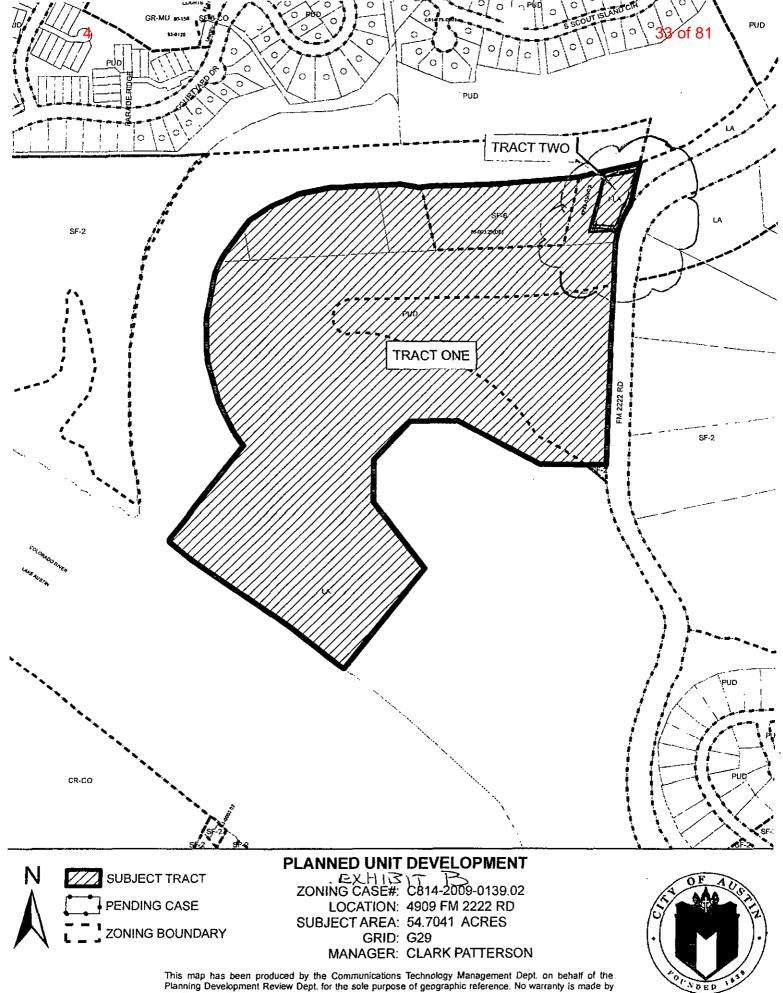
ł



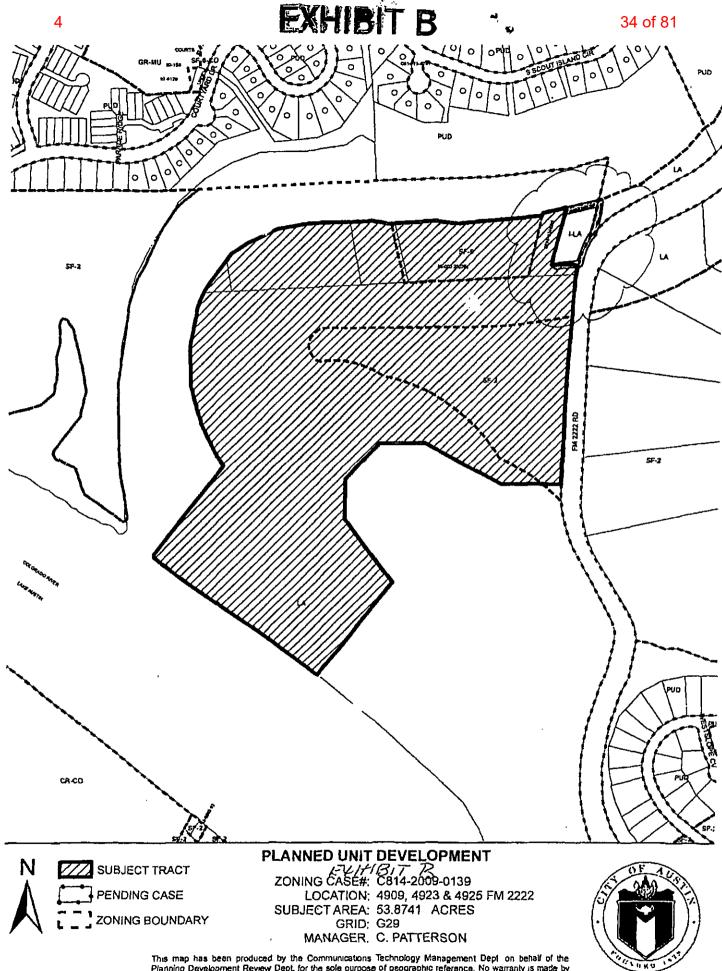
James E. Garon Registered Professional Land Surveyor Server: Co\Travis\Surveys\Thomas J Chambers\B58607.doc

4

۰,




This map has been produced by the Communications Technology Management Dept. on behalf of the Planning Development Review Dept. for the sole purpose of geographic reference. No warranty is made by the City of Austin regarding specific accuracy or completeness.



This map has been produced by the Communications Technology Management Dept on behalf of the Planning Development Review Dept, for the sole purpose of geographic reference. No warranty is made by the City of Austin recoarding specific accuracy or completeness





VICINITY MAP/BULL CREEK PUD

SEE FULL SIZE EXHIBIT FOR REDLINED CHANGES

NOTE PROPOSED SITE DÉVELOPMENT RÉGULATIO Maivers from abo modyfications of the cod are listed on the exhibits supporting the lard use plai

NOTE: ALL BURDINGS AND STRUCTURE LOCATIONS ARE APPROXIMATE AND SUBJECT TO FUAL DESIGN

KOTTE: INSTALLED FRE PROTECTION SYSTEM FRE Oppartment, in accordance with except o, sekedaal Notte A.

ACREAGE 53.8741

€

BULL CREEK PUD EXHIBIT D - NOTES RESIDENTIAL

- 1. During construction, the existing structure on the property may be used as a dwelling and for activities to assist the site with construction.
- 2. The project will comply with the single family residential tree removal and clearing requirements of the City Code in effect on the date the PUD application was submitted. The PUD is for one single family residence with accessory uses. A tree clearing permit shall be required only for 19 inch diameter and larger protected trees.

Lighting for the skyspace structure shall only allow a low level of interior lighting
 outward. Only a very small amount of light will escape skyward through the opening,
 but no lights will be directed at the opening itself. Light fixtures will have a diffusing
 cover over them. Luminaires shall not shine directly onto neighboring properties,
 roadways or distribute excessive light skyward.

- 3. X The proposed main house, barn, recreation center, and guest house structures relocated to Part 5 Section K of the provide fire sprinkler protection. As part of the building permit process, the Owner work with Austin Fire Department to develop final designs in accordance with NrrA standards.
- 4. 🗙

{W0510144.1}

In lieu of a dedicated drainage easement, the Owner shall:

- a. Continue to accept and convey all offsite runoff through the Property.
- b. Not increase the velocity of the runoff beyond the Property, including appropriate and the proposed detention, if necessary.
- c. Operate, maintain, replace, upgrade, and repair any natural drainage ways a improvements in related facilities.
- d. Allow the City to inspect the drainage area with prior written notice and an appointment with the Owner or Owner's agent.
- Administrative site plans shall be submitted for review and approval for new improvements to the swim area, boat docks, and proposed habitat for migratory waterfowl. If environmental variances are requested for the recreation building, then an administrative site plan shall be submitted for it. Due to the overall residential use, no other site plans shall be required.

Site plan regulations, such as landscaping and other requirements applicable to commercial uses shall not be applied to the administrative site plan(s). Tree surveys shall be submitted when required by single family regulations, in accordance with such regulations for 19 inch and greater trees.

Parking at the Tower Lot shall be for home occupation or residential use only.

Trees on the Tower Lot shall be subject to the Heritage Tree Ordinance as of the date of this PUD amendment #2 submittal.

4 8. While the primary use of the property remains single-family residential, any changes or additions to the residence and existing accessory structures may be processed using the residential permit process including Section 25-5-2 (Site Plan Exemptions). Unless authorized by 25-5-2 (Site Plan Exemptions), all other development, including but not limited to parking, drives, artwork, maintenance facilities, trails, docks and other shoreline improvements, etc., will require the submittal of an administrative site plan, or a revision and/or correction to an existing site plan as determined by the Director of Development Services Department.

9. A change of use shall be deemed to occur upon the issuance of a certificate of occupancy for a structure intended for civic use. The change of use shall only apply to a structure intended for a civic use regardless of which lot it is located on. All such structures or improvements shall comply with the applicable site development requirements for the intended use as set forth in this Ordinance. All residential structures and improvements existing at the time of such change in use may continue to exist as conforming uses.

BULL CREEK PUD

- EXHIBIT E CIVIC NOTES 38 of 81
 Prior to, during construction, and operation of a civic use on the Property the existing structures may be used for residential purposes and for activities associated with a civic use.
- 2. Until the use of the Property changes as set forth in Section 3 below, the Property shall be considered a residential PUD using Lake Austin (LA) as the base zoning district.
- 3. A change of use shall be deemed to occur upon the issuance of a certificate of occupancy for a structure intended for civic use. The change of use shall only apply to a structure intended for a civic use regardless of which lot it is located on. All such structures or improvements shall comply with the applicable site development requirements for the intended use as set forth in this Ordinance. All residential structures and improvements existing at the time of such change in use may continue to exist as conforming uses.
- 4. In lieu of a dedicated drainage easement, the Owner shall:
 - a. Continue to accept and convey all offsite runoff through the Property.
 - b. Not increase the velocity of the runoff beyond the Property, including appropriate detention, if necessary.
 - c. Operate, maintain, replace, upgrade, and repair any natural drainage ways and related facilities.
 - d. Allow the City to inspect the drainage area with prior written notice and an appointment with the Owner or Owner's agent.

5. While the primary use of the property remains single-family residential, any changes or additions to the residence and existing accessory structures may be processed using the residential permit process including Section 25-5-2 (Site Plan Exemptions). Unless authorized by 25-5-2 (Site Plan Exemptions), all other development, including but not limited to parking, drives, artwork, maintenance facilities, trails, docks and other shoreline improvements, etc., will require the submittal of an administrative site plan, or a revision and/or correction to an existing site plan as determined by the Director of Development Services Department.

- 6. A new tree survey shall be submitted when a site plan is filed for a civic use.
- 7. Site plans approved for a civic use shall expire 10 years after date of approval.
- 8. Corrections to released site plans shall be allowed for:
 - artwork and its supporting foundations; and
 - walkways
- 9. Existing parking areas may be used for home occupation, residential use or civic use, without modification to such areas.
- 10. Unless located within a flood hazard area, regardless of size and orientation, a building permit shall not be required for the artwork or its supporting foundations so long as the improvements are not occupiable.
- 11. Trade permits shall be required for electric, mechanical, and plumbing improvements, if necessary.
- 12. Development of the Property is exempt from Chapter 25-2, Subchapter E Design Standards and Mixed Use, Section 2.2, 2.3, 2.4, 2.8, and Article 3.

13. Green water quality controls will be provided for development greater than 8,000 SF, as described in Section 1.6.7 of the ECM, to treat 100% of the water quality volume.

14. The Critical Water Quality Zone will increase from 75-ft to 100-ft for a civic use.

15. Any improvement proposed in the Critical Water Quality Zone shall be located no closer than 50-ft from the shoreline.

EXHIBIT - ECOLOGICAL PRESERVATION/REHABILITATION PLAN

The Rull Creek PUD property has remained more or less intact in the midst of a highly developed urban area. However, over the years it has been overgrazed by domestic livestock and generally neglected which has resulted in a proliferation of nonnative and invasive species. Its diverse attractions include lake and creekside frontage, gently rolling hills, arroyos, plature oaks and junipers, and a wide expanse of meadows. Thus, the property has the potential to become a species-rich biosphere with many benefits to wildlife, water quality and the neighboring landscape.

GOAL

To initiate an on-going program of landscape interventions designed to hasten positive changes that will help the property self-heal, so that more diverse plant communities with greater ecological stability will thrive. The intention is to make the property more hospitable and attractive to wildlife and humans alike.

PREVIOUSLY INITIATED WORK

- 1. Meadow Rehabilitation Native grasses have been planted to restore the grassland area to its natural state. This process was started in 2008 and efforts will continue for four seasons on approximately 12 acres of the site.
- 2. Removal of Invasive Tree Species Non-native species of trees have been removed. However, this is an ongoing project and most efforts have been focused on woody plant species. This program of removing aggressive invasive species will be part of the continuing management plan for the property.
- 3. Native Hardwood Tree Plantings Over the last year, the following trees and shrubs have been planted, with appropriate irrigation, to create diversity to the woodlands areas on the site: 125 15 gallon trees, 6 20 gallon trees, 27 30 gallon trees, 30 65 gallon maple trees (4 inch calipher balled and burlapped), for a total of 188 trees and shrubs. Numerous additional trees are proposed to be planted over the next several years.
- 4. Slope Stabilization Slope stabilization has been installed where dense stands of invasive species have been removed and in the woodlands areas where some of the cedar or ashe juniper have been thinned to help control erosion. In accordance with the proposed removal of invasive species, additional slope stabilization is proposed.

GENERAL STRATEGIES FOR IMPROVING CONDITIONS

- 1. Remove invasive species each growing season and replacing with native trees, shrubs, grasses, and forbs.
- 2. Through plowing, direct seeding of native grasses and forbs, and cultivation of cover crops, suppress noxious weeds, reduce soil compaction, and gradually increase the successful establishment of native grasses and wildflowers.

3. Improve soil ecology through a program of organic fertilization and inoculation with micro-organisms. This will enhance the establishment of native grasses.

Reduce the domination of ashe juniper through select clearing, in order to allow understory plants a chance to thrive.

- 5. Enrich the woodlands by planting more native hardwoods and shrubs over multi-seasons.
- 6. Improve the filtering of stormwater run off by the establishment of native grasslands, and by proper management techniques such as timely mowing, creation of swales to guide runoff to areas where it can be absorbed, and to monitor fragile and unstable areas to avoid wash outs.
- 7. Stabilize eroded slopes, old roads, bare areas, and other rempants of past land uses practices by setting check logs, rock berms, and mulch.
- 8. Construct "guzzlers" or wildlife water features to provide water during drought periods.
- 9. Coordinate landscape efforts to comply with wildlife management plans. This includes following Plateau Consultant's guidelines for clearing, mowing, and other activities.
- 10. Avoid or strictly limit use of any chemicals that could have a negative effect on groundwater quality or wildlife.
- 11. Provide brush piles in certain areas of the property for wildlife use.
- 12. Seek the advice and consultation of other experts such as the U.S. Fish and Wildlife Service, the Ladybird Johnson Wildflower Center, Texas A&M range ecologists, and the Natural Resource and Conservation Service on restoration projects.
- 13. Continue to conduct annual bird and mammal surveys to assess the health of the wildlife population.

4

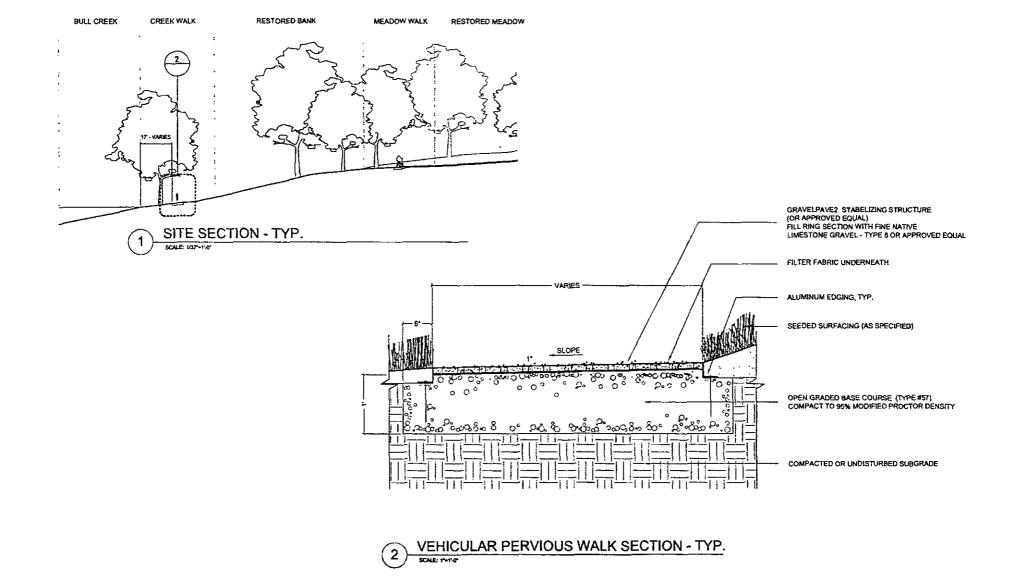
Δ

E-2

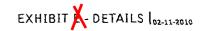
SEE FULL SIZE REPLACEMENT SHEETS

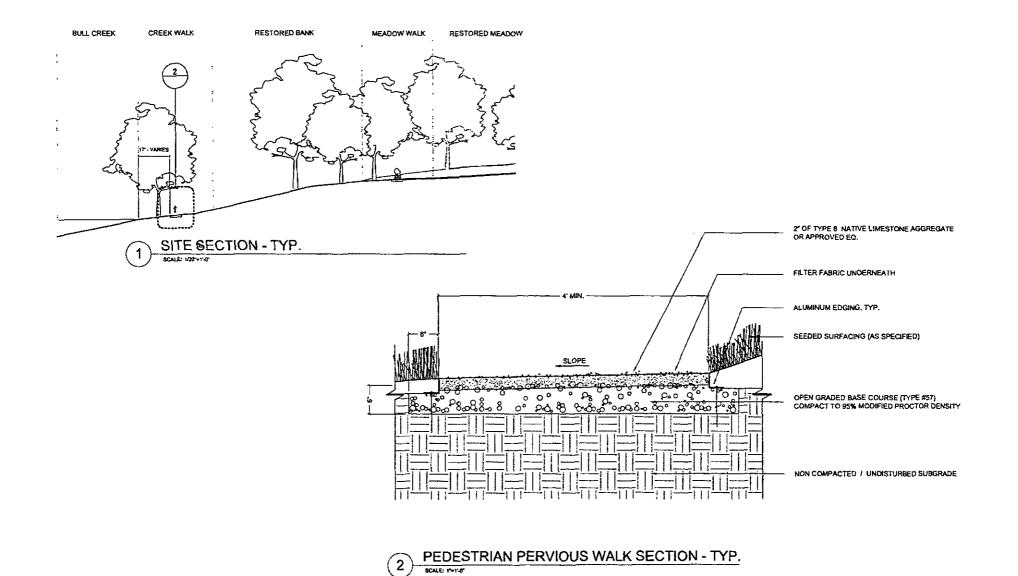
BULL CREEK RESIDENCE PAGE 1 OF 6

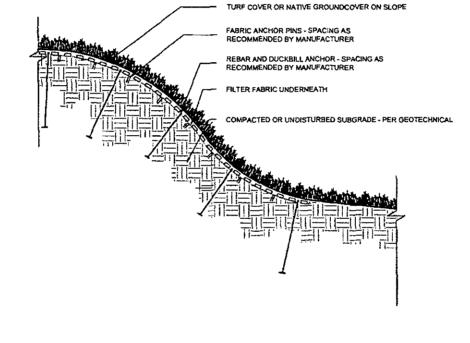




BULL CREEK RESIDENCE PAGE 2 OF 5









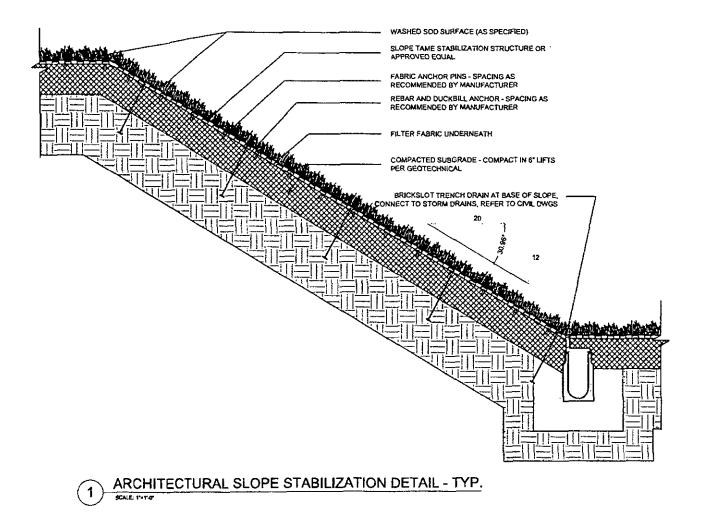
BULL CREEK RESIDENCE PAGE 3 OF 6 EXHIBIT - DETAILS | 02-11-2010

SEE FULL SIZE REPLACEMENT SHEETS

SEE FULL SIZE REPLACEMENT SHEETS

BULL CREEK RESIDENCE PAGE 4 OF 6

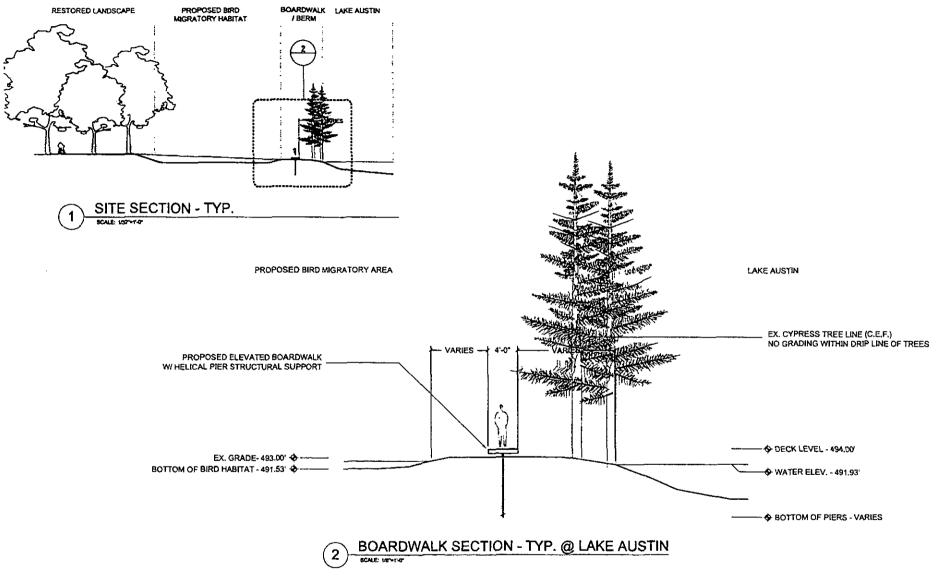




SEE FULL SIZE REPLACEMENT SHEETS









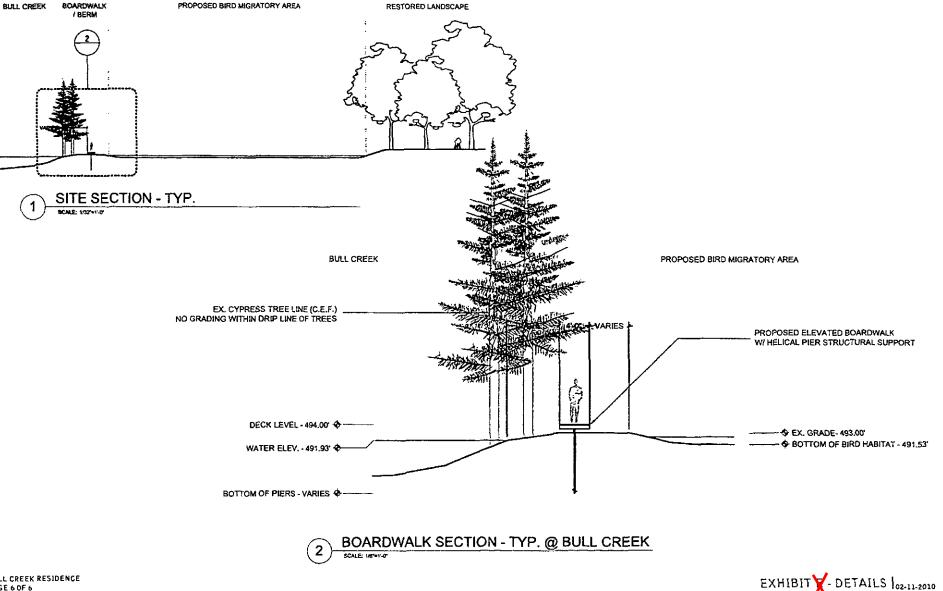


EXHIBIT F IS REPLACED WITH THE RESTORATION PLAN

BULL CREEK PUD EXHIBIT F – CONSTRUCTED HABITAT FOR MIGRATORY WATERFOWL PLAN

Aerial maps from before 1960 show that the previous owners impounded the western edge of the property where Bull Creek flows into Lake Austin to create more pasture land. Though composed of untold amounts of fill and contained by a low concrete bulkhead, this area composed of roughly three acres continues to have a high water table.

Because of these conditions, it is proposed that this area comprising approximately three acres bordering on Bull Creek and Lake Austin be converted into a constructed seasonal habitat for migratory waterfowl. This will involve dividing the area into three shallow basins that will allow each separate area to be filled up to two feet deep with water so as to provide a forage site for migratory birds.

While Lake Austin is important to all kinds of wildlife, it is too deep to provide ducks and other birds the opportunity to wade and peck at muddy bottoms for plants, small fish, tadpoles and insects to eat. Lake Austin's shordline has almost been completely urbanized with lawns, planted vegetation and golf courses, and therefore has very few remaining seasonal wetlands to attract birds on their ancient migrations. From their vantage point high above, birds can gauge the depth of water by the particular reflected glare. They can also see to the bottom of the shallow zone, and that will attract them to this spot.

The US Fish and Wildlife Service (USFWS) have offered to provide technical expertise for the design, construction supervision, and other advice concerning how best to attract waterfowl and other wildlife to this unique and diverse ecosystem.

Installation of this constructed habitat is contingent upon obtaining the appropriate permits from all applicable jurisdictions, as well as the results of ongoing studies that the size, location, and depth have a positive impact on migratory waterfowl.

BULL CREEK PUD EXHIBIT G – GREEN BUILDING AND ENVIRONMENTAL BENEFITS

OVERALL

The proposed land use plan will greatly reduce the amount of development that could occur on the property. City staff has estimated that current zoning and subdivision regulations allow 23 single family residences and six condominium units, while the proposed plan is for one single family residence with related accessory uses.

GREEN BUILDING

The Project currently proposes to comply with the Austin Energy PUD Green Building Program in effect when the PUD application was submitted. Items presently being studied along with the design of the main house and accessory structures include, but are not limited to the following:

Water Conservation

- 1. Reuse of gray water Pending permitting and feasibility issues, the project intends to incorporate reuse water systems into the building design.
- 2. Irrigation from Lake Austin The Owners currently have a permit to draw water for irrigation of the planting on site. The overall percentage of the site that is covered with vegetation which requires irrigation is low and the dominant planting strategy involves using drought-tolerant natives.
- 3. Water conservation, low flow fixtures Water efficient plumbing fixtures will be used wherever possible in the project.

Energy Use

- 1. Green roof A portion of the main house roof will incorporate a green roof with vegetation.
- 2. Photovoltaics Subject to appropriate metering, the roof of the barn is planned to be covered with solar PV panels to generate electricity. The barn is envisioned as an energy center with solar panels consolidated for power generation across the site and to all buildings. The buildings may be metered separately for their individual power consumption but the barn is anticipated to be the central plant for much of the mechanical and electrical equipment.
- 3. Commissioning A commissioning agent has been brought into the project to ensure that building systems are running at their intended design criteria.
- 4. Green energy subscription The Owners will purchase Green Energy through Austin Energy, as needed.

- 5. Geothermal The proposed geothermal heat exchange system is a central plant system. It is more efficient than a traditional chiller and boiler system, therefore reducing energy consumption of the central plant system over the year.
- 6. Reduced lighting loads, reduced site levels A building management system will be installed to allow for lights to be dimmed and controlled from any point in house. Site lighting levels will be markedly reduced from what would be present in a conventional subdivision.
- 7. Energy use efficiency through glass performance High performance glazing will be used throughout the project to achieve energy-efficient envelope design while allowing daylight into the spaces.
- 8. Maximize vegetated areas The majority of the site will remain vegetated, thus reducing the site's contribution to an urban "heat island" effect.

Environmental Impact

- 1. Storm water runoff and water quality for watershed protection All roof and area drainage will be collected and redistributed on site via non-erosive devices.
- 2. Reduced impervious cover The guesthouse free spans a natural ravine to reduce site disturbance. The recreation pavilion has a paddle tennis court on its roof to reduce the amount of impervious coverage.
- 3. Recycling storage Each building will have facilities for recycling.
- 4. Bicycle storage for staff The barn will have bicycle racks for house staff and grounds crew.
- 5. Certified wood Certified wood will be used wherever possible on interior finishes and millwork.
- 6. Construction waste management Contractor will recycle waste materials and excavated dirt as part of Austin Energy's Green Building program.
- 7. Utilizing existing site features Regrading of the site is minimal. It is primarily limited to building and parking areas.
- 8. Restore or protect open areas Much of the site has been impacted by overgrazing. At project completion there will be more plant material per acre than currently. Improvement of the soil quality is an ongoing part of the restoration program.

ENVIRONMENTAL

In addition to the innovative ecological preservation and conservation plan, constructed habitat for migratory waterfowl, and green building elements included within this single family project, there are other more traditional environmental benefits from the project. These include the following:

A reduction of impervious cover and overall density well below that which is otherwise

20 percent

50 of 81

allowed by the code. A maximum of 15 percent impervious cover is proposed over the entire 54.7049 acresproperty with far fewer structures than could be constructed under conventional zoning.

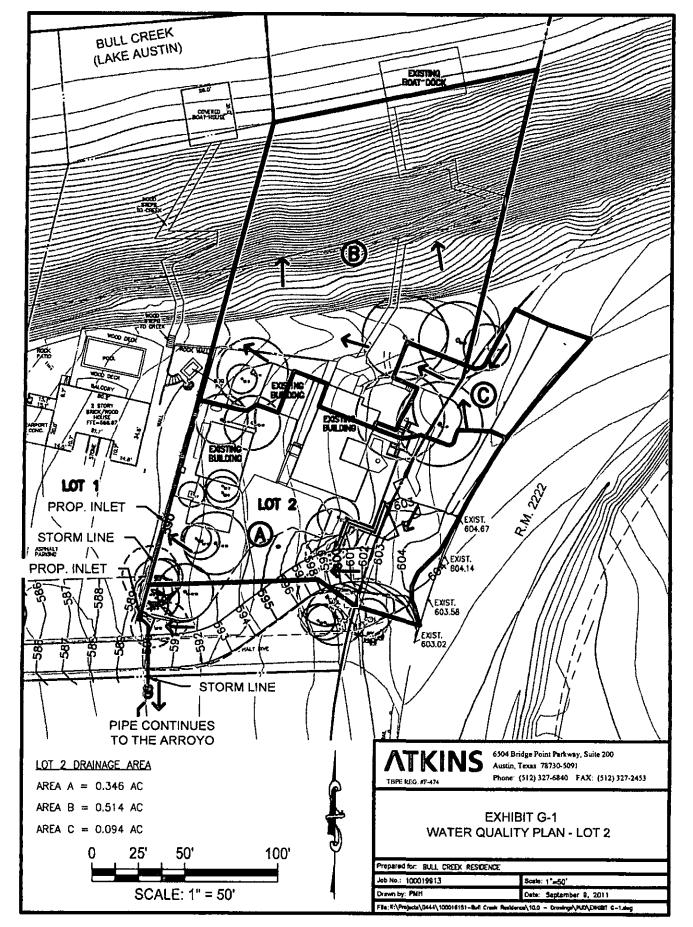
Revegetation and restoration of three acres of land to enhance the spread of water and minimize erosion. These areas will function as rough textured medium to tall height prairie grasses, which slow down and disperse storm water, enhancing the water quality along the drainage feature that runs through the property.

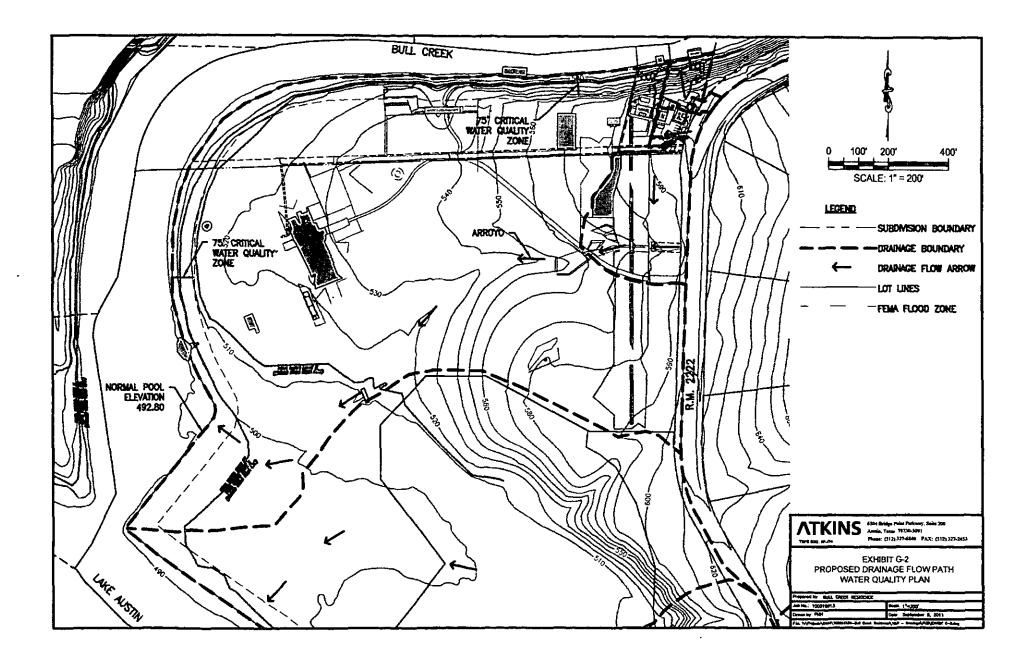
3. An integrated pest management plan shall be established.

4

1.

2.`





BULL CREEK PUD EXHIBIT G-3 - ENVIRONMENTAL BENEFITS FOR THE TOWER LOT

The Tower lot is Lot 2 of the Bull Creek Road subdivision and the current improvements were constructed prior to the requirement of water quality improvements. Below is a water quality plan to provide substantial environmental benefit over what is currently included.

The Tower lot is a 0.804 acre lot with a Net Site Area (NSA) of 0.389 acres which drains directly into Bull Creek over a Critical Environmental Feature (CEF). Current development on the lot has created an impervious cover of 0.364 acres or 94 percent compared to the NSA. The proposed water quality plan for this lot will provide some treatment of the runoff from a majority of the site. by rerouting runoff to flow interior to the 54 acre PUD. Approximately 65 percent of the impervious cover will be diverted from flowing into Bull Creek and directed into the interior of the PUD. An inlet and pipe will carry the flow to a discharge point that will allow overland flow to the existing arroyo through the PUD. This arroyo flows toward Lake Austin through 1440 feet of natural channel which empties into a ponding area near Lake Austin. Run off from this catchment area ponds in a low area near the lake and then flows across a flat grassy area before entering into Bull Creek near its mouth with Lake Austin. Therefore, the pollutant load from this area of Lot 2 will be naturally treated with high removal rates assumed.

The other 35 percent of the site impervious cover is mostly roof tops, decks and sidewalks and will flow to Bull creek as it currently does. \bigcirc

4

G-5

some of

BULL CREEK PUD EXHIBIT H – ARTWORK

43

PROVIDES

4

1. The project presently proposes to incorporate at least two art installations which may be seen from Lake Austin or Bull Creek. Approximate locations of these installations are shown on Exhibit C.

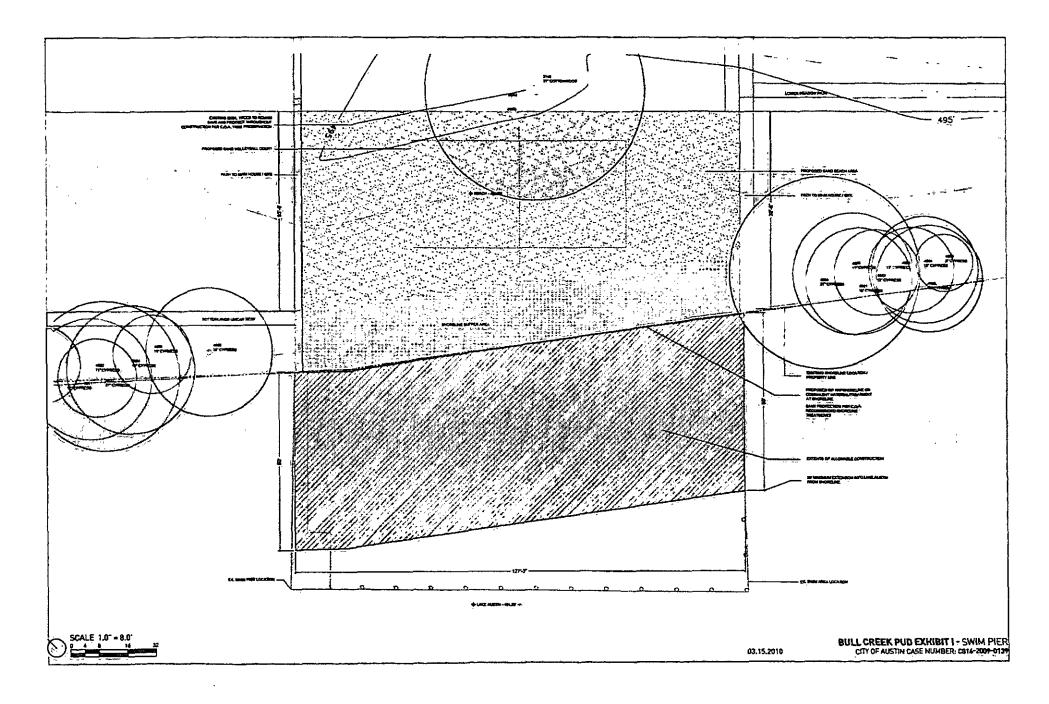
The first piece has been commissioned by artist James Turrell, who specializes in skyspace structures which utilize natural light, combined with a complex internal lighting system, to create a visually pleasing experience.

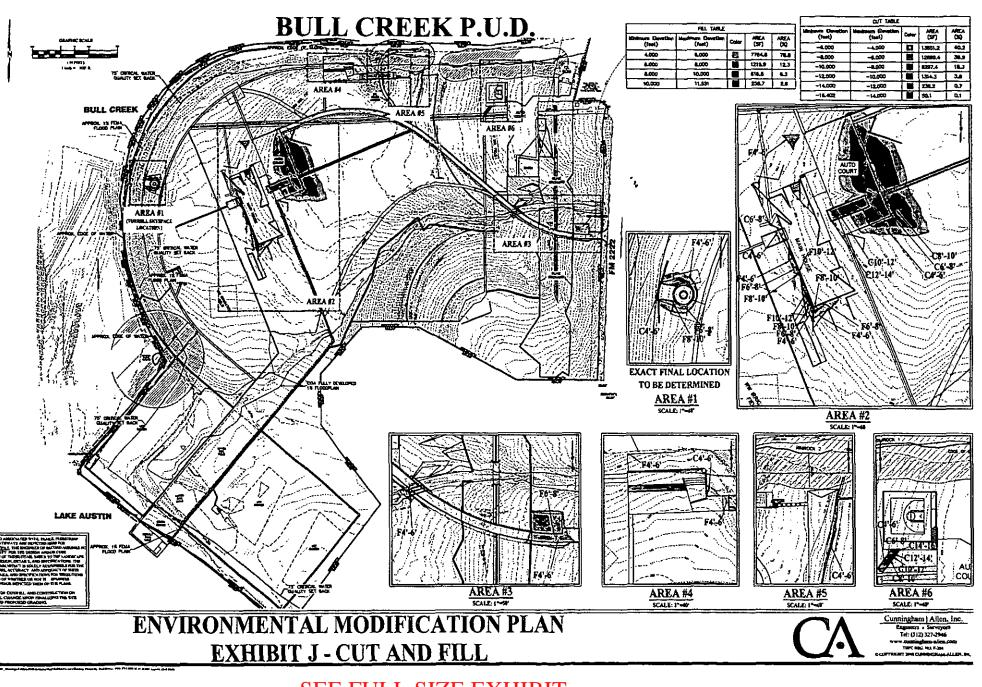
In addition, the owners have proposed to commission artist Jorge Pardo to assist with the remodeling of one of the existing beat docks. Jorge Pardo is well known for his work in maintaining the functionality of everyday items, but at the same time increasing their aesthetic value as works of art

2.Additional artwork may be installed on the Property in accordance with this Ordinance.

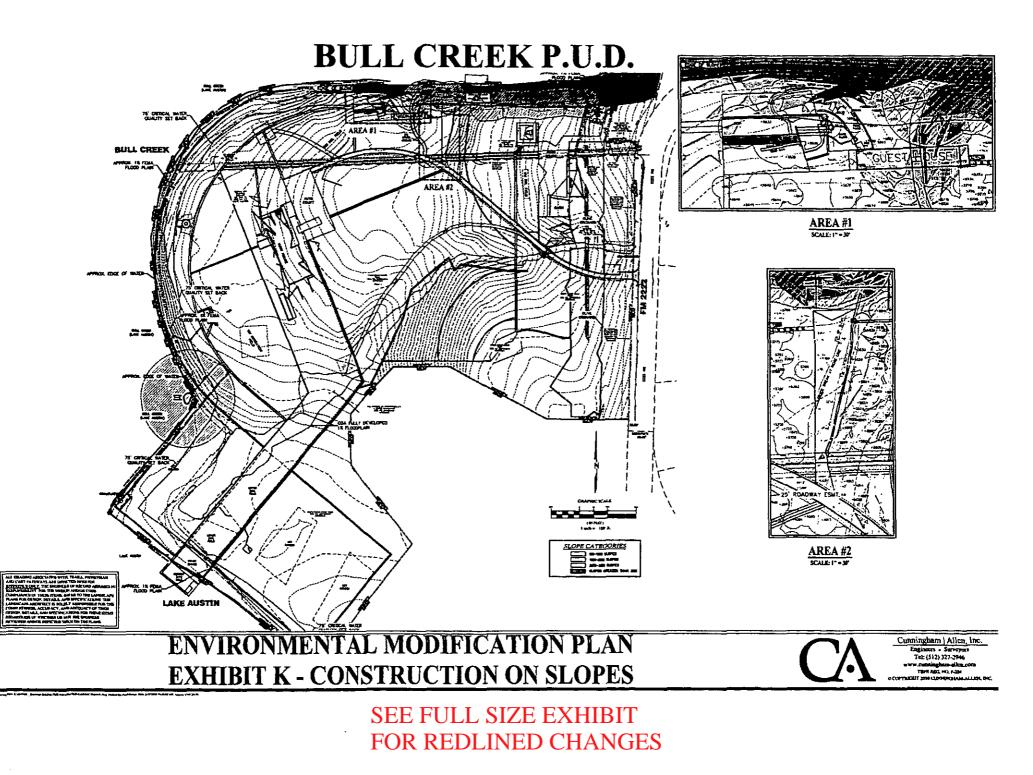
3. While the primary use of the property remains single-family residential, any changes or additions to the residence and existing accessory structures may be processed using the residential permit process including Section 25-5-2 (Site Plan Exemptions). Unless authorized by 25-5-2 (Site Plan Exemptions), all other development, including but not limited to parking, drives, artwork, maintenance facilities, trails, docks and other shoreline improvements, etc., will require the submittal of an administrative site plan, or a revision and/or correction to an existing site plan as determined by the Director of Development Services Department.

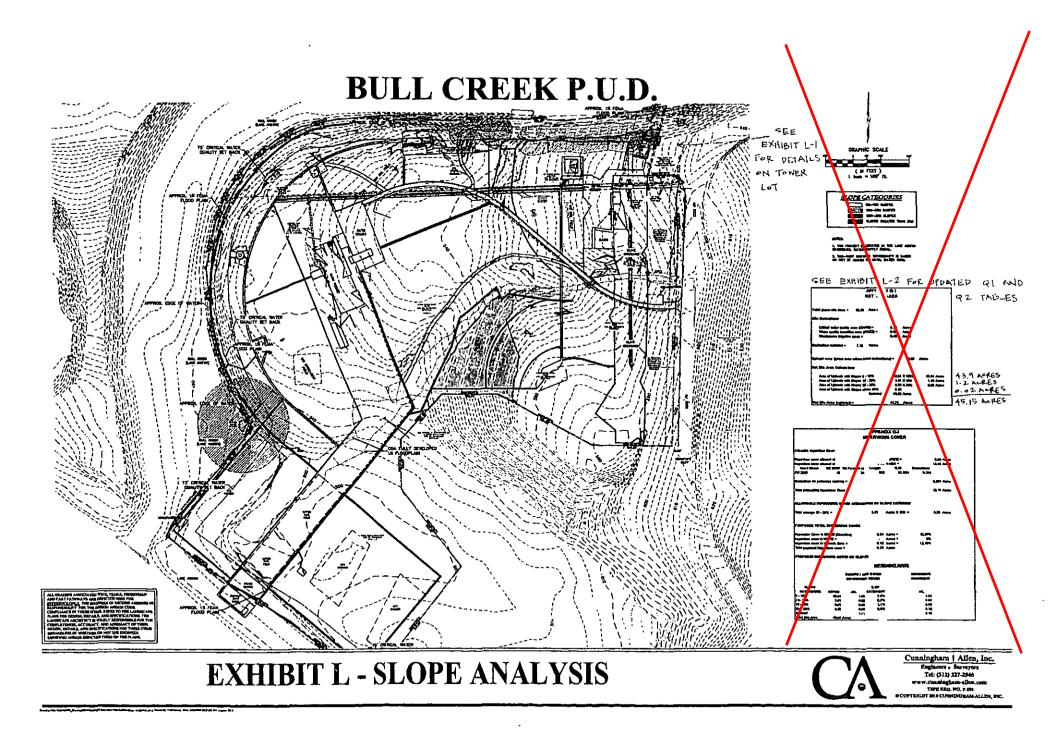
-



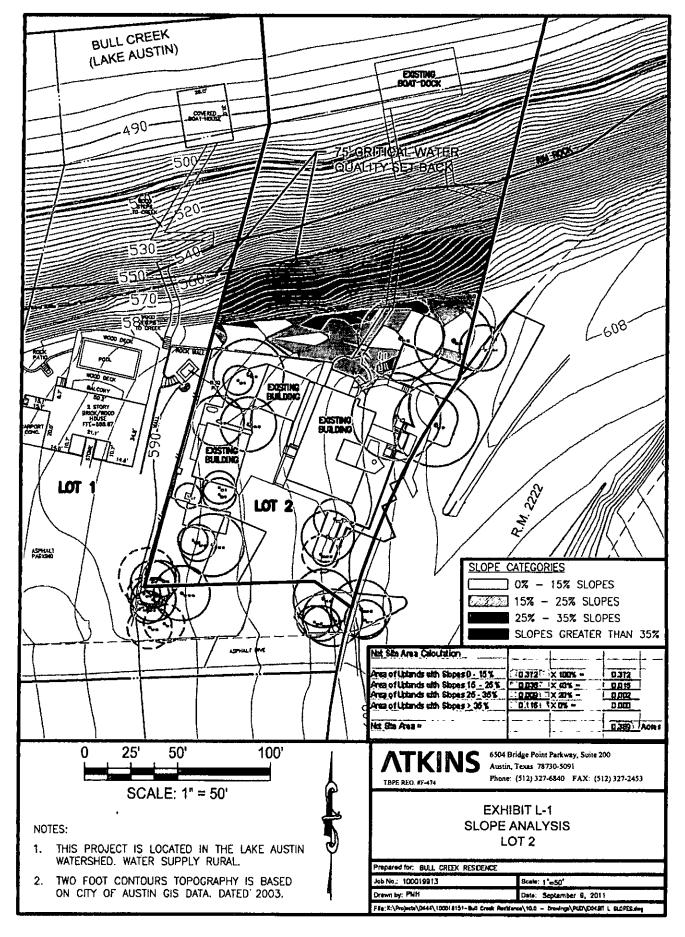


SEE FULL SIZE EXHIBIT FOR REDLINED CHANGES









N													
		1	1	1	<u> </u>		1	1	/ }	l	1	·/	ł
Net Ste Ares 0-1		Celcutations Fr	1	† ·	Γ	Tower Lot (Lot 2) Celoulato	, , ,		Sum of E	TIDE Land Toy	La Cetu	ations
Total Gross Ste Are (Ac)	-	53.500				0.00	· · · ·	İ		54.365	· · · · · · ·		· ·
Sie Deductors		4 ···		: t -			_	İ				• • •	
Critical Water Quality Zones (CMQZ) -	-	E 8 8 72 10	Acres	÷ .	ļ .	-0251 ¹	Acres			6.971-	Tares		-
Weter Quelty Transition Zones (NOTZ)	- ·	PURA DESER	Acres	.[]	1. 10 L	Acres				Arres	1	-
Wastewater Infection Zones -		10.4 SA	Acres			Zointa T	Acres		-	1.418 T	Acres	• •• •	
Deduction Sublatesi +		7.12	Acres	-		0.271	Acres	r t -	,		Acres	· ·	
Upland Area (Grass Area Minus Deductors)			Acres		· ·	0.534	Arres		- /	45.974		4 †*]
				1.		·	- AG 03	· .					-
Hot Site Area Calculation	- \- :			1							• · · ·	t	
Aree of Liplands with Slopes 0 - 19%		E-143 540		43.540		90.72	X 100%-	0.372		63.912	X 100%	41,912	i
Area of Uplands with Slopes 15 - 25% Area of Uplands with Slopes 25 - 35%	÷ 1	100 10 10 10 10 10 10 10 10 10 10 10 10	X 40% -	1.204		₩860.0% ₩860.0%	X 40% -	0.011		3.048	X 40% - X 20% -	1.219	
Area of Uplands with Stopes > 35%		220 554	X 0%	0.000	-	#0.116F		1000			X01	0,000	
Net Sto Area		t	t	44.76	Acres	····	1 7/	0.369	Acros		<u>+</u> ·- ·	45,151	Acres
		<u></u>	1	<u>.</u> 1	ŧ			, 			ļ	<u>.</u>	
Impervious Cover Q-2	-	<u> </u>	:	t -	- ·	-		1			<u></u> <u>↓</u>	1	
Allowable Impervious Cover		• • •	t N	.	Acres			, . 	Acres		ł	•	Acres
Impervious Cover Alloved at	-	18%	X WOTZ		Q	18%	XWQTZ			18%	XWQTZ		Q
Inconvious Cover Alloyed at			XN.SA		1343	<u>- ŷ</u> x	XNSÁ		0.117	30%	XNSA	ŧ	13.545
Deduction for Parimeter Roadway			;		0.26	/]		0.001				0.32
Tatal Impervious Cover				-	1317		į. ,	-	0.058			ي ا	13.224
ADovebio Impervicus Cover Brackdown B	v Siene Caterr		• · ·	ļ	·/		1 -	1	- •				- •
Total Acrege 15 - 25% -		1213.010 ¹ -27	Armen V 1081-				Acres X 10%-	0.004		1000	Acres X 10%	0.206	Acres
	-										1911 BEA 1919		
Proposed Total Impervioue Cover	-		L		· •	-	L					I	
Intervious Cover In OWQ2 -				100%			A0164 -	0.00%		10.000		0.00%	
Impervious Cover in WQTZ		devices [] Games.					Ares	0.00%		5-30 2-1		0.00%	
Impenious Cover in Uplends Zone =	-	L#7 5 (20) ISB	Acres -	12 11%	-	EE 0 040 22	Acres	0.76%	(Existing (.C.) (Existing (.C.)	-S.780 E	Acros -	12,76%	ſ
Imponious Cover in Uplends Zono = Totel Proposed Imponious Cover =	-	1	Acres -				Acres	0.76%	(Existing (.C.) (Existing (.C.)	-S.780 E	Acros -	12.76%	
Imponious Cover in Uslands Zono = Total Proposed Imponious Cover = Yotal Allowed Impervious Cover	-	L#7 5 (20) ISB	Acres -	12 11%		EE 0 040 22	Acres	0.76%		-S.780 E	Acros -	12,76%	*
Imponious Cover in Uplends Zono = Totel Proposed Impervious Cover =			Acres - Acres -	12.11% 13.99%		표0900 표03 이태	Acres = Acres =	0.76%	(Existing (.C.)	<u>. 45,780</u> 년 로운(600.7	Acros - Acros -	12.76%	~
Importous Cover In Uslands Zono = Total Proposed Importous Cover = Yotal Allowed Importous Cover Proposed Importous Cover On Stopes		Eulting And O	Acres - Acres - rriporticus the impervicus	12.31% (3.99%	and Routives	E Dato 11 E Dato 11 E Dato 11 E Dational E Dational	Acres = . Acres = . 	0.76% 0.76%	(Existing I.C.)	35,780 12 86,600 - 7 Building A	Acros = Acros = empored for Cher	12.75% 14.62% 15.00%	nd Rootways
Importous Cover In Udends Zono - Totel Proposed Importous Cover - Totel Aloreed Importous Cover Proposed Importous Cover On Stops Stoon Onteoprise Act	43.54	Building And O Acres	Acres = Acres = Impervious the Impervious Stat Category 20.1135	12.11% 13.00%	and Rostherva. 35 of Calcolory. 21.1435	Eliding An impervioral Arres	Acres = . Acres = . 	0.76% 0.76%	(Existing I.C.) and Rootvans Scot Colocoly 72,041 %	A S, 780 13 # 6, 600 - 7 Building A Impervious Acres	Acros = Acros = tmps-vic nd Other Core 21.7525	12.75% 14.62% 15.00%	
Imponious Cover in Udends Zona – Totel Proposed Impervious Cover – Totel Allowed Impervious Cover Proposed Impervious Cover On Slopes Stoon Onteorofes		Building And O Acres	Acres - Acres - Acres - Priporticus of Importicus Sci Category 2011% 0.00%	12.31% (3.99%	and Routives	E Dato S E D	Acres =Acres = _Acres =Acres =Acres = _Acres = _Acres	0.76% 0.76%	(Existing I.C.)	35,780 12 86,600 - 7 Building A	Acros = Acros = tmps-vic nd Other Cover % of Category	12.76%	nd Rootware.
Impervious Cover In Udends Zono - Total Proposed Impervious Cover - Total Allowed Impervious Cover Proposed Impervious Cover On Stopsa Stops Cartescortes	021 	E./Iting And Cl Acres 1,030 0,000	Acres - Acres - Information of Impervices Stat Cotheoport 20,1128 0,5275 0,0075	12.11% 13.99% Cover Octowers Acres = 4.940 0.040 0.020 0.150	and Roadhaya, 35 of Celeany, 91,1135, 0,325, 0,325, 2,775,	Eliding An Internical Arcsi 0.009 0.000 0.000	Acres - Acres	0.76% 0.76% 	(2) Haing 1.C.) and Rondonia Scot Calcoory 72 (2015) 0.0075	45,780 10 186,600 - 7 186,600 - 7 194,600	Acros - Acros - emparates nd Cther Coner % of Catasony, 21,7525 0,0005	12.76% 14.62% 15.80% 45.80% 45.80% 45.80% 45.80% 45.80% 45.80% 45.80% 45.80% 45.80%	nd Rootwars % of Celebory SO 050% 0.040% 0.047% 2.047%
Importous Cover In Uslands Zono - Total Proposed Importous Cover - Total Allowed Importous Cover Proposed Importous Cover On Stopes Stope Categorytes Stope Categorytes 1525% 2555% Cover 35%	021 	E./Iting And Cl Acres 1,030 0,000	Acres - Acres - reportedua of Impervicus Set Consecor 20.11% 0.02% 0.00%	12.11% 13.99% Cover Odomente Acres - 4.940 0.040 0.040 0.050 0.150 6.150	and Roadhaya, 35 of Celeany, 91,1135, 0,325, 0,325, 2,775,	Eliding An Internical Arcsi 0.009 0.000 0.000	Acres - Acres - d Oher Stol Catosoft - D00% D000% Acres	0.76% 0.76% sCover 0.10% 0.25% 0.25% 0.25%	(2) Haing 1.C.) and Rondonia Scot Calcoory 72 (2015) 0.0075	45,780 11 # 6,600	Acros - Acros - emparates nd Cther Coner % of Catasony, 21,7525 0,0005	12.76%	nd Rootwars % of Celebory SO 050% 0.040% 0.047% 2.047%
Impervious Cover In Uslands Zono - Total Proposed Impervious Cover - Total Allowed Impervious Cover Proposed Impervious Cover On Stopsa Stops Cartescortes	021 	E./Iting And Cl Acres 1,030 0,000	Acres - Acres - Information of Impervices Stat Cotheoport 20,1128 0,5275 0,0075	12.11% 13.99% Cover Odomente Acres - 4.940 0.040 0.040 0.050 0.150 6.150	and Roodways. 35 of Celebrary. 0.7455 0.37% 2.77% Acres	Eliding An Internical Arcsi 0.009 0.000 0.000	Acres - Acres - d Oher Stol Catosoft - D00% D000% Acres	0.76% 0.76% 0.76% 	(2) Haing 1.C.) and Rondonia Scot Calcoory 72 (2015) 0.0075	45,780 10 186,600 - 7 186,600 - 7 194,600	Acros - Acros - emparates nd Cther Coner % of Catasony, 21,7525 0,0005	12.76% 14.62% 15.80% 45.80% 45.80% 45.80% 45.80% 45.80% 45.80% 45.80% 45.80% 45.80%	nd Rootwars % of Celebory SO 050% 0.040% 0.047% 2.047%
Impervious Cover In Uslands Zono - Total Proposed Impervious Cover - Total Allowed Impervious Cover Proposed Impervious Cover On Stopsa Stops Cartescortes	021 	E./Iting And Cl Acres 1,030 0,000	Acres - Acres - Information of Impervices Stat Cotheoport 20,1128 0,5275 0,0075	12.11% 13.99% Cover Odomente Acres - 4.940 0.040 0.040 0.050 0.150 6.150	and Roodways. 35 of Celebrary. 0.7455 0.37% 2.77% Acres	Eliding An Internical Arcsi 0.009 0.000 0.000	Acres - Acres - d Oher Stol Catosoft - D00% D000% Acres	0.76% 0.76% 0.76% 	(2) Haing 1.C.) and Rondonia Scot Calcoory 72 (2015) 0.0075	45,780 10 186,600 - 7 186,600 - 7 194,600	Acros - Acros - emparate Coner Staf Citicsony 21,7525 0,0005	12.76% 14.62% 15.80% 45.80% 45.80% 45.80% 45.80% 45.80% 45.80% 45.80% 45.80% 45.80%	nd Rootwars % of Celebory SO 050% 0.040% 0.047% 2.047%
Impervious Cover In Uslands Zono - Total Proposed Impervious Cover - Total Allowed Impervious Cover Proposed Impervious Cover On Stopsa Stops Cartescortes	021 43.54 3.01 0.02	E./Iting And Cl Acres 1,030 0,000	Acres - Acres - Information of Impervices Stat Cotheoport 20,1128, 0,2075, 0,0075,	12.11% 13.99% Cover Odomente Acres - 4.940 0.040 0.040 0.050 0.150 6.150	and Roodways. 35 of Celebrary. 0.7455 0.37% 2.77% Acres	Eliding An Internical Arcsi 0.009 0.000 0.000	Acres - Acres - d Oher Stol Catosoft - D00% D000% Acres	0.76% 0.76% 0.76% 	(2) Haing 1.C.) and Rondonia Scot Calcoory 72 (2015) 0.0075	45,780 10 186,600 - 7 186,600 - 7 194,600	Acros - Acros - emparate Coner Staf Citicsony 21,7525 0,0005	12.76% 14.62% 15.80% 45.80% 45.80% 45.80% 45.80% 45.80% 45.80% 45.80% 45.80% 45.80%	nd Rootwars % of Celebory SO 050% 0.040% 0.047% 2.047%
Impervious Cover In Uslands Zono - Total Proposed Impervious Cover - Total Allowed Impervious Cover Proposed Impervious Cover On Stopsa Stops Cartescortes	021 43.54 3.01 0.02	E./Iting And Cl Acres 1,030 0,000	Acres - Acres - Information of Impervices Stat Cotheoport 20,1128, 0,2075, 0,0075,	12.11% 13.99% Cover Odomente Acres - 4.940 0.040 0.040 0.050 0.150 6.150	and Roodways. 35 of Celebrary. 0.7455 0.37% 2.77% Acres	Eliding An Internical Arcsi 0.009 0.000 0.000	Acres - Acres - d Oher Stol Catosoft - D00% D000% Acres	0.76% 0.76% 0.76% 	(2) Haing 1.C.) and Rondonia Scot Calcoory 72 (2015) 0.0075	45,780 10 186,600 - 7 186,600 - 7 194,600	Acros - Acros - emparate Coner Staf Citicsony 21,7525 0,0005	12.76% 14.62% 15.80% 45.80% 45.80% 45.80% 45.80% 45.80% 45.80% 45.80% 45.80% 45.80%	nd Rootwars % of Celebory SO 050% 0.040% 0.047% 2.047%
Importous Cover In Udends Zono - Totel Proposed Importous Cover - Totel Allowed Importous Cover Proposed Importous Cover On Stopss Stops CarlosoftesAc 1.5:25%	021 43.54 3.01 0.02	E./Iting And Cl Acres 1,030 0,000	Acres - Acres - Information of Impervices Stat Cotheoport 20,1128, 0,2075, 0,0075,	12.11% 13.99% Cover Odomente Acres - 4.940 0.040 0.040 0.050 0.150 6.150	and Roodways. 35 of Celebrary. 0.7455 0.37% 2.77% Acres	alidng An more vice 0.000 0.000 0.000 0.000 0.000 0.000	Acres - Acres - 	0.76% 0.76% *Cover 0.000 0.24% 0.000 0.000 0.000 0.000 0.000	(2) Histing (1.C.) and Roodwards % of C etcooly 0 (200%) 0 (200%) 0 (200%) Acres	Suidding A Suidding A Imperviour Acres 1.1/28 0.021 0.000 1.299	Acres - Acres - error vic Core S of Cricacor 21,755 0,2755 0,000% Acres	12,75% 14,62%14,62% 14,62% 14,62% 14,62%14,62% 14,62% 14,62%14,62% 14,62% 14,62%14,62% 14,62%14,62% 14,62% 14,62%14,62%14,62% 14,62%14,62%14,62% 14,62%14,62%14,62% 14,62%14,62%14,62% 14,62%14,62%14,62% 14,62%14,62%14,62% 14,62%14,62%14,62% 14,62%14,62%14,62% 14,62%14,62%14,62% 14,62%14,62%14,62%14,62% 14,62%14% 14,62%14,62%14,62%14,62%14% 1	nd Rootwars % of Celebory SO 05956 0.04956 0.04756 2.04956
Importous Cover In Udends Zono - Totel Proposed Importous Cover - Totel Allowed Importous Cover Proposed Importous Cover On Stopss Stops CarlosoftesAc 1.5 - 25% 25 - 25%	021 43.54 3.01 0.02	E./Iting And Cl Acres 1,030 0,000	Acres - Acres - Information of Impervices Stat Cotheoport 20,1128, 0,2075, 0,0075,	12.11% 13.99% Cover Odomente Acres - 4.940 0.040 0.040 0.050 0.150 6.150	and Roodways. 35 of Celebrary. 0.7455 0.37% 2.77% Acres	alidng An more vice 0.000 0.000 0.000 0.000 0.000 0.000	Acres - Acres - 	0.76% 0.76% *Cover 0.000 0.24% 0.000 0.000 0.000 0.000 0.000	(2) Histing (1.C.) and Roodwards % of C etcooly 0 (200%) 0 (200%) 0 (200%) Acres	4 5,780 12 2 6,000 7 2 6,000 7 2 6,000 7 2 6,000 7 4,000 1,000 1,129 0,000 1,299 1,299	Acres - Acres - Acres - di Other Cover 21.7525 0.0005 0.0005 Acres I r Parkway, S	12,75% 14,62%14,62% 14,62% 14,62% 14,62%14,62% 14,62% 14,62%14,62% 14,62% 14,62%14,62% 14,62%14,62% 14,62% 14,62%14,62%14,62% 14,62%14,62%14,62% 14,62%14,62%14,62% 14,62%14,62%14,62% 14,62%14,62%14,62% 14,62%14,62%14,62% 14,62%14,62%14,62% 14,62%14,62%14,62% 14,62%14,62%14,62% 14,62%14,62%14,62%14,62% 14,62%14% 14,62%14,62%14,62%14,62%14% 1	nd Rootwars % of Celebory SO 05956 0.04956 0.04756 2.04956
Importous Cover In Udends Zono - Totel Proposed Importous Cover - Totel Allowed Importous Cover Proposed Importous Cover On Stopss Stops CarlosoftesAc 1.5 - 25% 25 - 25%	021 43.54 3.01 0.02	E./Iting And Cl Acres 1,030 0,000	Acres - Acres - Information of Impervices Stat Cotheoport 20,1128, 0,2075, 0,0075,	12.11% 13.99% Cover Odomente Acres - 4.940 0.040 0.040 0.050 0.150 6.150	and Roodways. 35 of Celebrary. 0.7455 0.37% 2.77% Acres	0.040 3 0.010 4 0.010 4 0.	Acres - Acres - Control -		(2) Histing (1.C.) and Roadways Stof Category 7224115 0,0005 0,00	Subding A Bubding A	Acres - Acres - error vic Core S of Cricacor 21,755 0,2755 0,000% Acres	12,75% 14,52%14,52% 14,52% 14,52% 14,52% 14,52%14,52% 14,52% 14,52% 14,52%14,52% 14,52% 14,52%14,52% 14,52% 14,52% 14,52%14,52% 14,52% 14,52%14,52% 14,52% 14,52%14,52% 14,52% 14,52%14,52% 14,52%14,52% 14,52% 14,52%14,52% 14,52%14,52% 14,52%14,52% 14,52%14,52% 14,52%14,52% 14,52%14,52% 14,52%14,52% 14,52%14,52% 14,52%14,52% 14,52%14,52% 14,52%14,52% 14,52%14,52% 14,52%14,52% 14,52%14,52% 14,52%14,52% 14,52%14,52% 14,52%14,52% 14,52%14,52% 14,52%14,52%14,52% 14,52%14,52%14,52% 14,52%14	nd Roodwars % of Critory 90.093% 0.395% 0.297% 2.09% Arrs
Ingenvious Cover In Udends Zono = Totel Proposed Impervious Cover Totel Allowed Impervious Cover Proposed Impervious Cover On Slopes Stops Ontectoffes 15 - 25% 2 - 35%	021 43.54 3.01 0.02	E./Iting And Cl Acres 1,030 0,000	Acres - Acres - Information of Impervices Stat Cotheoport 20,1128, 0,2075, 0,0075,	12.11% 13.99% Cover Odomente Acres - 4.940 0.040 0.040 0.050 0.150 6.150	and Roodways. 35 of Celebrary. 0.7455 0.37% 2.77% Acres	0.040 3 0.010 4 0.010 4 0.	Acres - Acres - 		(2) Histing (1.C.) and Roadways Stof Category 7224115 0,0005 0,00	Subding A Bubding A	Acros - Acros - Acros - di Other Core - 21.7525 - 0.2075 - Acros - n.000% - Acros	12,75% 14,52%14,52% 14,52% 14,52% 14,52% 14,52%14,52% 14,52% 14,52% 14,52%14,52% 14,52% 14,52%14,52% 14,52% 14,52% 14,52%14,52% 14,52% 14,52%14,52% 14,52% 14,52%14,52% 14,52% 14,52%14,52% 14,52%14,52% 14,52% 14,52%14,52% 14,52%14,52% 14,52%14,52% 14,52%14,52% 14,52%14,52% 14,52%14,52% 14,52%14,52% 14,52%14,52% 14,52%14,52% 14,52%14,52% 14,52%14,52% 14,52%14,52% 14,52%14,52% 14,52%14,52% 14,52%14,52% 14,52%14,52% 14,52%14,52% 14,52%14,52% 14,52%14,52%14,52% 14,52%14,52%14,52% 14,52%14	nd Roodwars % of Critory 90.093% 0.395% 0.297% 2.09% Arrs
Importous Cover In Udends Zono - Totel Proposed Importous Cover - Totel Allowed Importous Cover Proposed Importous Cover On Stopss Stops CarlosoftesAc 1.5 - 25% 25 - 25%	021 	E./Iting And Cl Acres 1,030 0,000	Acres - Acres - Information of Impervices Stat Cotheoport 20,1128, 0,2075, 0,0075,	12.11% 13.99% Cover Odomente Acres - 4.940 0.040 0.040 0.050 0.150 6.150	and Roodways. 35 of Celebrary. 0.7455 0.37% 2.77% Acres	0.040 3 0.010 4 0.010 4 0.	Acres - Acres - Control -		(2) Haling (.C.) 30 of Construction 30 of Construction 10 const 10 const	45,780 E 86,000 T 80,000 T 80,000 T 1,179 0,021 0,000 1,293 1,179 0,000 1,293 1,179 0,000 1,293 1,179 0,000 1,293 1,179 0,000 1,293 1,179 0,000 1,293 1,179 0,000 1,293 1,179 0,000 1,293 1,179 0,000 1,179 1,179 0,000 1,179 0,000 1,179 0,000 1,179 1,179 0,000 1,179 1,000 1,293 1,179 1,000 1,293 1,179 1,000 1,293 1,179 1,000 1,0	Acres - Acres - Acres - hd Other Coer Si of Catesory. 21.7525 0.00005 0.00005 0.0005 0.0005 0.00005 00000000	12,75% 14,52%14,52% 14,52% 14,52% 14,52% 14,52%14,52% 14,52% 14,52% 14,52%14,52% 14,52% 14,52%14,52% 14,52% 14,52% 14,52%14,52% 14,52% 14,52%14,52% 14,52% 14,52%14,52% 14,52% 14,52%14,52% 14,52%14,52% 14,52% 14,52%14,52% 14,52%14,52% 14,52%14,52% 14,52%14,52% 14,52%14,52% 14,52%14,52% 14,52%14,52% 14,52%14,52% 14,52%14,52% 14,52%14,52% 14,52%14,52% 14,52%14,52% 14,52%14,52% 14,52%14,52% 14,52%14,52% 14,52%14,52% 14,52%14,52% 14,52%14,52% 14,52%14,52%14,52% 14,52%14,52%14,52% 14,52%14	nd Roodwars % of Critory 90.093% 0.395% 0.297% 2.09% Arrs
Importous Cover In Udends Zono - Totel Proposed Importous Cover - Totel Allowed Importous Cover Proposed Importous Cover On Stopss Stops CarlosoftesAc 1.5 - 25% 25 - 25%	021 	E./Iting And Cl Acres 1,030 0,000	Acres - Acres - Information of Impervices Stat Cotheoport 20,1128, 0,2075, 0,0075,	12.11% 13.99% Cover Odomente Acres - 4.940 0.040 0.040 0.050 0.150 6.150	and Roodways. 35 of Celebrary. 0.7455 0.37% 2.77% Acres	0.040 3 0.010 4 0.010 4 0.	Acres - Acres	0.26% 0.76% 0.76% 0.25% 0.25% 0.25% 0.25% 0.25% 0.25% 0.25% 0.25% 0.25% 0.25% 0.25%	(Existing (.C.) Stor Concerns Stor Concerns Corres Across	Suiding A Building A Buildi	Acres - Acres - Acres - hd Other Cover St of Categoory, 21,71225 0,57256 0,00075 0,0000000000	12.75% 14.52%	nd Roodwars % of Critory 90.093% 0.395% 0.297% 2.09% Arrs
Importous Cover In Uslands Zono - Total Proposed Importous Cover - Total Allowed Importous Cover Proposed Importous Cover On Stopes Stope Categorytes Stope Categorytes 1525% 2555% Cover 35%	021 	E./Iting And Cl Acres 1,030 0,000	Acres - Acres - Information of Impervices Stat Cotheoport 20,1128 0,2075 0,0075	12.11% 13.99% Cover Odomente Acres - 4.940 0.040 0.040 0.050 0.150 6.150	and Roodways. 35 of Celebrary. 0.7455 0.37% 2.77% Acres	0.040 3 0.010 4 0.010 4 0.	Acres - Acres	0.26% 0.76% 0.76% 0.25% 0.25% 0.25% 0.25% 0.25% 0.25% 0.25% 0.25% 0.25% 0.25% 0.25%	(Existing (.C.) Stor Concerns Stor Concerns Corres Across	Suiding A Building A Buildi	Acres - Acres - Acres - hd Other Coer Si of Catesory. 21.7525 0.00005 0.00005 0.0005 0.0005 0.00005 00000000	12.75% 14.52%	nd Roodwars % of Critory 90.093% 0.395% 0.395%
Impervious Cover In Uslands Zono - Total Proposed Impervious Cover - Total Allowed Impervious Cover Proposed Impervious Cover On Stopsa Stops Cartescortes	021 	E./Iting And Cl Acres 1,030 0,000	Acres - Acres - Information of Impervices Stat Cotheoport 20,1128 0,2075 0,0075	12.11% 13.99% Cover Odomente Acres - 4.940 0.040 0.040 0.050 0.150 6.150	and Roodways. 35 of Celebrary. 0.7455 0.37% 2.77% Acres	0.040 3 0.010 4 0.010 4 0.	Acres - Acres	0.26% 0.76% 0.76% 0.25% 0.25% 0.25% 0.25% 0.25% 0.25% 0.25% 0.25% 0.25% 0.25% 0.25%	(Existing (.C.) Stor Concerns Stor Concerns Corres Across	Suiding A Building A Buildi	Acres - Acres - Acres - hd Other Cover St of Categoory, 21,71225 0,57256 0,00075 0,0000000000	12.75% 14.52%	nd Roodwars % of Critory 90.093% 0.395% 0.395%
Importous Cover In Uslands Zono - Total Proposed Importous Cover - Total Allowed Importous Cover Proposed Importous Cover On Stopes Stope Categorytes Stope Categorytes 1525% 2555% Cover 35%	021 	E./Iting And Cl Acres 1,030 0,000	Acres - Acres - Information of Impervices Stat Cotheoport 20,1128 0,2075 0,0075	12.11% 13.99% Cover Odomente Acres - 4.940 0.040 0.040 0.050 0.150 6.150	and Roodways. 35 of Celebrary. 0.7455 0.37% 2.77% Acres	E CORLO 332 R 0.3 0 FF R 0.4	Acres - Acres - Corres - NotCateson Lasts - Outors Outors Acres Acres Marca Acres Marca Acres Ac		(Existing (.C.) Statisting (.C.) Statisting (.C.) Access Access Access Access EXHI SED Q1	Subdrag A meaning A	Acres - Acres - Acres - di Corer 5% of Catacory, 21,7525 0,0005 0,0005 Acres - 27-0640 FA: - - -2 -2 -2 -2	12.75% 14.52%	nd Roodwars % of Critory 90.093% 0.395% 0.395%
Importous Cover In Udends Zono - Totel Proposed Importous Cover - Totel Allowed Importous Cover Proposed Importous Cover On Stopss Stops CarlosoftesAc 1.5 - 25% 25 - 25%	021 	E./Iting And Cl Acres 1,030 0,000	Acres - Acres - Information of Impervices Stat Cotheoport 20,1128 0,2075 0,0075	12.11% 13.99% Cover Odomente Acres - 4.940 0.040 0.040 0.050 0.150 6.150	and Roodways. 35 of Celebrary. 0.7455 0.37% 2.77% Acres	E CARLO 35 THE CARL OF THE CA	Acres - Acres - Acres - Corres - NofCatosoci Lastis - Outors - Outors - Acres		(Existing (.C.) Statisting (.C.) Statisting (.C.) Access Access Access Access EXHI SED Q1	Suiding A mentar Acres 1.179 0.021 0.000 1.293 1.293 1.293 BIT L - Q2 Scale:	Acres - Acres - Acres - - - - - - - - - - - - - - - - - - -	12.75% 14.52%	nd Roodwars % of Critory 90.093% 0.395% 0.395%
Importous Cover In Udends Zono - Totel Proposed Importous Cover - Totel Allowed Importous Cover Proposed Importous Cover On Stopss Stops CarlosoftesAc 1.5 - 25% 25 - 25%	021 	E./Iting And Cl Acres 1,030 0,000	Acres - Acres - Information of Impervices Stat Cotheoport 20,1128 0,2075 0,0075	12.11% 13.99% Cover Odomente Acres - 4.940 0.040 0.040 0.050 0.150 6.150	and Roodways. 35 of Celebrary. 0.7455 0.37% 2.77% Acres	E CARLO 35 R 0.30 0 F R 0.30 0 F R 0.30 0 F R 0.30 0 F 0.050	Acres - Acres - Corres - NotCateson Lasts - Outors Outors Acres Acres Marca Acres Marca Acres Ac		(Existing I.C.) and Roadwards Soft Catacoty, 72,4413 Across Across Across EXHI SED Q1 ESIDENCE	Subding A meaning A	Acres - Acres - Acres - Acres - Acres - Com St of Citescory, 21,7525, 0,0005, Acres - Acres - - - - - - - - - - - - - - - - - - -	12.75% 14.52%	27-2453

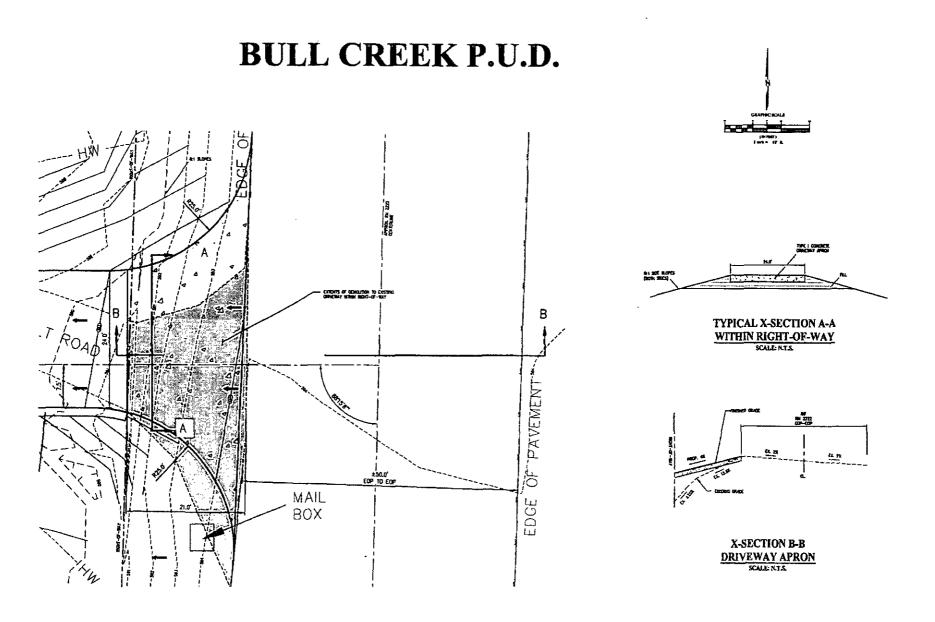

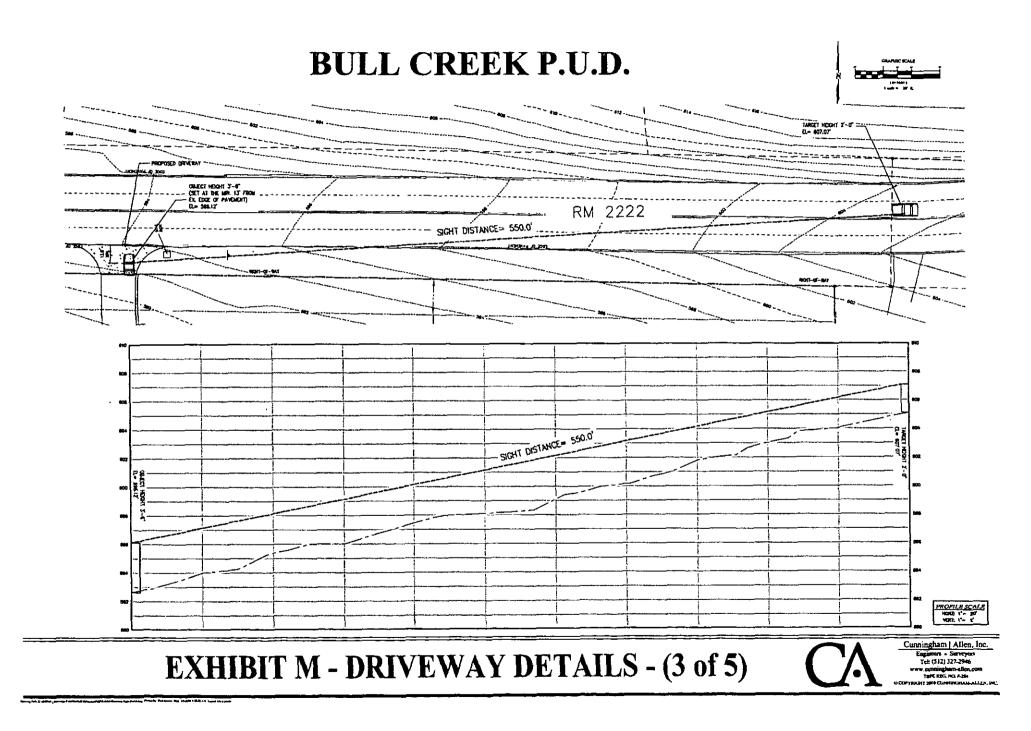


EXHIBIT M - DRIVEWAY DETAILS - (1 of 5)





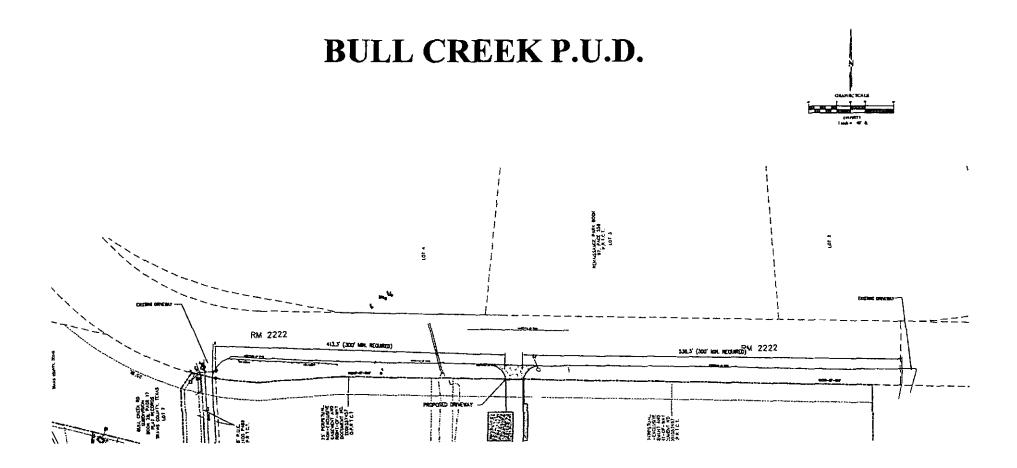
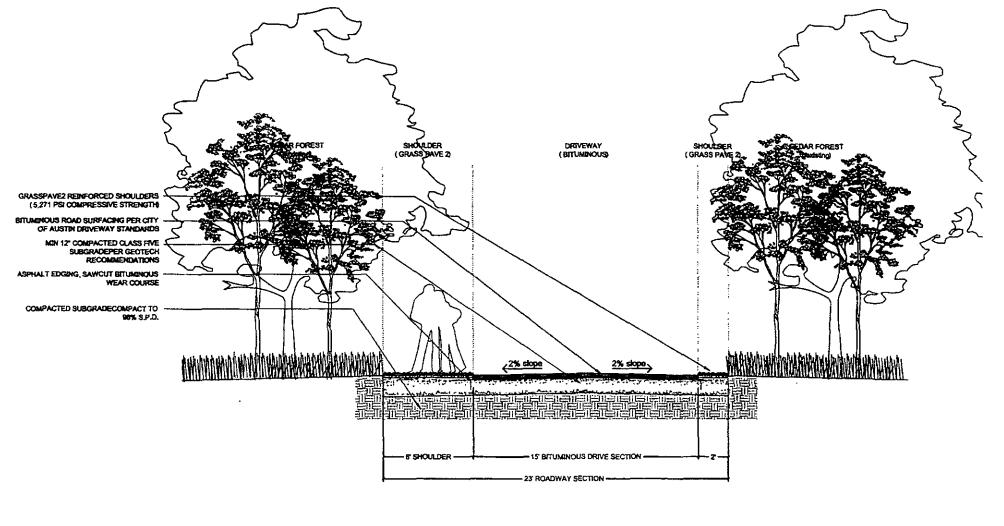


EXHIBIT M - DRIVEWAY DETAILS - (4 of 5)

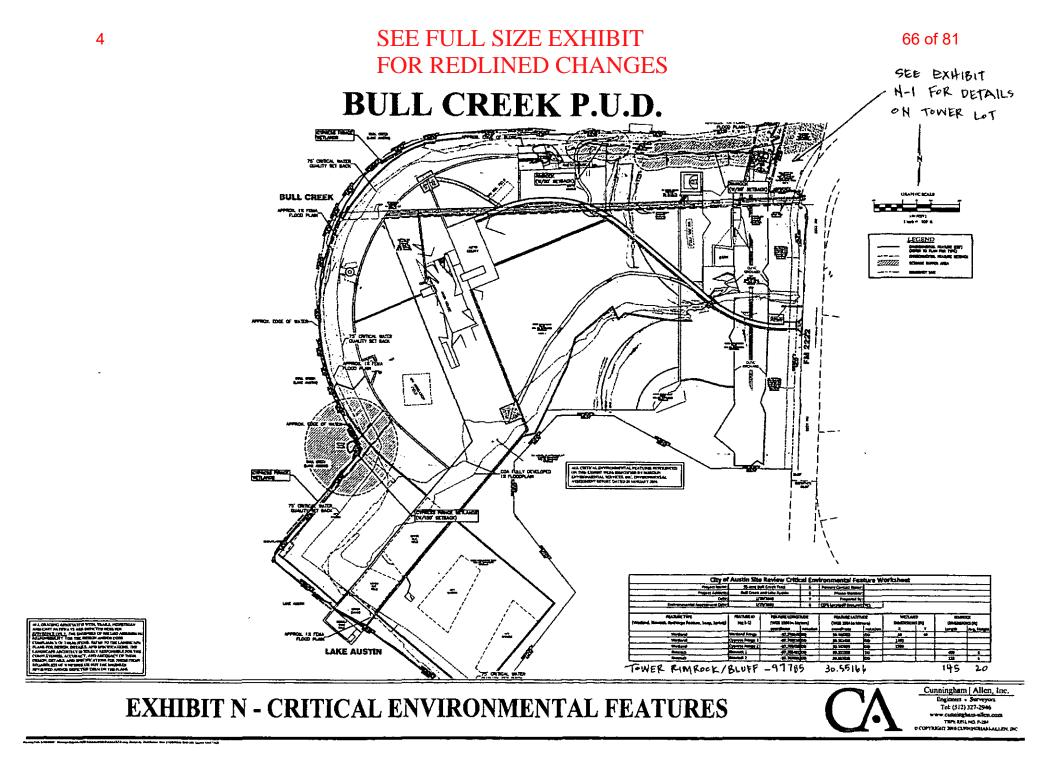
Cunningham | Allen, Inc. Engineers - Sarveyers Tel: (512) 327-2946 www.emaigham-allen.com 1941 USL: No. F.Sas to corversal and Allen, an

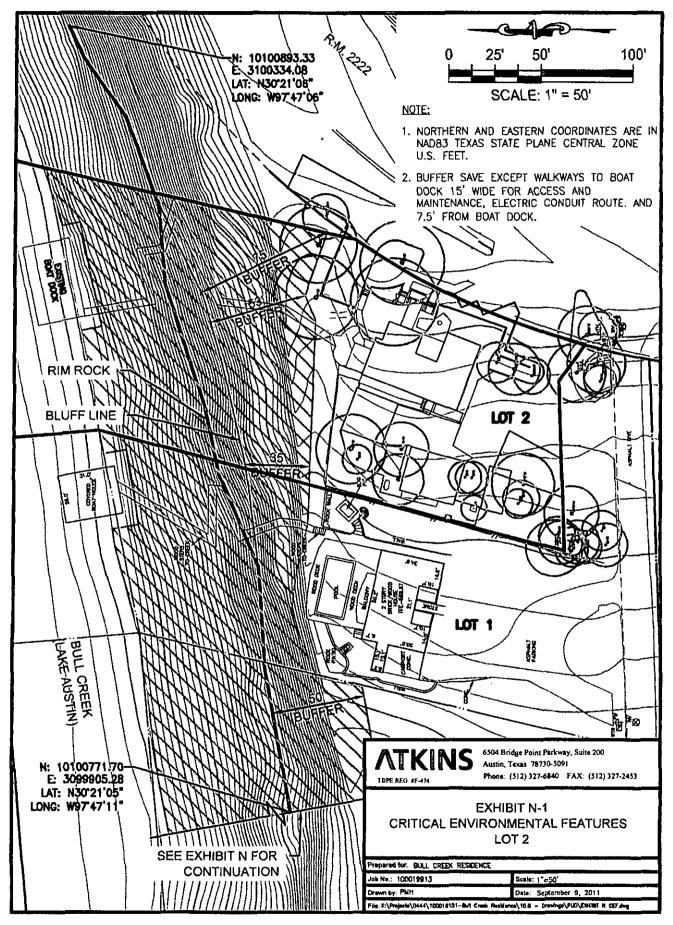


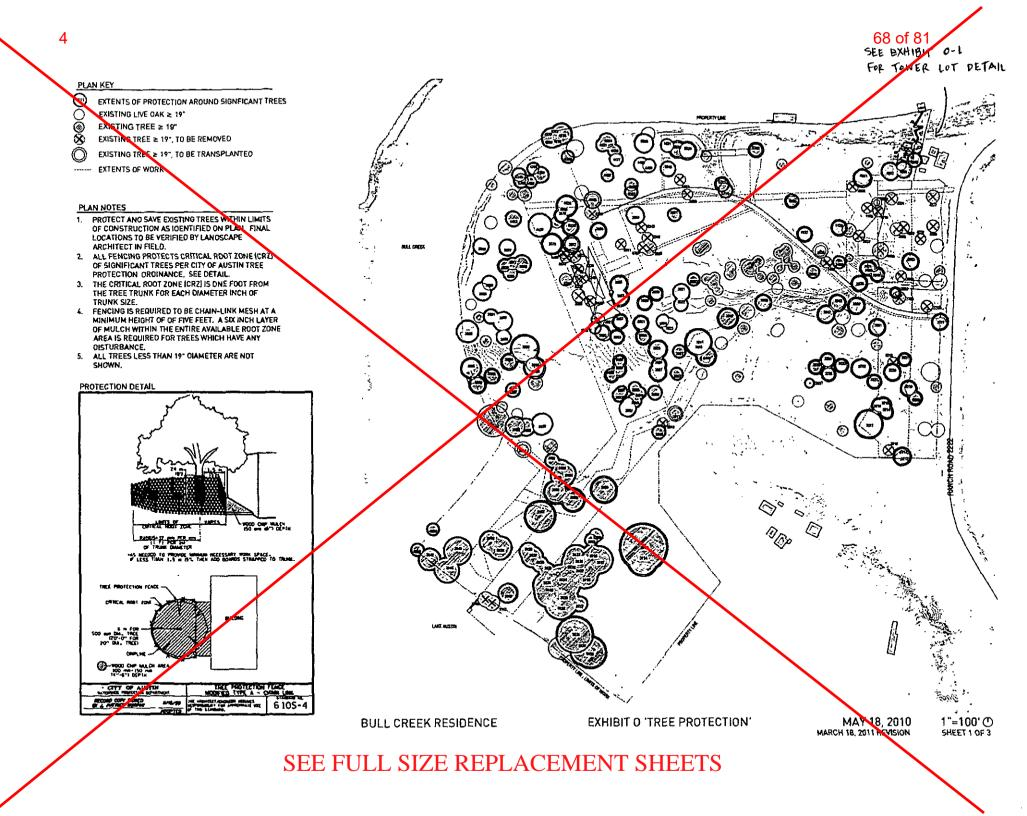
1 BITUMINOUS DRIVEWAY SECTION - TYP.

EXHIBITM DRIVEWAY DETAILS

BULL CREEK RESIDENCE PAGE 5 OF 5

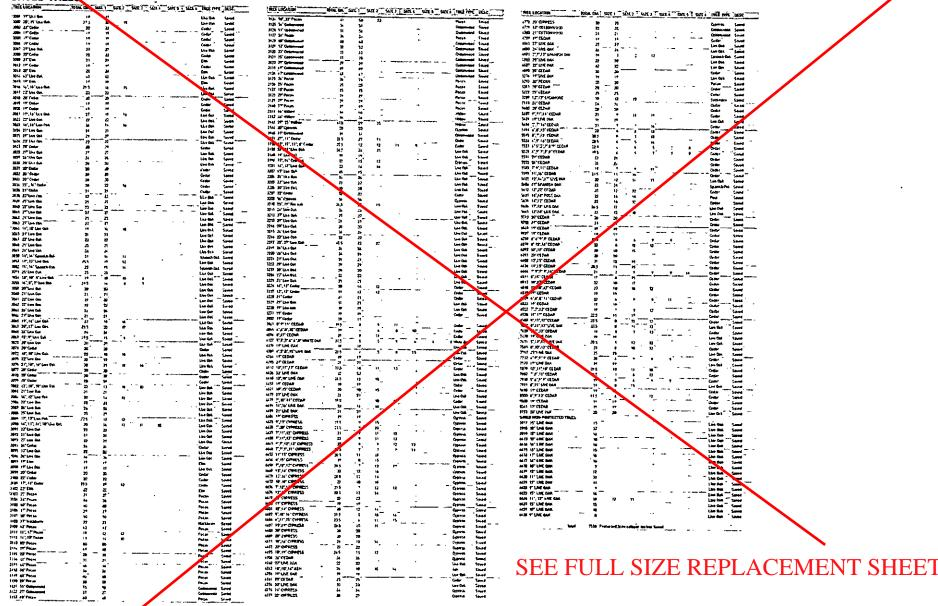






SAVED TREES

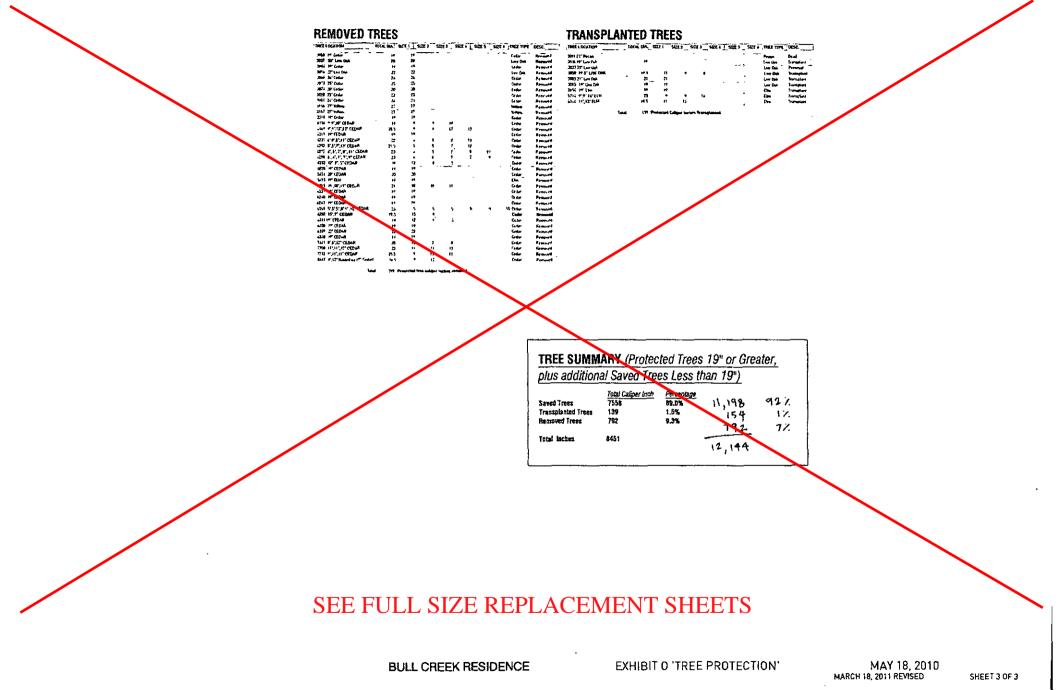
4

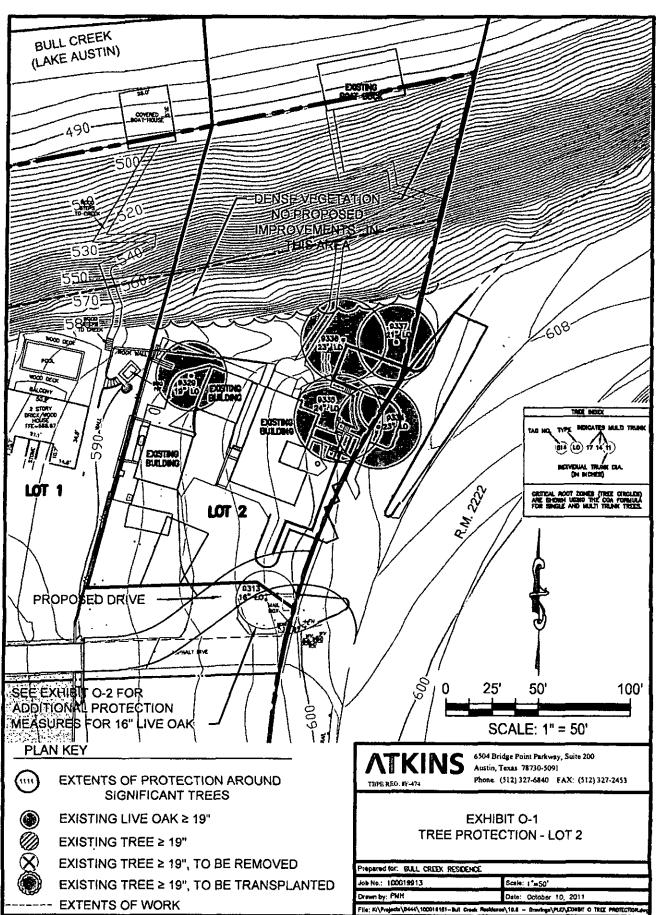


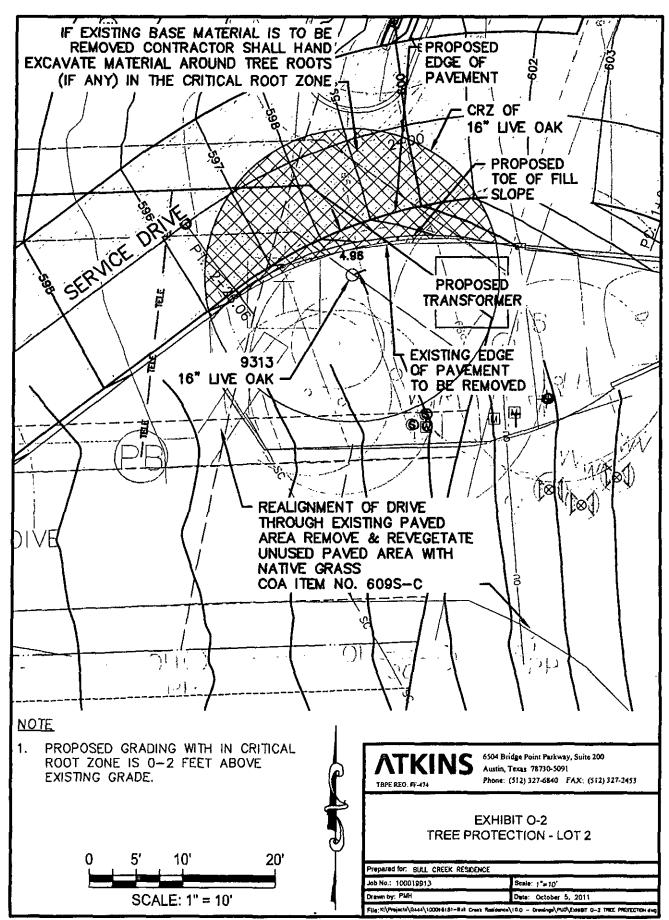
BULL CREEK RESIDENCE

EXHIBIT 0 'TREE PROTECTION'

MAY 18, 2010 MARCH 18, 2011 REVISED







		BULL CREEK PUD AMENDMENT (C814-2009-0139.03)	
A	Current Code	Current PUD	Pro
Acreage		Tract One: 53.8741 AC Tract Two: 0.83 AC (Tower Lot) 54.7041 AC	54.7041 AC - 0.102 AC (for ROW dedication
Use		Residential use.	Residential use with ability to convert to cu include: art studio, classroom and meeting
		Part 5.A2 - Crop production and urban farm use allowed, MODIFIED to allow an urban farm on site of greater than 5 acres;	Owner may construct/place additional sust including but not limited to solar panels, ba
		Part 5.A.4 - Accessory Use for Principal Residential Use, MODIFIED to allow for two guest houses;	other components of a micro grid at location compliance with applicable City of Austin r
		Part 5.A.5 - Home occupation regulations, MODIFIED so that home occupation may occur within the primary residence, the Tower Lot or accessory structures and may include the occupant of the primary residence and staff (household management, domestic service household maintenance, landscaping, security, bookkeeping and personnel working for owner or owner's non-profit foundation;	
Zoning		PUD zoning with Lake Austin Residence (LA) district.	PUD zoning with Lake Austin Residence (I
Zonny		 It should be noted that cultural services is a conditional use under the LA district. 	This PUD amendment proposes to make of Property.
Jurisdiction		Austin, Full Purpose	Austin, Full Purpose
Water Quality	Required for all development if the total of new or	The PUD is subject to the Comprehensive Watershed Ordinance (CWO) which does not require water quality if the	The regulations that apply to the PUD toda
	redeveloped impervious cover exceeds 8,000 SF.	impervious cover is less than 20%.	PUD is subject to the Comprehensive Wat impervious cover before controls are requi
			Upon approval of this PUD amendment an new parking lots and new buildings greater described in Section 1.6.7 of the ECM, to t required by code. This may include: rain g porous pavement, non required vegetation
Drainage	No detention is required.	Part 5.G.1 - MODIFIED so that a drainage easement dedicated to the public is not required for flows onto the	During most lower intensity storms, the exi
		Property; the Property shall accept flows from adjacent tracts in accordance with natural drainage patterns. An easement for the FEMA floodplain shall satisfy dedication requirements along Lake Austin;	detention volume which prevent water from Additionally, the proposed habitat pond wil volume for the area, further eliminating dir
		Exhibit D Notes - owner shall continue to accept and convey all offsite runoff through Property; not increase the velocity of the runoff beyond the Property, including appropriate detention, if necessary; operate, maintain, replace, upgrade and repair any natural drainage ways and related facilities; allow COA to inspect drainage area with prior written notice / appointment	
Floodplain Modification	Modifications are allowed under certain conditions.	None.	The PUD proposes to allow additional art p deck, a pedestrian footbridge and a low wa riparian aquatic plantings within the floodpl adverse impact within the floodplain. This i additional storage volume.
			Additionally the following will be met: 1. Objects will be designed to withstand the 2. Objects will not include occupiable space 3. Objects will be made of floodable mater
			4. Compensatory volume removal to the ol
Impervious Cover	Per Watershed: 30% Net Site Area with 18% in WQTZ Per LA zoning: -20% on slope with a gradient of 25% or less; -10% on a slope with a gradient of more than 25% and	Part.5.B.1 - Maximum impervious cover is 15% (net site area). MODIFIED to allow impervious cover to be calculated over the entire Property and not a lot by lot basis	Maximum impervious cover will be limited
	not more than 35%;		
CWQZ	-0% on slopes greater than 35% Development is prohibited except for minor	Currently the PUD provides for 6.973 acres of CWQZ with the CWQZ extending into the property 75-ft from the 492.8	Under current conditions the CWOZ is est
UNIC		contour line. Part 5.D.2.a - MODIFIED to allow the following improvements within the critical water quality zone - migratory bird	the Property is comprised of 6.973 acres of use, the property will be subject to the WP within the CWQZ.
		habitat, bird bath facilities, decks levees, trails, sidewalks, boardwalk, remnant foundation, terraces, sky space structure, security equipment, wiring, swimming area and related facilities	Part 5.D.2.a - Is MODIFIED to include revi exclosure, existing and proposed guest ho electrical, weir systems, and artwork and it
CWQZ crossing		None	None

Proposed PUD ation) = 54.6021 AC

cultural services with accessory uses that may ing facilities.

ustainability facilities on the Property in the future battery storage, wind appliances, thermal energy, and ations to be determined. Such facilities shall be in requirements.

(LA) district.

cultural services a by-right permitted use of the

day do not require water quality controls since the atershed Ordinance, which allows up to 20% uired.

and upon conversion of the Property to a civic use, ter 8,000 SF will provide water quality controls, as to treat 100% percent of the water quality volume n gardens, vegetative filter strips, pervious pavers,

existing arroyo and lower meadow provide some om being discharged directly into Lake Austin. will provide an additional 40,000 cubic feet of storage direct discharge to Lake Austin.

t pieces, boardwalks, sidewalks, a habitat pond, a water crossing over the arroyo, trees, shrubs and plain. Such improvements will be designed to have no is is due to the excavation of the pond to create

the flood forces aces terials

object's volume above natural ground will be provided ed to 20% (net site area).

established 75 ft. from the 492.8 contour line. Currently of CWQZ. Upon conversion of the property to a civic VPO and approximatly 10.256 acres will be located

evised locations for the habitat pond, riparian habitat, nouse, pervious and impervious walkways, site its supporting foundations

Critical Environmental Features (CEF)		Part 5.D.3 - MODIFIED to allow for CEF to be located on a residential lot; Part 5.D.4 - MODIFIED to provide buffer requirements for the CEFs on the Property, in accordance with Exhibit N; Part 5.D.5 - Section 25-8-282 (Wetland Protection) of the Code do not apply to any man made environmental features; Part 5.D.10.a-c - 40' limit of construction shall be maintained from Rimrock 1 and 2; the 10' wide area with the CEF buffer that is disturbed during construction must be revegetated with plants and seeds from the COA; erosion and sedimentation controls must be placed at the limits of construction; Part 5.D.11 - The following may be located within the buffer area: trails, existing retaining wall, proposed trees, stone stairs, regraded slope, migratory habitat for waterfowl, raised wood boardwalk, native plant garden, security equipment, wiring and related facilities	Part 5.D.11 - The following improvements buffer areas: trails, habitat pond & riparian boat house, proposed trees, stone stairs, r foundations, raised wood boardwalk, pervi security equipment, wiring, and related fac
Open Space	Equals or exceeds 10 percent of the residential tracts,	Exhibit G - Environmental impact: restore or protect open areas	Open space within the PUD will exceed 50
	15 percent of the industrial tracts, and 20 percent of the nonresidential tracts within the PUD.		
Cut/Fill	No greater than 4 feet of cut or fill is allowed.	Section 25-8-341 (Cut Requirements) of the Code is modified to allow cuts to exceed four feet in accordance with Exhibit J. (PUD was approved to allow 16.402 feet of cut.)	Proposed cut for the habitat pond shall no exceed 8 feet. This request is in keeping PUD.
		Section 25-8-342 (Fill Requirements) of the Code is modified to allow fills to exceed four feet in accordance with Exhibit J. (PUD was approved to allow 11.551 feet of fill.)	
Construction on Slopes	35%	Part 5.B.3 - MODIFIED to allow for development of guest house and recreation building on limited gradients that exceed 35% in accordance with Exhibit K; Part 5.D.5 - MODIFIED to allow small portions of building and parking areas to be constructed on slopes greater than 25%, as shown on Exhibit K. Terracing shall be optional for portions of the slopes that are not constructed on, but spanned by a building.	No buildings proposed on slopes exceedir
Tree Protection	caliper inches associated with native protected size trees; and preserves 75% of all of the native caliper inches. Hill County Overlay requires compensation for the removal of native trees over 6" and clusters of three or	Amended Tree Protection (Exhibits O - 1 and O- 2); Part 5.D.9 - MODIFIED to allow only trees of 8" and greater diameter to be surveyed and for single family tree regulations to apply; Exhibit D Notes, 7 - Trees on Tower Lot shall be subject to the Heritage Tree Ordinance; Exhibit E (previously, now Exhibit F) - removal of invasive species, addition of Native Hardwood Tree Plantings	All heritage trees shall be preserved. To c trees/large shrubs have been planted. In a transplanted on the property totaling 550.5 respectively. All trees onsite are maintained horticulturist. Additionally the health of the conjunction with a tree care plan. Future plans include the import of 20 large Live Oak and Cedar Elm), and approximat approximately 3,000 more understory trees Bur Oak Trees ranging from 7 - 12.75 calif part of the future scope of work. This PUD amendment will restore and enh and planting of herbaceous, understory, ar acres of woodland habitat enhancements i 1.10 acres of floodplain forest enhanceme acres of escarpment woodlands. For more information, please see the Rest
Green Building	Tier Two - 3 Star	Per Exhibit G: <u>Water conservation:</u> reuse of greywater, irrigation from Lake Austin and water conservation; <u>Energy Use</u> : green roof, photovoltaics, commissioning, green energy subscription, geothermal, reduced lighting loads, reduced site levels, energy use efficiency through glass performance, maximize vegetated areas; <u>Environmental impact</u> : stormwater runoff and water quality for watershed protection, reduced impervious cover, recycling storage, bicycle storage for staff, certified wood, construction waste management, utilizing existing site features, restore or protect open areas	The PUD will achieve a 2-Star AEGB ratin Use Plan: "All future buildings associated with the civ the Austin Energy Green Building program time a rating registration application is sub Owner may construct/place additional sust including but not limited to solar panels, ba other components of a microgrid at locatio compliance with applicable City of Austin r

is may be located within the 150-ft emergent wetland an habitat, existing retaining wall, restored existing , regraded slope, artwork and its supporting vious and impervious walkways, native plant garden, acilities.
500/
50% upon conversion to a civic use.
ot exceed 8 feet and proposed fill for berm shall not
g with the previous cut / fill allowances of the original
ling 35%.
data over 220 economy trace and 500 understand
a date, over 230 canopy trees and 500 understory a addition twelve mature live oaks have also been .5 caliper inches and 148.5 caliper inches, ned and monitored by an onstaff certified ne trees is observed by certified arborists in
ge caliper, transplanted Class A trees (predominately ately 1,670 caliper inches of canopy trees, and es and shrubs. Approximately 23 existing Pecan and liper inches will also be relocated on the Property as
nhance the existing woodlands through the seeding and canopy species. Proposed actions includes 7.28 s including 1.20 acres of floodplain forest expansion, nents, 2.30 acres of lowland woodlands, and 2.68
storation Plan for guidance.
ing. The following note has been added to the Land
civic use will achieve a two-star or greater rating under m using the applicable rating version in effect at the Jbmitted for the building."

sustainability facilities on the Property in the future s, battery storage, wind appliances, thermal energy, and ations to be determined. Such facilities shall be in tin requirements.

CODE MODIFICATIONS

- 1. Section 25-2-491(C) is modified to allow cultural services as a by-right additional permitted use of the Property.
- 2. Section 25-2-897 (*Accessory Uses for a Principal Civic Use*) of the Code is modified to allow an art studio, classroom, meeting facility, gift shop, coffee bar, snack shop, and cafeteria, as an accessory use to a principal civic use.
- 3. Section 25-2-1124 of the Code is modified to allow a maximum building height of 35 feet for a civic use and its related accessory uses. Artwork is excluded from the height limitation.
- 4. Section 25-6-472(A) Appendix A is modified to require a minimum of 50 parking spaces, but no more than 100 parking spaces, for a civic use and its related accessory uses.
- 5. Development of the Property shall not be subject to Chapter 25-2, Subchapter E Design Standards and Mixed Use, Section 2.2, 2.3, 2.4, 2.8, and Article 3.
- 6. Section 25-5-81(B) of the Code is modified to allow an expiration date of 10 years after a site plan is approved for a civic use.
- 7. Sections 307.1, 609.6, and 721.1 of the 2015 Uniform Plumbing Code, and such codes as amended from time to time, are modified to allow private utility lines to cross lot lines if contained within a private easement.
- 8. Section 25-8-341 (*Cut Requirements*) of the City Code is modified to allow cuts to exceed four feet to allow for the construction of the proposed habitat pond as shown in Exhibit J.
- 9. Section 25-8-342 *(Fill Requirements)* is modified to allow fills to exceed four feet for the construction of the berm as shown in Exhibit J.
- 10. Section 325-8-261(C) is modified to allow the habitat pond, riparian habitat, exclosures, existing and proposed guest house, caretaker residence, pervious & impervious walkways, low water crossings, site electrical, weir systems, and artwork and its supporting foundations within the critical water quality zone. This code section is also modified to allow cut and fill as required for the above improvements in accordance with Exhibit J.
- 11. Section 25-2-1122 (*Floor to Area Ratio of a Nonresidential Building*) is modified to allow artwork and its supporting foundations and buildings associated with the civic use to be excluded from FAR calculations.
- 12. Section 25-2-551(B)(3) is modified to allow additional improvements within the shoreline setback area including: a habitat pond and artwork and its supporting foundations.
- 13. Expanding upon the existing code modifications referenced in Part 5 Section D(11) of the approved PUD Ordinance No. 20111215-079, Section 25-8-281 (*Critical Environmental Features*) and Section 25-2-282 (*Wetland Protection*) of the Code is modified to allow the following improvements within the 150-ft wide buffer for the emergent wetland fringe and fringe wetland located within Bull Creek: habitat pond and riparian habitat, artwork and its supporting foundations; pervious and impervious walkways, and the restored existing boat house.

	BULL CREEK PUD AMENDMENT	(C814-2009-0139.03)
	Tier One Requirement	Superior
	Meet the objectives of the City Code Provide for development standards that achieve equal or greater consistency with the goals in Section 1.1 (General Intent) than development under the regulations in the Land Development Code. Section 1.1 states that "[t]his division provides the procedures and minimum requirements for a planned unit development zoning district to implement the goals of preserving the natural environment, encouraging high quality development and innovative design, and ensuring adequate public facilities and services.	The PUD meets the objectives of City Code. The PUD encourages high quality development, innovative design, preservation of the natural environment.
Open Space	Provide a total amount of open space that equals or exceeds 10 percent of the residential tracts, 15 percent of the industrial tracts, and 20 percent of the nonresidential tracts within the PUD, except that: 1.a detention or filtration area is excluded from the calculation unless it is designed and maintained as an amenity; and 2. the required percentage of open space may be reduced for urban property with characteristics that make open space infeasible if other community benefits are provided.	Open space within the Bull Creek PUD currently exceeds 50% and upon conversion of the Property to a civic use.
Green Building	Comply with the City's Planned Unit Development Green Building Program	The PUD will achieve a 2-Star AEGB rating. The following note ha the Land Use Plan: "All future buildings associated with the civic use will achieve a two rating under the Austin Energy Green Building program using the a version in effect at the time a rating registration application is subm building."
Neighborhood Plans, Historic Areas, Compatibility	Be consistent with applicable neighborhood plans, neighborhood combining district regulations, historic area and landmark regulations, and compatible with adjacent property and land uses	There are no applicable neighborhood plans, neighborhood combir regulations, historic areas, or land mark regulations for the Propert compatible with the adjacent properties and land uses.
Environmental Preservation	Provide for environmental preservation and protection relating to air quality, water quality, trees, buffer zones and greenbelt areas, critical environmental features, soils, waterways, topography, and the natural and traditional character of the land	The PUD will provide environmental preservation and protection the through a combination of the preservation and enhancement of op- stormwater infrastructure integrated throughout the site, restoration planting of additional trees, heightened floodplain functionality, and lakeshore habitat.
Public Facilities	Provide for public facilities and services that are adequate to support the proposed development including school, fire protection, emergency service, and police facilities.	The purpose of this PUD amendment is to provide for the ability to Property to a civic use which will include the construction of public for cultural services use.

n, and encourages
d will exceed 50%
as been added to
o-star or greater applicable rating mitted for the
ining district rty. The PUD is
hroughout the site pen space, green on of riparian areas, d additional
o convert the cfacilities intended

Landscaping	Exceed the minimum landscaping requirements of the City Code.	The PUD will exceed the minimum landscaping requirements requirements requirements actions outlined by the PUD will restore and enhance plant communities to provide habitat for pollinators, birds, migrator other wildlife. The existing woodlands areas on the property will be enhanced through the seeding and planting of herbaceous, unders species. Over 40 plant species will be introduced on the site to endiversity on the property. Further, to ensure long-term viability of e superiority elements, a sustainable landscape management plan v tandem with the design and construction project. The land managintegrate ecology into planning, design, and implementation througe ecological vision for the site.
Transportation, Connectivity	Provide for appropriate transportation and mass transit connections to areas adjacent to the PUD district and mitigation of adverse cumulative transportation impacts with sidewalks, trails, and roadways.	The Property is bound by RM 2222 to the east, Bull Creek to the n Lake Austin to the southwest, and the future Holdsworth Center to Capital metro does not currently provide any transit service in the There is currently no pedestrian or bicycle infrastructure on RM 22 conversion of the Property from a residential to a civic use, the app with TxDOT and the City of Austin to address any transportation n TxDOT.
Prohibit Gated Roadways	Prohibit gated roadways	The PUD will not include any gated public right-of-ways.
Historical Preservation	Protect, enhance, and preserve areas that include structures or sites that are of architectural, historical, archaeological, or cultural significance	There are no structures on the Property that are of architectural, h archaeological, or cultural significance.
PUD Size	Include at least 10 acres of land, unless the property is characterized by special circumstances, including unique topographic constraints	The PUD exceeds the 10 acre minimum requirement.
Commercial Design Standards	Comply with Chapter 25-2, Subchapter E (Design Standards and Mixed Use)	The PUD will comply with Subchapter E of the City's Land Develop except as modified by the PUD.
	Inside the urban roadway boundary depicted in Figure 2, Subchapter E, Chapter 25 2 (Design Standards and Mixed Use), comply with the sidewalk standards in Section 2.2.2., (Core Transit Corridors: Sidewalks And Building Placement)	The Property is not located inside the urban roadway boundary.
	Contain pedestrian-oriented uses as defined in Section 25-2-691(C) (Waterfront Overlay District Uses) on the first floor of a multi-story commercial or mixed use building.	No multi-story commercial or mixed use buildings are proposed wi

	Tier Two Requirement	Superior
Open Space	Provides open space at least 10% above the requirements of Section 2.3.1.A. (Minimum Requirements). Alternatively, within the urban roadway boundary established in Figure 2 of Subchapter E of Chapter 25-2 (Design Standards and Mixed Use), provide for proportional enhancements to existing or planned trails, parks, or other recreational common open space in consultation with the Director of the Parks and Recreation Department.	

uired by City Code.
ce new and diverse
ory waterfowl, and
e restored and
rstory, and canopy
nhance existing
environmental
will be created in
gement plan will
igh a long term
north and west,
o the southeast.
general area.
222. Upon
oplicant will work
needs required by
historical,
pment Code,
ith this was is at
vith this project.
the Property to a

Complies with current code instead of asserting entitlement to follow older code provisions by application of law or agreement.	While the Property is used as a residence it shall comply with the re applicable to the Comprehensive Watershed Ordinance. Once the
	converted to a civic use it shall adhere to the Watershed Protection regulations and modifications of this PUD amendment.
Provides water quality controls superior to those otherwise required by code.	The regulations that apply to the PUD today do not require water q since the PUD is subject to the Comprehensive Watershed Ordinal up to 20% impervious cover before controls are required. However, noted that rain gardens will be constructed on the Property while it residence to treat 9,000 cubic feet of stormwater.
	Furthermore, upon approval of this PUD amendment and upon con Property to a civic use, new parking lots and new buildings greater provide water quality controls, as described in Section 1.6.7 of the 100% percent of the water quality volume required by code. This n gardens, vegetative filter strips, pervious pavers, porous pavement vegetation.
	Upon the conversion of the Property to a civic use, the project will u quality controls, as described in Section 1.6.7 of the ECM, to treat quality volume. Future water quality controls implemented with the include rain gardens, vegetative filter strips, pervious pavers, porou non required vegetation.
Provides water quality treatment for currently untreated, developed off-site areas of at least 10 acres in size.	N/A
Reduces impervious cover by five percent below the maximum otherwise allowed by code or includes off-site measures that lower overall impervious cover within the same watershed by five percent below that allowed by code.	N/A
Provides minimum 50-foot setback for at least 50 percent of all unclassified waterways with a drainage area of 32 acres.	N/A
Manual.	During most lower intensity storms, the existing arroyo and lower m some detention volume which prevent water from being discharged Austin. Additionally, the proposed habitat pond provide an addition feet of storage volume for the area, further eliminating direct discha Austin.
Provides drainage upgrades to off-site drainage infrastructure that does not meet current criteria in the Drainage or Environmental Criteria Manuals, such as storm drains and culverts that provide a public benefit.	N/A
Proposes no modifications to the existing 100-year floodplain.	Proposed modifications are minor in nature with no adverse impact COA 100-year floodplain. Onsite excavation within the floodplain is lower meadow to create a habitat pond. The fill material for the pro outside of the floodplain.
	It should be noted that the improvements proposed with this project floodplain assessment scores from fair to good or excellent.
Uses natural channel design techniques as described in the Drainage Criteria	The arroyo will be a functioning dry creek bed design utilizing natur

regulations Property is n Ordinance	
quality controls ance, which allows r, it should be t is used as a	
nversion of the r than 8,000 SF will e ECM, to treat may include: rain nt, non required	
use green water 100% of the water civic use may bus pavement, and	
meadow provide ed directly into Lake nal 40,000 cubic narge to Lake	
ct on the FEMA and is proposed at the roposed berm is	
ct will increase the	
iral limestone and	

Restores riparian vegetation in existing, degraded Critical Water Quality Zone areas.	Today most of the CWQZ in the lower meadow is comprised of peograss lawns, and meadow grasses.
	The proposed habitat pond shall incorporate a combination of ripar open water to provide a superior habitat for birds, animals, fish and invertebrates. The riparian edge plantings shall provide a diverse s vegetation.
Removes existing impervious cover from the Critical Water Quality Zone.	N/A
Preserves all heritage trees; preserves 75% of the caliper inches associated with native protected size trees; and preserves 75% of all of the native caliper inches.	All heritage trees shall be preserved. To date, over 230 canopy tree understory trees/large shrubs have been planted. In addition twelv have also been transplanted on the property totaling 550.5 caliper caliper inches, respectively. All trees onsite are maintained and mo- onstaff certified horticulturist. Additionally the health of the trees is certified arborists in conjunction with a tree care plan.
	(predominately Live Oak and Cedar Elm), and approximately 1,670 canopy trees, and approximately 3,000 more understory trees and Approximately 23 existing Pecan and Bur Oak Trees ranging from inches will also be relocated on the Property as part of the future se
	This PUD amendment will restore and enhance the existing woodla seeding and planting of herbaceous, understory, and canopy speci actions includes 7.28 acres of woodland habitat enhancements inc of floodplain forest expansion, 1.10 acres of floodplain forest enhan acres of lowland woodlands, and 2.68 acres of escarpment woodland information, please see the Restoration Plan for guidance.
Tree plantings use Central Texas seed stock native and with adequate soil volume.	All trees will be sourced from nurseries within 300 miles of the site native to the Edwards Plateu or surrounding ecoregions and will be ECM Appendix N (City of Austin Preferred Plant List), the "Grow G Adapted Landscape Plants Guide", and/or the lists provided in the
Provides at least a 50 percent increase in the minimum waterway and/or critical environmental feature setbacks required by code.	Upon conversion of the Property to a civic use, the Property will be WPO and approximatly 10.256 acres will be located within the CW in acreage is a direct result of the CWQZ increasing from 75 ft. to use and the arroyo being classified as a minor waterway under the
Clusters impervious cover and disturbed areas in a manner that preserves the most environmentally sensitive areas of the site that are not otherwise protected.	N/A

ecan groves, short-	
arian plantings and nd other selection of aquatic	
rees and 500 lve mature live oaks r inches and 148.5 nonitored by an is observed by	
Class A trees 70 caliper inches of d shrubs. n 7 - 12.75 caliper scope of work.	
llands through the cies. Proposed icluding 1.20 acres ancements, 2.30 lands. For more	
e and considered be selected from the Green Native and e Restoration Plan.	
e subject to the VQZ. The increase 100 ft. for a civic e WPO.	

	Provides porous pavement for at least 20 percent or more of all paved areas for non-pedestrian in non-aquifer recharge areas.	N/A
	Provides porous pavement for at least 50 percent or more of all paved areas limited to pedestrian use.	Upon conversion of the Property to a civic use, 50% of new walkw floodplain shall be constructed of porous pavement subject to com Standards.
	Provides rainwater harvesting for landscape irrigation to serve not less than 50% of the landscaped areas.	100% irrigation water is non-potable and comes from Lake Austin.
	Directs stormwater runoff from impervious surfaces to a landscaped area at least equal to the total required landscape area.	Runoff from the Property does not discharge directly into Lake Aus storms, runoff from impervious surfaces infiltrates into the ground the arroyo, through open vegetated swales, and over the lower me
	Employs other creative or innovative measures to provide environmental protection.	See attached supplemental summary of green infrastructure curre the Property.
		This amendment proposes to convert the existing turf lawn around native planting areas resulting in additional superior revegetation of acres. This will help increase diversity and habitat quality in the flow
		The existing septic tank and leach field for main house is planned connected to city service.
		Numerous additional "creative and innovative measures" are being the site including the creation of bird habitat and lakeshore habitat Please reference the Restoration Plan for guidance.
		Owner may construct/place additional sustainability facilities on the future including but not limited to solar panels, battery storage, win thermal energy, and other components of a microgrid at locations Such facilities shall be in compliance with applicable City of Austin
Austin Energy Green Building	Provides an Austin Energy Green Building Rating of three stars or above.	The main residence achieved a 3-star Austin Energy Green Buildir saving initiatives include the use of a vegetated green roof, solar p commissioning, smart home automation, high performance glass, supplementation.
Aus Gree		Upon conversion to civic use, new buildings associated with the cive a minimum of AEGB 2 star rating or greater.
Art	Provides art approved by the Art in Public Places Program in open spaces, either by providing the art directly or by making a contribution to the City's Art in Public Places Program or a successor program.	N/A
Great Streets	Complies with City's Great Streets Program, or a successor program. Applicable only to commercial, retail, or mixed-use development that is not subject to the requirements of Chapter 25-2, Subchapter E (Design Standards and Mixed Use).	N/A

vays outside of the
mpliance with ADA
1.
ustin. Under most
by flowing down
eadow.
ently employed on
d the main house to
of 52,105 sf or 1.20
odplain.
ooupium.
I to be removed and
g implemented on
t improvements.
it improvements.
Property in the
ne Property in the
nd appliances,
to be determined.
n requirements.
ing rating. Energy
power, systems
, and geothermal
, and good official
ivic use will achieve

	Provides community or public amenities, which may include spaces for	Upon conversion of the Property to a civic use the Property will ho
Community Amenities	community meetings, community gardens or urban farms, day care facilities, non-profit organizations, or other uses that fulfill an identified community need.	art collection that will be accessible to the public.
	Provides publicly accessible multi-use trail and greenway along creek or waterway.	Upon conversion of the Property to a civic use the Property will inc of accessible trails, boardwalks, and walkways for the public to enj
Transp ortatio n	Provides bicycle facilities that connect to existing or planned bicycle routes or provides other multi-modal transportation features not required by code.	The applicant proposes to allow for the future use of the boat slips drop offs and pickups.
Buildin g Design	Exceeds the minimum points required by the Building Design Options of Section 3.3.2. of Chapter 25-2, Subchapter E (Design Standards and Mixed Use).	N/A
arkinç ructur ontag	In a commercial or mixed-use development, at least 75 percent of the building frontage of all parking structures is designed for pedestrian- oriented uses as defined in Section 25-2-691(C) (Waterfront Overlay District Uses) in ground floor spaces.	N/A
Affordable Housing	Provides for affordable housing or participation in programs to achieve affordable housing.	N/A
Histori c Preser vation	Preserves historic structures, landmarks, or other features to a degree exceeding applicable legal requirements.	N/A
Accessibility	Provides for accessibility for persons with disabilities to a degree exceeding applicable legal requirements.	N/A
Local Small Business	Provides space at affordable rates to <i>one</i> or more independent retail or restaurant small businesses whose principal place of business is within the Austin metropolitan statistical area.	N/A

ouse a world class
corporate a network njoy.
s exclusively for