### ORDINANCE NO. \_\_\_\_\_

AN ORDINANCE REZONING AND CHANGING THE ZONING MAP FOR A PORTION OF THE PROPERTY LOCATED AT 5800 BURNET ROAD, LOCATED AT 5806 BURNET ROAD, FROM GENERAL COMMERCIAL SERVICES-VERTICAL MIXED USE BUILDING (CS-V) COMBINING DISTRICT TO COMMERCIAL LIQUOR SALES-VERTICAL MIXED USE BUILDING-CONDITIONAL OVERLAY (CS-1-V-CO) COMBINING DISTRICT.

## **BE IT ORDAINED BY THE CITY COUNCIL OF THE CITY OF AUSTIN:**

**PART 1.** The zoning map established by Section 25-2-191 of the City Code is amended to change the base district from commercial services-vertical mixed use building (CS-V) district to commercial liquor sales-vertical mixed use building-conditional overlay (CS-1-V-CO) combining district on the property described in Zoning Case No. C14-2022-0050, on file at the Housing and Planning Department, as follows:

Being 0.200 acres of land (approximately 8,728 square feet), being a portion of the tract shown as Reserved "C" Commercial area, ALLANDALE SECTION TWO & RESUBDIVISION OF LOTS 1 TO 10 AND 38 TO 56 inclusive of ALLANDALE SECTION ONE, a subdivision in the City of Austin, Travis County, Texas, according to the map or plat thereof as recorded in Volume 5, Page 34, of the Plat Records of Travis County, Texas, said 0.200 acres of land being more particularly described by metes and bounds in **Exhibit "A"** incorporated into this ordinance (the "Property"),

locally known as 5806 Burnet Road in the City of Austin, Travis County, Texas, generally identified in the map attached as **Exhibit "B"**.

**PART 2.** The Property within the boundaries of the conditional overlay combining district established by this ordinance is subject to the following condition:

Cocktail lounge is a prohibited use on the Property.

**PART 3.** Except as specifically restricted under this ordinance, the Property may be developed and used in accordance with the regulations established for the commercial-liquor sales (CS-1) base district, and other applicable requirements of the City Code.

Draft 9/28/2022

	ordinance takes effect on		, 2022.
PASSED AND	APPROVED		
	, 2022	\$ \$ \$	Steve Adler Mayor
APPROVED: _	Anne L. Morgan City Attorney	_ATTEST:	Myrna Rios City Clerk

# **EXHIBIT A**

# EARLY LAND SURVEYING, LLC

P.O. Box 92588, Austin, TX 78709 512-202-8631 earlysurveying.com TBPELS Firm No. 10194487

#### 0.200 ACRES TRAVIS COUNTY, TEXAS

A DESCRIPTION OF 0.200 ACRES (APPROXIMATELY 8,728 SQ. FT.), BEING A PORTION OF THE TRACT SHOWN AS RESERVED "C" COMMERCIAL AREA, ALLANDALE SECTION TWO & RESUBDIVISION OF LOTS 1 TO 10 AND 38 TO 56 INCLUSIVE OF ALLANDALE SECTION ONE, A SUBDIVISION OF RECORD IN VOLUME 5, PAGE 34 OF THE PLAT RECORDS OF TRAVIS COUNTY, TEXAS AND CONVEYED TO ALLANDALE VILLAGE, LTD., IN A DEED EFFECTIVE JANUARY 1, 1995 RECORDED IN VOLUME 12408, PAGE 2479 OF THE REAL PROPERTY RECORDS OF TRAVIS COUNTY, TEXAS; SAID 0.200 ACRES BEING MORE PARTICULARLY DESCRIBED BY METES AND BOUNDS AS FOLLOWS:

**BEGINNING** at a building corner of an existing concrete and stucco building, from which 1/2" rebar found in the north right-of-way line of Northland Drive (right-of-way width varies), being the southwest corner of the said Reserved "C" Commercial Area tract, being also the southeast corner of Lot 82, Allandale Section One, a subdivision of record in Volume 4, Page 313 of the Plat Records of Travis County, Texas, bears South 43°40'25" West, a distance of 339.97 feet;

**THENCE** crossing the said Reserved "C" Commercial Area tract and with the west and south face of the said building, the following three (3) courses and distances:

- 1. North 10°30'21" East, a distance of 19.96 feet to a calculated point;
- 2. North 79°29'03" West, a distance of 16.71 feet to a calculated point;
- 3. North 10°34'10" East, a distance of 40.50 feet to a calculated point;

**THENCE** South 79°34'40" East crossing the said Reserved "C" Commercial Area tract and with the center of an interior party wall, a distance of 150.23 feet to a calculated point on the east face of the said building;

**THENCE** South 10°27'00" West crossing the said Reserved "C" Commercial Area tract and with the east face of the said building, a distance of 60.26 feet to a calculated point, from which an "X" in concrete found at the intersection of the west right-of-way line of Burnet Road (right-of-way width varies) and the north right-of-way line of Northland Page 2

Drive, being the southeast corner of the said Reserved "C" Commercial Area tract, bears South 31°19'23" East, a distance of 407.86 feet;

**THENCE** crossing the said Reserved "C" Commercial Area tract and with the center of an interior party wall, the following two (2) courses and distances:

- 1. North 79°32'38" West, a distance of 113.65 feet to a calculated point;
- 2. South 10°32'11" West, a distance of 0.40 feet to a building corner of the said building;

**THENCE** North 79°17'16" West crossing the said Reserved "C" Commercial Area tract and with a south face of the said building, a distance of 19.97 feet to the **POINT OF BEGINNING**, containing 0.200 acres of land, more or less.

Surveyed on the ground on February 14, 2022

Bearing Basis: The Texas Coordinate System of 1983 (NAD83), Central Zone, utilizing the SmartNet North America Network.

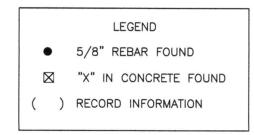
Attachments: Survey Drawing No. 1001-031-BASE

22


Joe Ben Early, Jr. Date Registered Professional Land Surveyor State of Texas No. 6016



SKETCH TO ACCOMPANY A DESCRIPTION OF 0.200 ACRES (APPROXIMATELY 8,728 SQ. FT.), BEING A PORTION OF THE TRACT SHOWN AS RESERVED "C" COMMERCIAL AREA, ALLANDALE SECTION TWO & RESUBDIVISION OF LOTS 1 TO 10 AND 38 TO 56 INCLUSIVE OF ALLANDALE SECTION ONE, A SUBDIVISION OF RECORD IN VOLUME 5, PAGE 34 OF THE PLAT RECORDS OF TRAVIS COUNTY, TEXAS AND CONVEYED TO ALLANDALE VILLAGE, LTD., IN A DEED EFFECTIVE JANUARY 1, 1995 RECORDED IN VOLUME 12408, PAGE 2479 OF THE REAL PROPERTY RECORDS OF TRAVIS COUNTY, TEXAS.



LINE TABLE				
LINE	BEARING	DISTANCE		
L1	N10°30'21"E	19.96'		
L2	N79°29'03"W	16.71'		
L3	N10°34'10"E	40.50'		
L4	S79°34'40"E	150.23'		
L5	S10°27'00"W	60.26'		
L6	N79'32'38"W	113.65'		
L7	S10°32'11"W	0.40'		
L8	N79°17'16"W	19.97'		
L9	S76•12'48"W	23.39'		
L10	N76*46'12"W	440.97'		
L11	N76°09'12"W	130.05'		

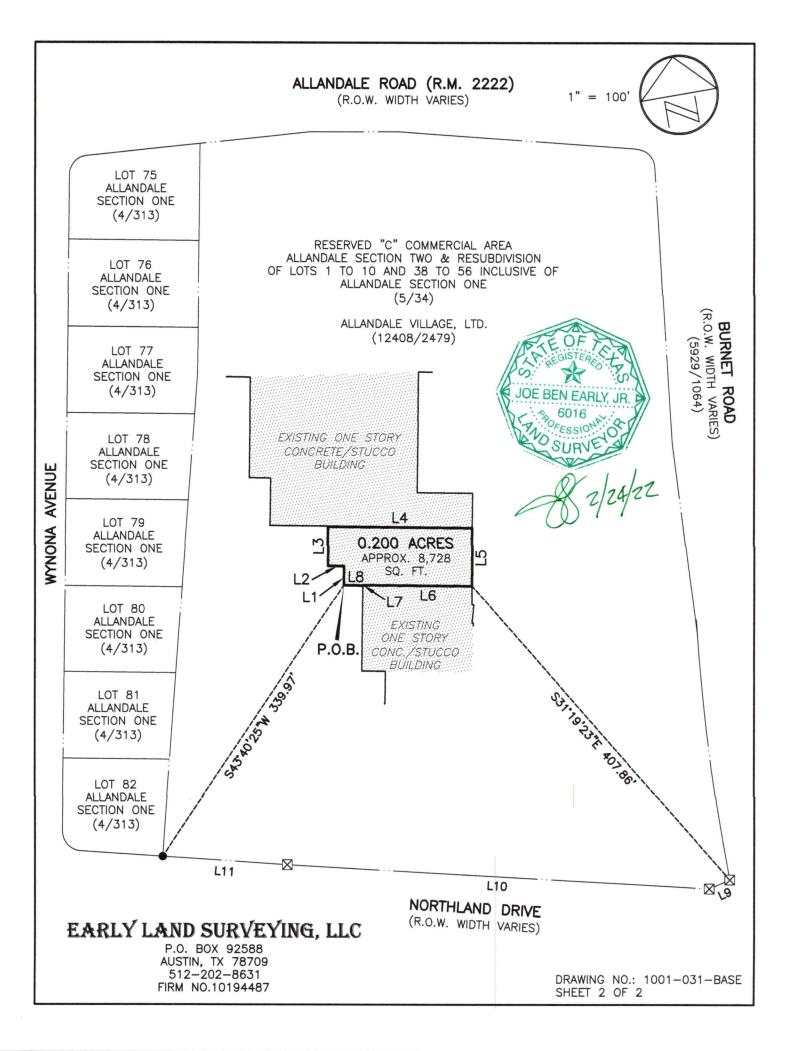


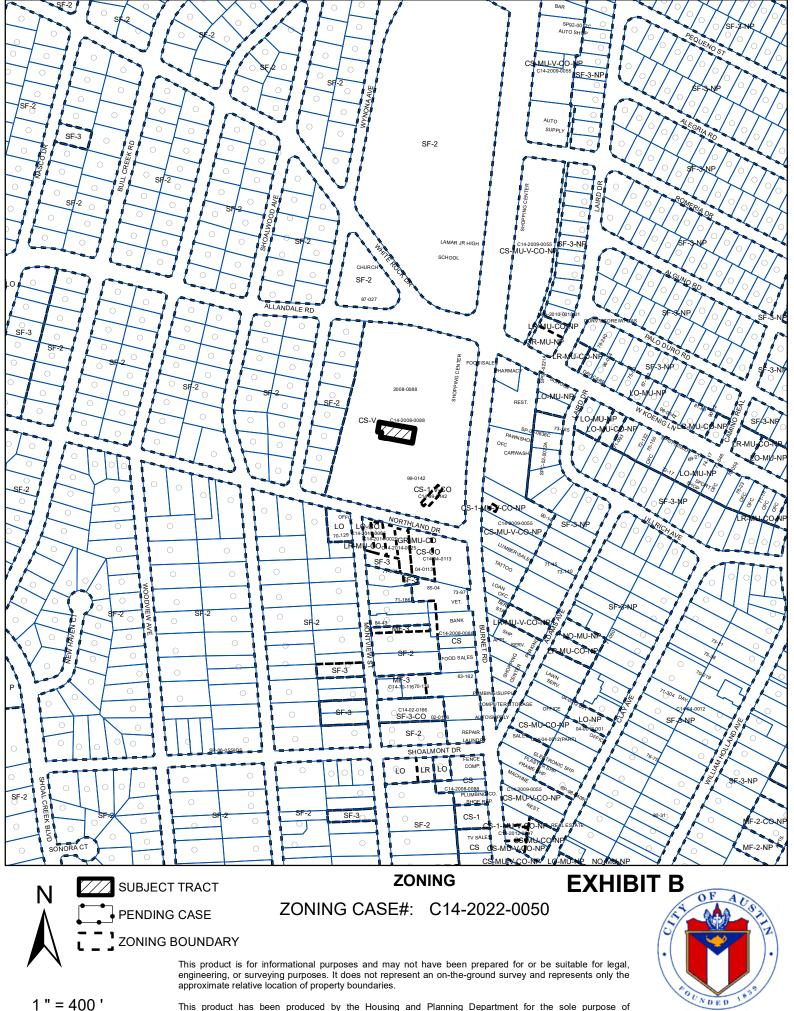
DATE OF SURVEY: 2/14/22 PLOT DATE: 2/24/20 DRAWING NO .: 1001-031-BASE DRAWN BY: MAW & JBE SHEET 1 OF 2

EARLY LAND SURVEYING. LLC P.O. BOX 92588

AUSTIN, TX 78709 512-202-8631 FIRM NO.10194487 BEARING BASIS: THE TEXAS COORDINATE SYSTEM OF 1983 (NAD83), CENTRAL ZONE, UTILIZING THE SMARTNET NORTH AMERICA NETWORK.

ATTACHMENTS: METES AND BOUNDS DESCRIPTION 1001-031-BASE





This product has been produced by the Housing and Planning Department for the sole purpose of geographic reference. No warranty is made by the City of Austin regarding specific accuracy or

Created: 4/11/2022