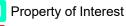
Proposed Right of Way Acquisition Located At 5200 E. William Cannon Dr.

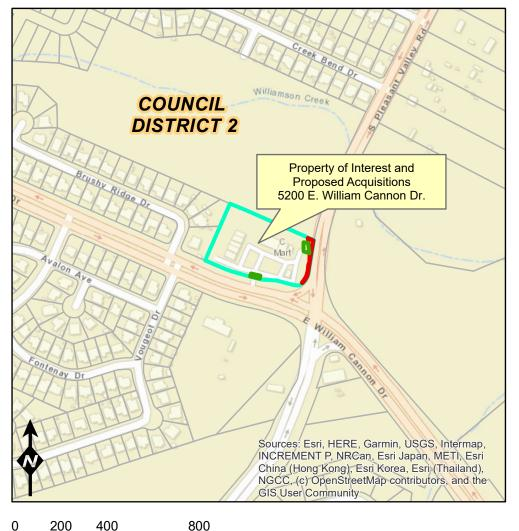




Proposed Right of Way Acquisition (ROW)

Proposed Temporary Construction Easement (TCE)

- City Council Districts
- **TCAD** Parcels



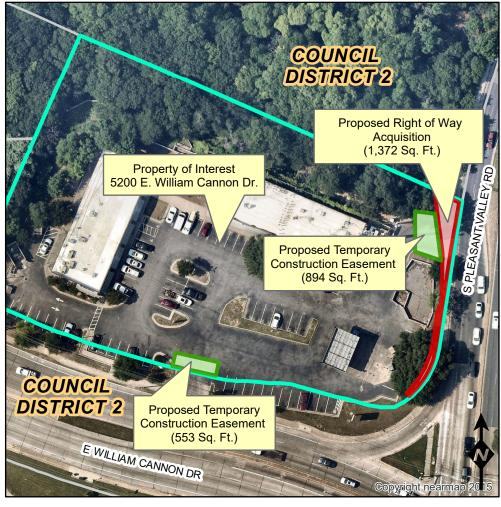
Feet

This product is for informational purposes and has not been prepared for or considered to be suitable for legal, engineering, or surveying purposes. It does not represent an on-the-ground survey and represents only the approximate relative location of property boundaries.

This product has been produced by the Corridor Mobility Program for the sole purpose of geographic reference.

No warranty is made by the City of Austin regarding specific accuracy or completeness.

Produced by H. W. Lindsley, 1/10/2023



50 100

200 Feet