ZONING CHANGE REVIEW SHEET

CASE: C14-2022-0173 (Stillhouse II Building 4) DISTRICT: 10

ADDRESS: 4601 Spicewood Spring Road, Building #4

ZONING FROM: GO-CO

<u>TO</u>: GO-CO*

*The applicant is requesting a rezoning from GO-CO to GO-CO to remove Guidance Services as a prohibited use in Ordinance No. 040422-45.

SITE AREA: 7,400 sq. ft.

PROPERTY OWNER: The Muskin Company (Alan and Ellen Muskin)

AGENT: Hector Avila

CASE MANAGER: Sherri Sirwaitis (512-974-3057, sherri.sirwaitis@austintexas.gov)

STAFF RECOMMEDATION:

Staff recommends GO-CO, General Office-Conditional Overlay Combining District, zoning. The conditional overlay will maintain the following uses from the current ordinance: Art workshop, Business or trade school, Business support services, Club or lodge, College or university facilities, Communications services, Community recreation (private), Community recreation (public), Convalescent services, Cultural services, Hospital services (general), Hospital services (limited), Medical offices (exceeding 5000 sq. ft.), Off-site accessory parking, Personal services, Private secondary educational facilities, Residential treatment and Restaurant (limited).

ZONING AND PLATTING COMMISSION ACTION / RECOMMENDATION: February 21, 2023: Approved staff's recommendation of GO-CO zoning, to change a condition of zoning, by consent (10-0, C. Thompson-off the dais); H. Smith-1st, A. Denkler-2nd.

CITY COUNCIL ACTION: March 23, 2023

ORDINANCE NUMBER:

ISSUES: N/A

CASE MANAGER COMMENTS:

The property in question is a 7,400 sq. ft. building within an existing office complex. To the north across Spicewood Springs Road, there is a Pet Services use (Spicewood Springs Animal Hospital) zoned GO and office buildings zoned LO and NO. The tract of land to the south is zoned PUD and is developed with residential condominiums. To the east and west there are office uses that are zoned GO-CO, LO and LO-CO. The applicant is requesting a rezoning from GO-CO to GO-CO to change the current conditional overlay to remove Guidance Services as a prohibited use in Ordinance No. 040422-45. The agent stated that the guidance services use will be provided by Arbor Behavioral Healthcare and they will only occupy the second floor of the Alan Muskin offices. The services will be by appointments only and will not involve overnight/sleepovers.

The staff recommends the applicant's request to change the zoning ordinance for this property to remove Guidance Services as a prohibited use. The property still meets the intent of the General Office District as provides for office, civic and select commercial uses that predominately serve community and city-wide needs. The applicant's request is consistent with current city policy regarding the prohibition of the Guidance Services use. The Law Department has informed the staff that we can no longer prohibit the following uses based on city ordinance or state and federal statues: Congregate Living, Family Home, Group Home (of all types), Guidance Services, Local Utility Services, Religious Assembly, Residential Treatment, Telecommunication Towers and Transitional Housing.

The applicant agrees with the staff's recommendation.

BASIS OF RECOMMENDATION:

1. The proposed zoning should be consistent with the purpose statement of the district sought.

General Office district is intended for offices and selected commercial uses predominately serving community and city-wide needs.

Conditional Overlay combining district may be applied in combination with any base district. The district is intended to provide flexible and adaptable use or site development regulations by requiring standards tailored to individual properties.

2. The proposed zoning should promote consistency and orderly planning.

The proposed GO-CO zoning is consistent with the surrounding land use patterns as there are office uses and zoning to the north, east and west under the site under consideration.

3. Zoning should allow for reasonable use of the property.

This request to rezone this property from GO-CO zoning to GO-CO zoning to change the existing conditional overlay will permit the Guidance Services use on the property. This recommendation is consistent with the City of Austin Law Department's determination that the city can no longer prohibit this use based on state and federal statutes or legal determinations.

EXISTING ZONING AND LAND USES:

	ZONING	LAND USES		
Site	GO-CO	Office (Stillhouse II)		
North	GO, LO, NO	Pet Services (Spicewood Springs Animal Hospital),		
		Office Buildings		
South	PUD	Residential Condominiums		
East	GO-CO, LO	Office Building, Office (4501 Spicewood Plaza)		
West	GO-CO, LO-CO, PUD	Office (Parking, Detention Pond), Vacant Structure,		
		Undeveloped Area		

NEIGHBORHOOD PLANNING AREA: N/A

TIA: Not Required

WATERSHED: Bull Creek

SCHOOLS: Austin I.S.D.

NEIGHBORHOOD ORGANIZATIONS:

Austin Independent School District Austin Lost and Found Pets Austin Neighborhoods Council Bull Creek Foundation Friends of Austin Neighborhoods Long Canyon Phase II & LLL Homeowners Association, Inc. Neighborhood Empowerment Foundation Northwest Austin Civic Association NW Austin Neighbors SELTEXAS Sierra Club, Austin Regional Group TNR BCP- Travis County Natural Resources 2222 Coalition of Neighborhood Associations, Inc.

AREA CASE HISTORIES:

NUMBER	REQUEST	COMMISSION	CITY COUNCIL		
C14-2014-0178	SF-2 to LO	12/16/14: Approved staff's	2/12/15: Approved LO-CO zoning		
(Overlook at Spicewood		recommendation of LO-CO	on 1 st reading with the following		
Springs: 4920		zoning, with the following added	conditions: 1) Make		
Spicewood Springs		conditions: 1) Make	Administrative and Business		
Road)		Administrative and Business	Offices and Professional Office		
		Offices, Medical Offices-	conditional uses on the site., 2)		
		exceeding 5000 sq. ft.	Limit the development intensity to		
		gross floor area, Medical Offices-	less than 500 vehicle trips per day,		
		not exceeding 5000 sq. ft. of	3) The front façade of a building or		
		gross floor area and Professional	structure on the property facing		
		Office conditional uses on the	Spicewood Springs Road shall be		
		site, 2) limit the height to 35 feet	limited to 28.5 feet above natural		
		or 2 stories and 3) and limit the	grade. The rear façade of a		
		development intensity to less than	building or structure on the		
		500 vehicle trips per day (6-0, R.	property shall be limited to 38.5		
		McDaniel-absent); G. Rojas-1 st ,	feet above natural grade. Not		
		P. Seeger-2 nd .	withstanding, the above height		
			limitation, the height, as defined		
			by City Code, of a building or		
			structure on the property is limited		
			to 35 feet in height., 4) Total gross		
			square footage of all buildings or		
			structures, not including a		
			vehicular parking facility, on the		
			property is limited to 12,000		
			square feet.,		
			5) Development on the property		
			shall not exceed 32% impervious		
			cover, and 6) Communications		
			Services, Club or Lodge, College		
			or University Facilities,		
			Community Events, Congregate		
			Living, Convalescent Services,		
			Medical Offices-exceeding 5000		
			sq. ft. of gross floor area, Medical		
			Offices-not exceeding 5000 sq. ft.		
			of gross floor area, Off-site		
			Accessory Parking, Day Care		
			Services (Limited), Day Care		
			Services (General), Day Care		
			Services (Commercial), Hospital		
			Services (Limited), Private		
			Primary Educational Facilities,		
			Private Secondary Educational		
			Facilities, Public Primary		
			Educational Facilities, Public		
			Secondary Educational Facilities,		

			Residential Treatment, Telecommunications Tower and Urban Farm are prohibited uses on the site (Vote: 11-0). 4/02/15: Approved LO-CO zoning on 2 nd /3 rd readings (7-2, A. Kitchen, L. Pool-No, S. Adler- reused himself); S. Gallo-1 st , D. Zimmerman-2 nd .
C14-2014-0047 (Overlook at Spicewood Springs: 4920 Spicewood Springs Road)	SF-2 to GO	5/20/14: Approved the staff's recommendation for GO-CO zoning, with the condition that other than the 15-foot front yard setback, the site shall be limited to all other LO district site development standards, and include ROW dedication requirement (5-1, J. Meeker-No, R. McDaniel-absent); G. Rojas- 1 st , C. Banks-2 nd .	 8/28/14: Motion to keep the public hearing open and to adopt GO-CO zoning, with conditions and the exclusion of the 15 foot front yard setback, on first reading only failed (2-4, S. Cole, M. Martinez, L. Morrison and C. Riley-No); B. Spelman-1st, L. Leffingwell-2nd. Council Member K. Tovo was off the dais.
C14-2013-0103 (4845 Spicewood Springs Rezone: 4845 Spicewood Springs Rd)	I-SF-3, LO to LO	10/01/13: Approved staff's recommendation of LO zoning on consent (7-0); P. Seeger-1 st , S. Compton-2 nd .	10/24/13: Approved LO zoning on consent on all 3 readings (7-0); M. Morrison-1 st , B. Spelman-2 nd .
C14-2012-0153 (Spicewood Springs Office Rezoning: 4714 Spicewood Springs Road)	SF-3 to GO	 1/15/13: Approved staff's recommendation of GO-CO zoning, with additional conditions to limit impervious cover on the site to a maximum of 70% and to limit building coverage on the site to a maximum of 50% (5-1, B. Baker-No, P. Seeger-absent); G. Rojas-1st, C. Banks-2nd. 	2/14/13: Approved GO-CO zoning on consent on all 3 readings (7-0); S. Cole-1 st , B. Spelman-2 nd .
C14-2008-0128 (5005 Spicewood Springs Road)	SF-2 to LO- MU	9/16/08: Denied staff rec. of LO-MU (7-0)	 9/25/08: Approved SF-6 zoning (7-0); 1st reading only 10/16/08: Approved SF-6 zoning (7-0); 2nd reading 2/12/09: Approved SF-6-CO zoning (6-0); 3rd reading
C14-05-0202 (Crown Castle Spicewood Springs: 4919 Block of Spicewood Springs)	I-SF-3 to SF-6-CO	1/17/06: Approved SF-6-CO, with only permitted non- residential uses a telecommunication tower and permitted SF uses (7-0)	3/23/06: Approved SF-6-CO (7-0); all 3 readings

C14-05-0078 (Shelton Medical Office: 4615 Spicewood Springs Road)	SF-3 to LO	8/02/05: Approved LO-CO, with 50 vtpd limit (8-0)	9/01/05: Approved LO-CO zoning (7-0); all 3 readings
C14-04-0014 (Peppard: 4601 Spicewood Springs Road)	GO-CO to GO	3/02/04: Approved staff rec. of GO-CO, limiting medical office to 3,485 sq. ft., by consent (8-0)	4/01/04: Approved GO-CO on approximately 4,000 sq. ft. (7-0); 1 st reading only 4/22/04: Approved GO-CO zoning (6-0); 2 nd /3 rd readings
C14-03-0164 (4810 Spicewood B: 4810 Spicewood Springs Road)	SF-3 to LO	1/06/04: Approved staff rec. of LO by consent (9-0)	1/29/04: Approved LO (5-0); all 3 readings
C14-00-2049 (Spicewood Office: Spicewood Springs Road)	SF-3 to LO	4/18/00: Approved staff rec. of LO-CO w/conditions to include list of neighborhood prohibited uses except for Family Home, Group Home and Counseling Services (8-0)	 5/18/00: Approved PC rec. of LO-CO zoning on 1st reading (6-0, Lewis-absent) 6/22/00: Approved LO-CO zoning on 2nd/3rd readings (7-0)

RELATED CASES:

SP-00-2554C – Site Plan Case

OTHER STAFF COMMENTS:

Comprehensive Planning

Project Name and Proposed Use: 4601 SPICEWOOD SPRINGS RD. C14-2022-0173.

Project: Stillhouse II Building 4. 0.092 acres from / to GO-CO, to remove guidance services from the list of prohibited uses. Existing Use – four office buildings.

Yes	Imagine Austin Decision Guidelines					
	Complete Community Measures					
	Imagine Austin Growth Concept Map: Located within or adjacent to an Imagine Austin Activity					
	Center, Imagine Austin Activity Corridor, or Imagine Austin Job Center as identified the Growth					
	Concept Map. Name(s) of Activity Center/Activity Corridor/Job Center:					
	Mobility and Public Transit: Located within 0.25 miles of public transit stop and/or light rail					
	station.					
	Mobility and Bike/Ped Access: Adjoins a public sidewalk, shared path, and/or bike lane.					
Y	Connectivity, Good and Services, Employment: Provides or is located within 0.50 miles to goods					
	and services, and/or employment center.					
Y	Connectivity and Food Access: Provides or is located within 0.50 miles of a grocery store/farmers					
	market.					
	Connectivity and Education: Located within 0.50 miles from a public school or university.					
	Connectivity and Healthy Living : Provides or is located within 0.50 miles from a recreation area,					
	park or walking trail.					
Y	Connectivity and Health: Provides or is located within 0.50 miles of health facility (ex: hospital,					
	urgent care, doctor's office, drugstore clinic, and/or specialized outpatient care.)					
	Housing Affordability: Provides a minimum of 10% of units for workforce housing (80% MFI or					
	less) and/or fee in lieu for affordable housing.					
	Housing Choice: Expands the number of units and housing choice that suits a variety of household					
	sizes, incomes, and lifestyle needs of a diverse population (ex: apartments, triplex, granny flat,					
	live/work units, cottage homes, and townhomes) in support of Imagine Austin and the Strategic					
	Housing Blueprint.					
	Mixed use: Provides a mix of residential and non-industrial uses.					
	Culture and Creative Economy: Provides or is located within 0.50 miles of a cultural resource (ex:					
	library, theater, museum, cultural center).					
	Culture and Historic Preservation: Preserves or enhances a historically and/or culturally					
	significant site.					
	Creative Economy: Expands Austin's creative economy (ex: live music venue, art studio, film,					
	digital, theater.)					
Y	Workforce Development, the Economy and Education: Expands the economic base by creating					
	permanent jobs, especially in industries that are currently not represented in particular area or that					
	promotes a new technology, and/or promotes educational opportunities and workforce development					
	training.					
	Industrial Land: Preserves or enhances industrial land.					
4	Total Number of "Yes's"					

Environmental

The site is located over the Edwards Aquifer Recharge Zone. The site is in the Bull Creek Watershed of the Colorado River Basin, which is classified as a Water Supply Suburban Watershed by Chapter 25-8 of the City's Land Development Code. It is in the Drinking Water Protection Zone.

Under the current watershed regulations, development or redevelopment on this site will be subject to the following impervious cover limits:

Development Classification	% of Net Site Area	% NSA with Transfers
One or Two Family Residential	30%	40%
Multifamily Residential	40%	55%
Commercial	40%	55%

Development within a Water Quality Transition Zone is limited to 18%.

Standard landscaping and tree protection will be required in accordance with LDC 25-2 and 25-8 for all development and/or redevelopment.

At this time, site specific information is unavailable regarding vegetation, areas of steep slope, or other environmental features such as bluffs, springs, canyon rimrock, caves, sinkholes, and wetlands.

Under current watershed regulations, development or redevelopment requires water quality control with increased capture volume and control of the 2 year storm on site.

At this time, no information has been provided as to whether this property has any preexisting approvals that preempt current water quality or Code requirements.

Fire

No comments.

Parks and Recreation

Parkland dedication fees may apply to any future site or subdivision applications resulting from this rezoning, GO-CO with a proposed use of guidance services. As of January 1, 2023, new commercial uses are subject to parkland dedication requirements at the time of site plan and subdivision.

Site Plan

No comments.

Transportation

The adjacent street characteristics table is provided below:

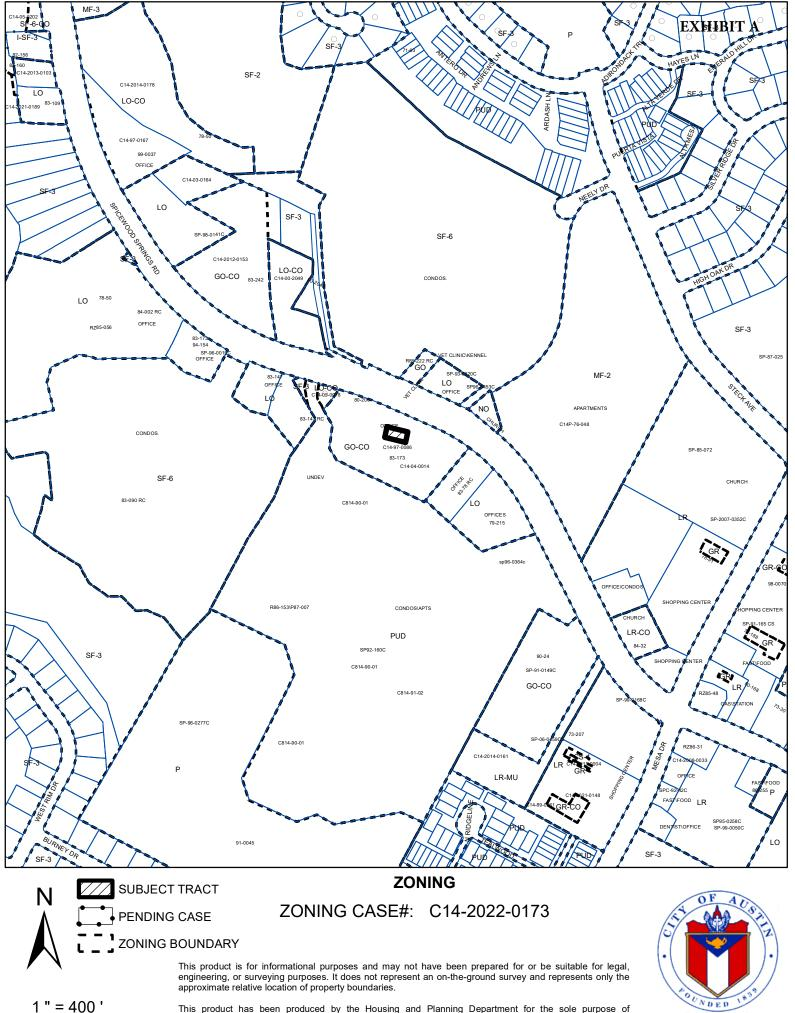
Name	ASMP	ASMP	Existing	Existing	Sidewalks	Bicycle	Cap
	Classification	Required	ROW	Pavement		Routes	Metro
		ROW					(1/4
							mile)
Spicewood	Level 3	120 feet	130 feet	54 feet	None	Yes,	No
Springs Road						along	
						project	
						frontage	

Water Utility

No comments.

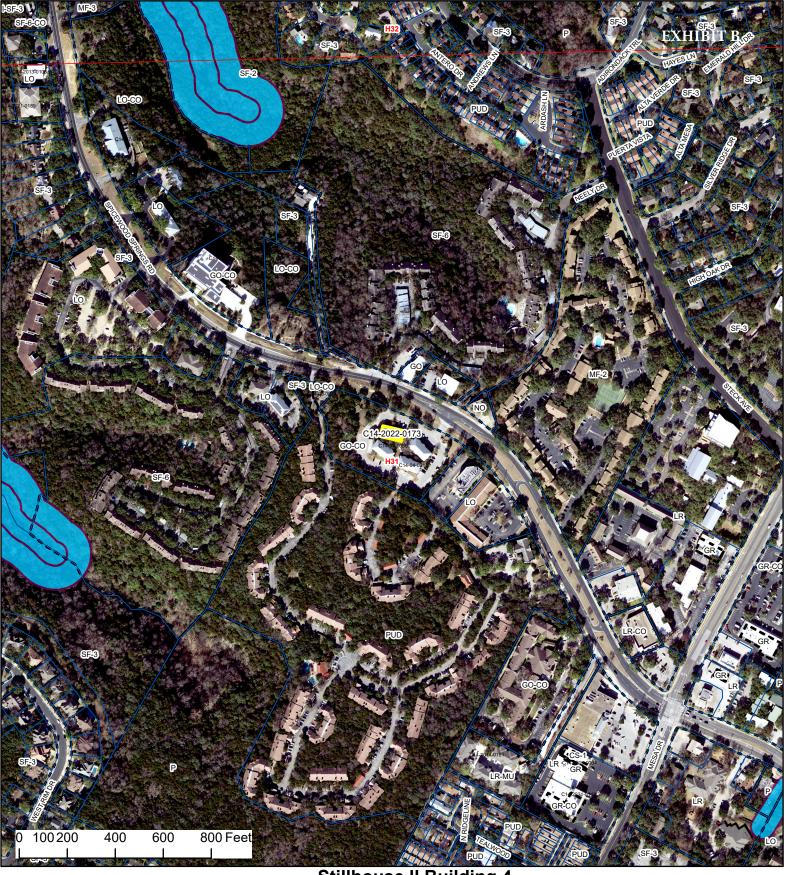
INDEX OF EXHIBITS TO FOLLOW

- A: Zoning Map
- B. Aerial Map
- C. Applicant's Request Letter

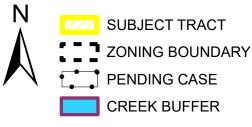


This product has been produced by the Housing and Planning Department for the sole purpose of geographic reference. No warranty is made by the City of Austin regarding specific accuracy or

Created: 12/12/2022



Stillhouse II Building 4



ZONING CASE#: C14-2022-0173 LOCATION: 4601 Spicewood Springs Rd, Bldg 4 SUBJECT AREA: 0.092 Acres GRID: H31 MANAGER: Sherri Sirwaitis



This product has been produced by the Housing and Planning Department for the sole purpose of geographic reference. No warranty is made by the City of Austin regarding specific accuracy or completeness.

Created: 1/20/2023

Summary

\$

4601 Spicewood Springs Rd Unit 4

To: City of Austin Zoning Planner

We hereby submitting this zoning change application from GO-CO to GO-CO to amended the conditional overlay restrictions that prohibited guidance services by removing that restriction in oder to provide guidance services in part of unit 4 building

Thank you Hector Avila