

Doucetengineers.com

Exhibit "_A_" D&A Job No. 1570-038-02 August 16, 2022 Temple Center Square LTD. To City of Austin (For Sidewalk, Trail and Recreational Easements)

PARCEL 5263.03 FIELD NOTES FOR 0.2218 ACRE STARE

BEING A 0.2218 ACRE EASEMENT OUT OF LOT 5, OF THE MAUFRAIS SUBDIVISION, A SUBDIVISION OF RECORD, RECORDED IN VOLUIME 90, PAGE 90, PLAT RECORDS OF TRAVIS COUNTY, TEXAS [P.R.T.C.T.], DESCRIBED IN A DEED TO TEMPLE CENTER SQUARE LTD., RECORDED IN DOCUMENT NUMBER 2001096152, OFFICIAL PUBLIC RECORDS OF TRAVIS COUNTY, TEXAS. [O.P.R.T.C.T.], SAID 0.2218 ACRE EASEMENT BEING MORE PARTICULARLY DESCRIBED BY METES AND BOUNDS AS FOLLOWS:

BEGINNING at a 1/2-inch iron rod with cap stamped "Chaparral" found under a rock on the existing west Rightof-Way line of the International & Great Northern Railroad (a 100-foot Right-of-Way)(Per Plat), at the southeast corner of Lot 4 of the said Maufrais Subdivision, described in a deed to 7-Eleven Inc., recorded in Document Number 2014043470 [O.P.R.T.C.T.], same being the northeast corner of the said Lot 5, same being the **POINT OF BEGINNING** and the northeast corner of the easement described herein;

THENCE S35°44'14"W, with the existing west Right-of-Way line of the said International & Great Northern Railroad, a distance of 207.96 feet to a 1/2-inch iron rod found for the southeast corner of the said Lot 5, same being the northeast corner of Lot 1, Block A of the Shepherd Addition, a subdivision of record, recorded in Volume 96, Page 112 (P.R.T.C.T.), and for the southeast corner of the easement described herein, from which a 3/8-inch iron rod found bears N85°38'53"E, a distance of 19.11 feet;

THENCE N48°43'02"W, with the south line of the said Lot 5 and the north line of the said Lot 1, at a distance of 22.05 feet passing a 80d nail found, and continuing a total distance of 48.02 feet to an angle point for the southwest corner of the easement described herein, from which a 5/8-inch iron rod found bears N22°17'14"E, a distance of 11.36 feet;

THENCE departing the line common to said Lot 5 and said Lot 1, over and across the said Lot 5, the following four (4) courses and distances:

- 1) N61°32'00"E, a distance of 27.35 feet to an angle point,
- 2) N34°39'26"E, a distance of 41.48 feet to an angle point,
- 3) N25°03'40"E, a distance of 41.32 feet to an angle point, and
- 4) N21°16'16"E, a distance of 96.38 feet to a point on the line common to said Lot 5 and said Lot 4 of the Maufrais Subdivision, and for the northwest corner of the easement described herein;

CONTINUED ON NEXT PAGE



THENCE S57°00'46"E, with the line common to the said Lot 4 and Lot 5 of the Maufrais Subdivision, a distance of 68.48 feet to the **POINT OF BEGINNING** and containing 0.2218 acres, more or less.

Basis of bearings is the Texas Coordinate System, Central Zone [4203], NAD83 (2011), Epoch 2010. All distances are grid values and may be converted to surface by using the surface adjustment factor of 1.00005. Units: U.S. Survey Feet.

I, John Barnard, Registered Professional Land Surveyor, hereby certify that this property description and accompanying plat of even date represent an actual survey performed on the ground.

ST 08/18/2022

Date

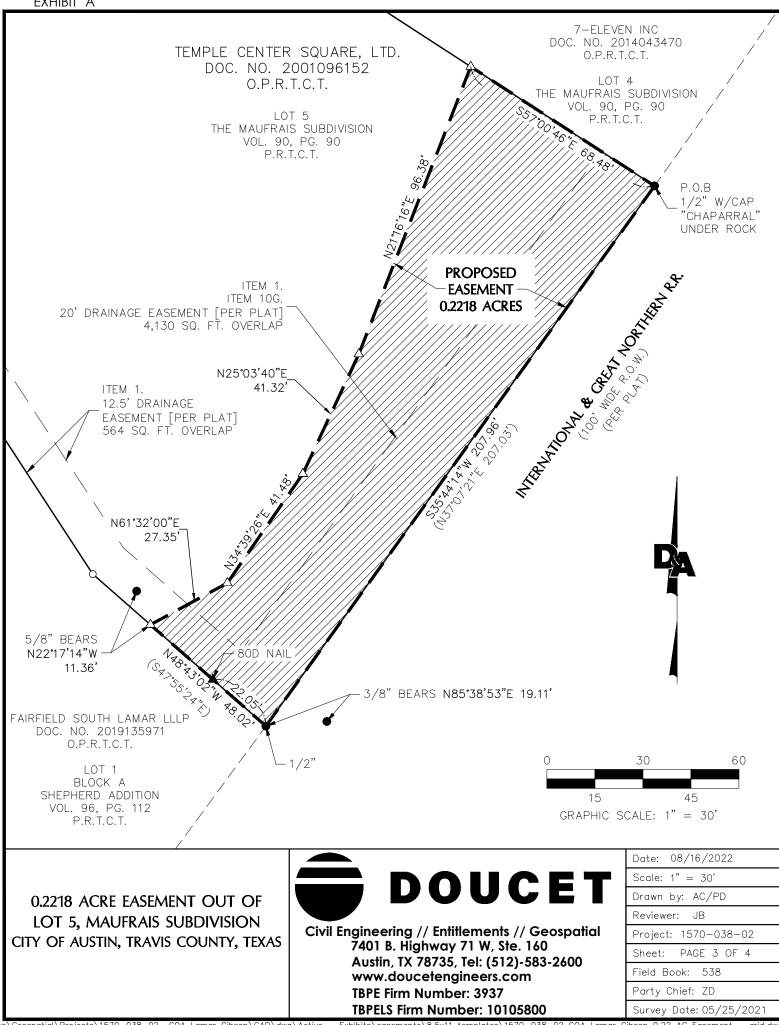
John Barnard Registered Professional Land Surveyor Texas Registration No. 5749 Doucet & Associates JBarnard@DoucetEngineers.com TBPELS Firm Registration No. 10105800

FIELD NOTES REVIEWED

CITY OF AUSTIN PUBLIC WORKS DEPARTMENT



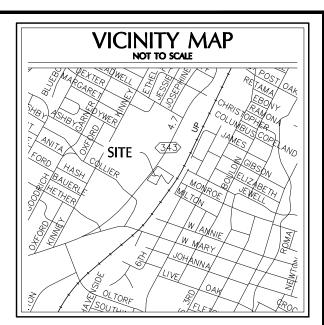




its/Geospatial/Projects/1570-038-02 COA Lamar Gibson/CAD/dwg/Active - Exhibits/easements/8.5x11 templates/1570-038-02 COA Lamar Gibson 0.22 AC Easement - grid.dwg

EXHIBIT "A"

L	EGEND
	PROPERTY LINE EXISTING PROPERTY LINE EXISTING EASEMENT ADJOINER PROPERTY LINE IRON ROD FOUND
	[UNLESS NOTED] NAIL FOUND 1/2" IRON ROD WITH "DOUCET" CAP SET
♥※	CHISELED "+" FOUND COTTON SPINDLE FOUND
DOC. NO. VOL. PG. R.O.W.	DOCUMENT NUMBER VOLUME PAGE RIGHT-OF-WAY
P.R.T.C.T. 0.P.R.T.C.T.	PLAT RECORDS, TRAVIS COUNTY, TEXAS OFFICIAL PUBLIC RECORDS, TRAVIS COUNTY, TEXAS
()	RECORD INFORMATION



FLOODPLAIN NOTE:

THIS PROPERTY (AS SHOWN HEREON) IS LOCATED WITHIN UNSHADED ZONE "X" (AREA OF MINIMAL FLOOD HAZARD), AS SHOWN ON F.I.R.M. PANEL NO. 48453C0445K, TRAVIS COUNTY, TEXAS DATED JANUARY 22, 2020.

THIS FLOOD STATEMENT DOES NOT IMPLY THAT THE PROPERTY AND/OR THE STRUCTURES THEREON WILL BE FREE FROM FLOODING OR FLOOD DAMAGE. THIS FLOOD STATEMENT SHALL NOT CREATE LIABILITY ON THE PART OF THE SURVEYOR.

CONTROL NOTE:

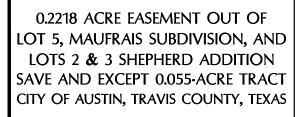
BASIS OF BEARING IS THE TEXAS COORDINATE SYSTEM, CENTRAL ZONE (4203), NORTH AMERICAN DATUM 1983 (NAD83), 2011 ADJUSTMENT (EPOCH 2010). ALL COORDINATE VALUES AND DISTANCES SHOWN ARE GRID VALUES AND MAY BE CONVERTED TO SURFACE BY USING THE SURFACE ADJUSTMENT FACTOR OF 1.00005. UNITS: US SURVEY FEET.

I, JOHN BARNARD, REGISTERED PROFESSIONAL LAND SURVEYOR, HEREBY CERTIFY THAT THIS PLAT AND ACCOMPANYING LEGAL DESCRIPTION OF EVEN DATE REPRESENT AN ACTUAL SURVEY PERFORMED ON THE GROUND UNDER MY SUPERVISION.



08/18/2022







JOHN D. BARNARD

Date: 08/16/2022
Scale: 1" = 30'
Drawn by: AC/PD
Reviewer: JB
Project: 1570-038-02
Sheet: PAGE 4 of 4
Field Book: 538
Party Chief: ZD
Survey Date: 05/25/2021

its\Geospatial\Projects\1570-038-02 COA Lamar Gibson\CAD\dwg\Active - Exhibits\easements\8.5x11 templates\1570-038-02 COA Lamar Gibson 0.22 AC Easement - grid.dwg