ALICE GLASCO CONSULTING

May 16, 2023

Joi Harden, Interim Zoning Officer Planning Department 1000 E 11th Steet, Suite 200 Austin, Texas 78702

RE: C14-2022-0093 – 607, 611 & 615 W. MLK Jr. Blvd. & 1809 Rio Grande Street

Dear Ms. Harden:

On behalf of the property owner, I would like to request an indefinite postponement of the referenced zoning case that is on the May 23rd Planning Commission agenda. The purpose of the indefinite postponement is to give the property owner additional time to explore other development options.

Sincerely,

Alíce Glasco

Alice Glasco, President

Cc: Sherri Sirwaitis, Zoning Planner

ZONING CHANGE REVIEW SHEET

CASE: C14-2022-0093 (SDC-MLK)

DISTRICT: 9

ADDRESS: 607, 611, 615 W. Martin Luther King Jr. Boulevard & 1809 Rio Grande Street

ZONING FROM: CS

TO: LI-PDA DMU-V*

*On November 22, 2022, the applicant amended their rezoning request to DMU-V zoning (please see Applicant's Amendment Request Letter – Exhibit C).

SITE AREA: 0.6784 acres (29,551 sq. ft.)

PROPERTY OWNER: Jack Brown Family II Limited Partnership (Paul Brown)

AGENT: Alice Glasco Consulting (Alice Glasco)

CASE MANAGER: Sherri Sirwaitis (512-974-3057, sherri.sirwaitis@austintexas.gov)

STAFF RECOMMEDATION:

Staff recommends DMU-V, Downtown Mixed Use-Vertical Mixed Use Building Combining District, zoning.

PLANNING COMMISSION ACTION / RECOMMENDATION:

December 20, 2022: Postponed to January 10, 2023 by the Planning Commission by consent (9-0); A. Azhar-1st, P. Howard-2nd.

January 10, 2023: Approved the applicant's request for a postponement to February 14, 2023 by consent (11-0, P. Howard-absent); A. Azhar-1st, J. Thompson-2nd.

February 14, 2023: Postponed to April 11, 2023 at the applicant's request by consent (12-0); C. Hempel-1st, J. Thompson.

April 11, 2023: Postponed to May 23, 2023 at the applicant's request by consent (11-0, Y. Flores, A. Haynes-absent); A. Azhar-1st, A. Woods-2nd.

May 23, 2023

CITY COUNCIL ACTION:

ORDINANCE NUMBER:

ISSUES: N/A

CASE MANAGER COMMENTS:

The property in question is currently zoned CS and is developed with a laundry services use (Jack Brown Cleaners). The lots to the north, across W. Martin Luther King Boulevard, are zoned CS-1-NP and CS-NP and contain restaurant (Kesos Tacos) and retail (The UPS Store) uses. To the south, there is a multifamily use (Penthouse Apartments) zoned GO. The lot to the east is zoned CS-MU and is developed with a restaurant use (Jimmy John's). To the west, across Rio Grande Street, there is a multifamily complex zoned GO, and an office use (Austin Symphony Orchestra) that is zoned DMU-H. The applicant is requesting DMU-V zoning to redevelop this site with a multifamily housing use (*please see Applicant's Amendment Request Letter – Exhibit C*).

The staff recommends DMU-V, Downtown Mixed Use-Vertical Mixed Use Building Combining district, zoning. The proposed zoning is compatible and consistent with surrounding land uses and zoning patterns in this area as there is DMU-H zoning to the southeast and DMU-CO zoning to the west. The area under consideration is located to the south of the West Campus Neighborhood Overlay (Inner West Campus), across W. Martin Luther King, Jr. Boulevard. The lots in question are within the Northwest District in the Downtown Area Plan. The DAP calls for DMU 60 for these tracts and this property is ineligible for the Downtown Density Bonus Program (*please see attached Exhibit D-Downtown Austin Plan Exhibits*). However, with the adoption of VMU2 and modification of compatibility and parking requirements along certain roadways, the City Council has signaled that they are supportive of additional height on major corridors. Therefore, the staff is recommending DMU-V zoning for this property that fronts onto West Martin Luther King, Jr. Boulevard, a Level 3/Arterial Roadway. The DMU base district permits a maximum height of 120 feet.

The staff supports DMU-V zoning at this location because it is consistent with the DMU designation in the Downtown Area Plan (DAP). The addition of the "V", VMU overlay, will permit the applicant to provide multifamily housing at this location and will encourage the development of more on-site affordable units. The proposed housing is consistent with the goals and priorities that have been identified in the City of Austin's Strategic Housing Blueprint. There are transportation options available in this area with exiting sidewalks and a shared bike lanes on Martin Luther King, Jr. Boulevard and Rio Grande Street and a Metro Rapid Bus route two blocks to the east along Guadalupe Street.

The applicant agrees with the staff's recommendation.

BASIS OF RECOMMENDATION:

1. The proposed zoning should be consistent with the purpose statement of the district sought.

Downtown Mixed Use district is intended for areas on the periphery of CBD classifications in the central core area, permitting a variety of uses compatible with

downtown Austin and allowing intermediate densities as a transition from the commercial core to surrounding districts. Site development regulations are intended to permit combinations of office, retail, commercial, and residential uses within a single development.

Vertical Mixed Use Building (V) combining district may be applied in combination with any commercial base zoning district and allows for a combination of office, retail, commercial and residential uses within a vertical mixed use building.

2. The proposed zoning should promote consistency and orderly planning.

The proposed DMU-V zoning would be consistent with the DMU-CO zoning to southwest and DMU-H zoning to the west of this site, across Rio Grande Street. There are multifamily uses to the south (Penthouse Apartments) and west and restaurant and retail uses to the north and east. The site under consideration is located at the southeast intersection of a Level 3/arterial roadway, W. Martin Luther King. Jr. Boulevard, and a Level 2/ collector street, Rio Grande Boulevard. There is access to public transit with a Capital Metro bus route and a Metro Rapid bus route along Guadalupe Street two blocks to the east.

This property is located within the Northwest District in the Downtown Area Plan. The Downtown Area Plan calls for DMU 60 zoning for these tracts. However, the City Council has signaled that they are supportive/ comfortable with additional height on major corridors with the amendments to VMU (VMU2) and the modification of parking requirements along certain roadways, such as Martin Luther King Jr. Boulevard.

3. The proposed zoning should allow for a reasonable use of the property.

The proposed DMU-V zoning would permit the applicant to redevelop the property with residential and other supporting uses that would be consistent with the residential, civic, office and low density commercial uses in this area.

	ZONING	LAND USES
Site	CS	Laundry Services (Jack Brown Cleaners); Billboard
North	CS-1-NP, CS-NP, P	Restaurant (Kesos Tacos) and Retail (The UPS Store)
South	GO	Multifamily (Penthouse Apartments)
East	CS-MU	Restaurant (Jimmy John's)
West	GO, DMU-H	Multifamily, Office (Austin Symphony Orchestra)

EXISTING ZONING AND LAND USES:

NEIGHBORHOOD PLANNING AREA: Downtown Austin Plan (Northwest District)

TIA: Not Required

11 C14-2022-0093 - SDC-MLK; District 9 C14-2022-0093

WATERSHED: Shoal Creek

<u>SCHOOLS</u>: Austin I.S.D. Matthews Elementary School O'Henry Middle School Austin High School

NEIGHBORHOOD ORGANIZATIONS:

Austin Independent School District Austin Lost and Found Pets Austin Neighborhoods Council Central Austin Community Development Corporation City of Austin Downtown Commission Downtown Austin Alliance Friends of Austin Neighborhoods Historic Austin Neighborhood Association Homeless Neighborhood Association Neighborhood Empowerment Foundation Old Austin Neighborhood Association Preservation Austin **SELTEXAS** Shoal Creek Conservancy Sierra Club, Austin Regional Group West Downtown Alliance, Inc.

AREA CASE HISTORIES:

NUMBER	REQUEST	COMMISSION	CITY COUNCIL
C14-2010-0035	GO to DMU	5/11/10: Approved the staff's	6/24/10: DMU zoning was approved
(1800 Nueces		recommendation for DMU-CO	with the following additional
Street)		zoning, with the conditions to	conditions: 1) The following uses
		prohibit Laundry services and	are prohibited uses of the Property:
		Pawnshops; was approved by	Automotive rentals, Automotive
		Commissioner Clint Small's	repair services, Automotive sales,
		motion, Commissioner Benjamin	Automotive washing,
		Deleon second the motion on a	Bail bond services, Cocktail lounge,
		vote of 6-2; Commissioners	Laundry service, Limited
		Mandy Dealey and Saundra Kirk	Warehousing and distribution,
		voted against the motion (nay),	Maintenance & service facilities,
		Commissioner Jay Reddy was	Pawn shop services, Service station
		absent.	and Vehicle storage.
			2) Exterminating services use is a
			conditional use of the Property.
			3) The maximum height of a
			building or structure is 60 feet from
			ground level. 4) The minimum rear
			yard setback is 5 feet. 5) The

minimum interior side yard setback is 5 feet., on consent on Council Member Morrison's motion,
Council Member Spelman's second
on a 7-0 vote.

RELATED CASES: N/A

EXISTING STREET CHARACTERISTICS:

Name	ASMP Classification	ASMP Required ROW	Existing ROW	Existing Pavement	Sidewalks	Bicycle Route	Capital Metro (within ¹ / ₄ mile)
West Martin Luther King Jr. Boulevard	Local Mobility – Level 3 (Minor Arterial/Major Arterial)	80 feet	86 feet	60 feet	9 feet existing sidewalks	On-street shared lane, future protected bike lane proposed	None
Rio Grande Street	Local Mobility – Level 2 (Collector)	80 feet	80 feet	40 feet	6 feet existing sidewalk	On-street shared lane	None

11 C14-2022-0093 - SDC-MLK; District 9 C14-2022-0093

OTHER STAFF COMMENTS:

Comprehensive Planning

No comments received.

Environmental

No review necessary.

Fire

No comments.

Parks and Recreation

Parkland dedication will be required for the new applicable uses proposed by this development, multifamily with LI-PDA zoning, at the time of subdivision or site plan, per City Code § 25-1-601. Whether the requirement shall be met with fees in-lieu or dedicated land will be determined using the criteria in City Code Title 25, Article 14, as amended. Should fees in-lieu be required, those fees shall be used toward park investments in the form of land acquisition and/or park amenities within the surrounding area, per the Parkland Dedication Operating Procedures § 14.3.11 and City Code § 25-1-607 (B)(1) & (2).

If the applicant wishes to discuss parkland dedication requirements in advance of site plan or subdivision applications, please contact this reviewer: <u>thomas.rowlinson@austintexas.gov</u>. At the applicant's request, PARD can provide an early determination of whether fees in-lieu of land will be allowed.

Site Plan

Site plans will be required for any new development other than single-family or duplex residential.

Any development which occurs in an SF-6 or less restrictive zoning district which is located 540-feet or less from property in an SF-5 or more restrictive zoning district will be subject to compatibility development regulations.

Any new development is subject to Subchapter E. Design Standards and Mixed Use. Additional comments will be made when the site plan is submitted.

Compatibility Standards

The site is subject to compatibility standards. Along the Western property line, the following standards apply:

• for a structure more than 100 feet but not more than 300 feet from property zoned SF-5 or more restrictive, 40 feet plus one foot for each 10 feet of distance in excess of 100 feet from the property zoned SF-5 or more restrictive.

Additional design regulations will be enforced at the time a site plan is submitted.

The applicant is responsible for requesting relocation and demolition permits once the site plan is approved. The City Historic Preservation Officer will review all proposed building demolitions and relocations prior to site plan approval. If a building meets city historic criteria, the Historic Landmark Commission may initiate a historic zoning case on the property.

Transportation

A traffic impact analysis is not required as the proposal does not exceed the thresholds established in the Land Development Code.

The ASMP requires a minimum of 80 feet of right-of-way for **West Martin Luther King Jr. Boulevard**. No additional right-of-way will need to be dedicated; right-of-way is sufficient per the ASMP (LDC 25-6-55).

The ASMP requires a minimum of 80 feet of right-of-way for **Rio Grande Street**. No additional right-of-way will need to be dedicated; right-of-way is sufficient per the ASMP (LDC 25-6-55). Bike lane improvements are recommended.

Water Utility

The landowner intends to serve the site with City of Austin water and wastewater utilities. The landowner, at own expense, will be responsible for providing any water and wastewater utility improvements, offsite main extensions, utility relocations and or abandonments required by the land use. The water and wastewater utility plan must be reviewed and approved by Austin Water for compliance with City criteria and suitability for operation and maintenance.

Depending on the development plans submitted, water and or wastewater service extension requests may be required. All water and wastewater construction must be inspected by the City of Austin.

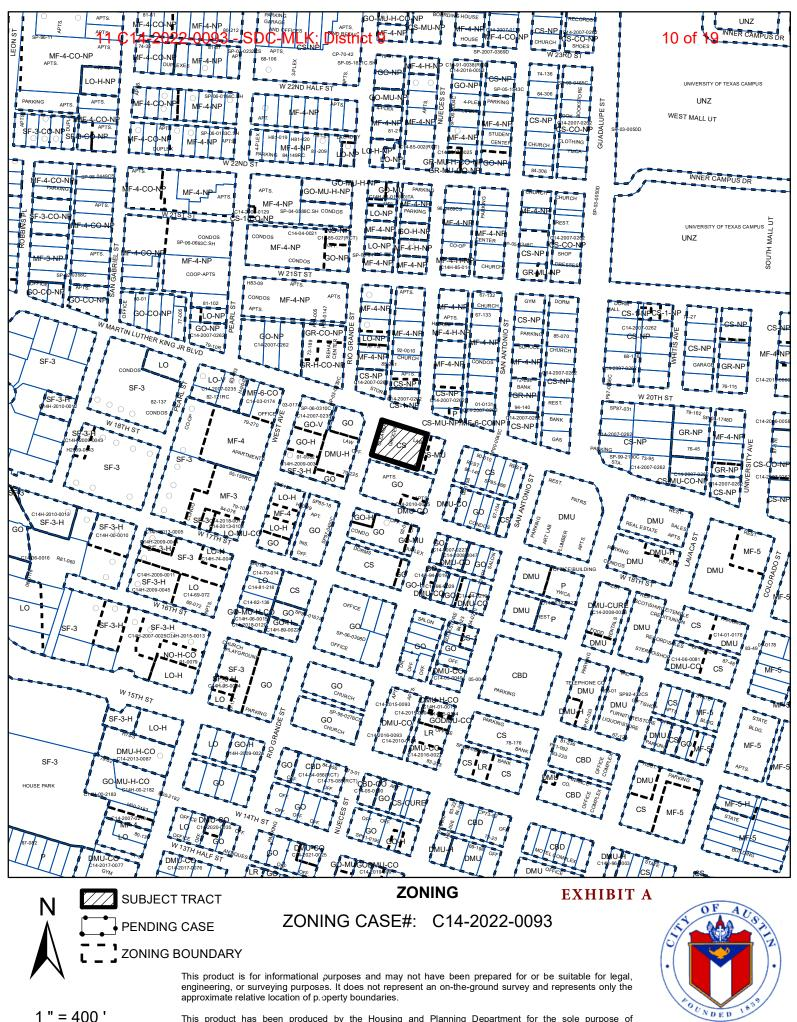
The landowner must pay the City inspection fee with the utility construction. The landowner must pay the tap and impact fee once the landowner makes an application for a City of Austin water and wastewater utility tap permit.

11 C14-2022-0093 - SDC-MLK; District 9 C14-2022-0093

INDEX OF EXHIBITS TO FOLLOW

A: Zoning Map B. Aerial Map

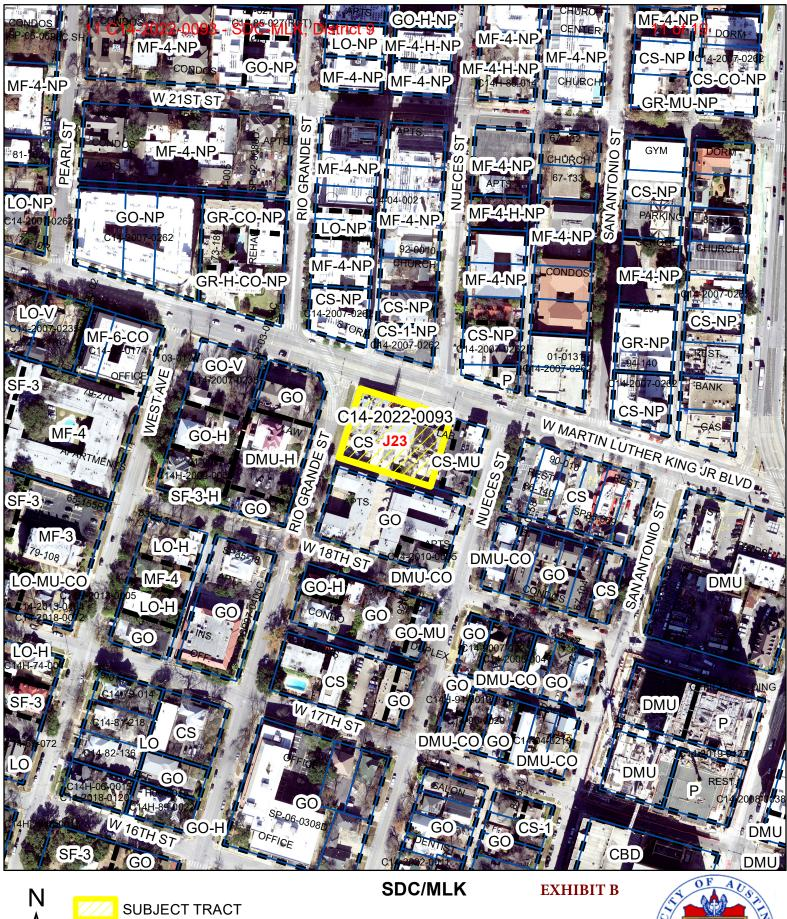
- C. Applicant's Amended Request Letter D. Correspondence from Interested Parties

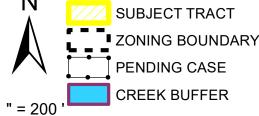


1 " = 400 '

This product has been produced by the Housing and Planning Department for the sole purpose of geographic reference. No warranty is made by the City of Austin regarding specific accuracy or

Created: 7/11/2022





ZONING CASE#: LOCATION: SUBJECT AREA: GRID:

C14-2022-0093 607 W Martin Luther King Jr Blvd 0.6784 Acres J23 MANAGER: Sherri Sirwaitis



Created: 8/30/2022 by: MeeksS

This product has been produced by the Housing and Planning Department for the sole purpose of geographic reference. No warranty is made by the City of Austin regarding specific accuracy or completeness.

ALICE GLASCO CONSULTING

November 22, 2022

Rosie Truelove, Director Housing & Planning Department 1000 E 11th Steet, Suite 200 Austin, Texas 78702

RE: 607, 611 & 615 W, Martin Luther King Jr. Blvd. & 1809 Rio Grande Street- An Amendment to Rezoning Request – case no. C14-2022-0093

Dear Rosie:

As the agent for Schlosser Development Group, the prospective developer of the above referenced property, I would like to amend the rezoning request to DMU-V

Justification For DMU-V Rezoning

- 1. MLK Jr. Blvd., from North Lamar to FM 969 is a <u>2016 approved bond</u> <u>corridor.</u>
- 2. <u>**Project connect**</u> proposed light rail on Guadalupe Street is approximately one block away from the subject site.
- 3. West MLK Jr. Blvd., from San Jacinto Street, eastward to the Austin City limits/SH 130, is designated as an **Imagine Austin Corridor** and considered appropriate for Vertical Mixed Use, which means that it should also be appropriate from N. Lamar Blvd. to San Jacinto Blvd.

Please let me know if you have any questions or need additional information.

Sincerely,

Alíce Glasco

Alice Glasco, President AG Consulting

Cc: Joi Harden, Zoning Division Manager, City of Austin Sherri Sirwaitis, Zoning Planner

11 C14-2022-0093 - SDC-MLK; District 9

From:Chaffin, HeatherTo:Sirwaitis, SherriSubject:FW: case #C14-2022-0093Date:Friday, August 5, 2022 1:04:10 PM

From: Scotty Sayers <>
Sent: Friday, July 29, 2022 1:33 PM
To: Chaffin, Heather <Heather.Chaffin@austintexas.gov>
Subject: case #C14-2022-0093

*** External Email - Exercise Caution ***

Heather Chaffin City of Austin Case Manager: C14-2022-0093

Dear Ms. Chaffin,

We are the property owners of 1800 Nueces, in the same block as the proposed Brown Family application. We support the application for the proposed zoning change.

Please feel free to call us if you have any questions, but we are firm believers that density needs to be increased in this area of downtown.

Best regards, Scott Sayers Julie Sayers

> **CAUTION:** This email was received at the City of Austin, from an EXTERNAL source. Please use caution when clicking links or opening attachments. If you believe this to be a malicious and/or phishing email, please forward this email to <u>cybersecurity@austintexas.gov</u>.

11 C14-2022-0093 - SDC-MEK, DISTICT 9

PUBLIC HEARING INFORMATION

This zoning/rezoning request will be reviewed and acted upon at two public hearings: before the Land Use Commission and the City Council. Although applicants and/or their agent(s) are expected to participate in a public hearing, you are not required to participate. This meeting will be conducted both online and in-person at which you will have the opportunity to speak FOR or AGAINST the proposed development or change. Contact the case manager for further information on how to participate in the public hearings. You may also contact a neighborhood or environmental organization that has expressed an interest in an application affecting your neighborhood.

Staff is conducting a pilot program to receive case-related comments online which can be accessed through this link or QR code: <u>https://bit.ly/ATXZoningComment.</u>



During its public hearing, the board or commission may postpone or continue an application's hearing to a later date or may evaluate the City staff's recommendation and public input forwarding its own recommendation to the City Council. If the board or commission announces a specific date and time for a postponement or continuation that is not later than 60 days from the announcement, no further notice is required.

During its public hearing, the City Council may grant or deny a zoning request or rezone the land to a less intensive zoning than requested but in no case will it grant a more intensive zoning.

However, in order to allow for mixed use development, the Council may add the MIXED USE (MU) COMBINING DISTRICT to certain commercial districts. The MU Combining District simply allows residential uses in addition to those uses already allowed in the seven commercial zoning districts. As a result, the MU Combining District allows the combination of office, retail, commercial, and residential uses within a single development.

For additional information on the City of Austin's land development process, visit our website: <u>www.austintexas.gov/planning</u>.

Written comments must be submitted to the board or commission (or the contact person listed on the notice) before the public hearing. Your comments should include the board or commission's name, the scheduled date of the public hearing, and the Case Number and the contact person listed on the notice. Correspondence and information submitted to the City of Austin are subject to the Texas Public Information Act (Chapter 552) and will be published online.

Case Number: C14-2022-0093 Contact: Sherri Sirwaitis, 512-974-3057 Public Hearing: December 20, 2022, Planning Commission I am in favor Your Name (please print) I object Your address(es) affected by this application (optional) 2022 Daytime Telephone (Optional): 5/2-413-6283 oner 's consultant Comments: niff the 54 8 the Judapi sociation on Drailet id at town If you use this form to comment, it may be returned to:

City of Austin, Housing & Planning Department Sherri Sirwaitis P. O. Box 1088, Austin, TX 78767 Or email to: sherri.sirwaitis@austintexas.gov

11 C14-2022-0093 - SDC-MLK, District 9

PUBLIC HEARING INFORMATION

This zoning/rezoning request will be reviewed and acted upon at two public hearings: before the Land Use Commission and the City Council. Although applicants and/or their agent(s) are expected to participate in a public hearing, you are not required to participate. This meeting will be conducted both online and in-person at which you will have the opportunity to speak FOR or AGAINST the proposed development or change. Contact the case manager for further information on how to participate in the public hearings. You may also contact a neighborhood or environmental organization that has expressed an interest in an application affecting your neighborhood.

Staff is conducting a pilot program to receive case-related comments online which can be accessed through this link or QR code: https://bit.ly/ATXZoningComment.



During its public hearing, the board or commission may postpone or continue an application's hearing to a later date or may evaluate the City staff's recommendation and public input forwarding its own recommendation to the City Council. If the board or commission announces a specific date and time for a postponement or continuation that is not later than 60 days from the announcement, no further notice is required.

During its public hearing, the City Council may grant or deny a zoning request or rezone the land to a less intensive zoning than requested but in no case will it grant a more intensive zoning.

However, in order to allow for mixed use development, the Council may add the MIXED USE (MU) COMBINING DISTRICT to certain commercial districts. The MU Combining District simply allows residential uses in addition to those uses already allowed in the seven commercial zoning districts. As a result, the MU Combining District allows the combination of office, retail, commercial, and residential uses within a single development.

For additional information on the City of Austin's land development process, visit our website: <u>www.austintexas.gov/planning</u>.

Written comments must be submitted to the board or commission (or the contact person listed on the notice) before the public hearing. Your comments should include the board or commission's name, the scheduled date of the public hearing, and the Case Number and the contact person listed on the notice. Correspondence and information submitted to the City of Austin are subject to the Texas Public Information Act (Chapter 552) and will be published online.

Case Number: C14-2022-0093				
Contact: Sherri Sirwaitis, 512-974-3057				
Public Hearing: December 20, 2022, Planning Commission				
TileC				
Julie Sayers	J am in favor			
Vour Mama Inlage print	I object			
1800 Nyreces ST 10/05				
Your address(es) affected by this application (optional)				
here agas	12-11-22			
	12-11-22			
Signature	Date			
Daytime Telephone (Optional):	<i>a</i> .			
	1			
Comments: God ADEA For NERUBE	nhood -			
under and C. D. March	1- A ADDAL			
- Wall NOI IN THE JICE	20144001			
· · · · · · · · · · · · · · · · · · ·				
	· w.			
If you use this form to comment, it may be returned to:				
City of Austin, Housing & Planning Department				
Sherri Sirwaitis				
P. O. Box 1088, Austin, TX 78767				
Or email to:				
sherri.sirwaitis@austintexas.gov				
, and the second s				

11 C14-2022-0093 - SDC-MLK, District 9

PUBLIC HEARING INFORMATION

This zoning/rezoning request will be reviewed and acted upon at two public hearings: before the Land Use Commission and the City Council. Although applicants and/or their agent(s) are expected to participate in a public hearing, you are not required to participate. This meeting will be conducted both online and in-person at which you will have the opportunity to speak FOR or AGAINST the proposed development or change. Contact the case manager for further information on how to participate in the public hearings. You may also contact a neighborhood or environmental organization that has expressed an interest in an application affecting your neighborhood.

Staff is conducting a pilot program to receive case-related comments online which can be accessed through this link or QR code: https://bit.ly/ATXZoningComment.



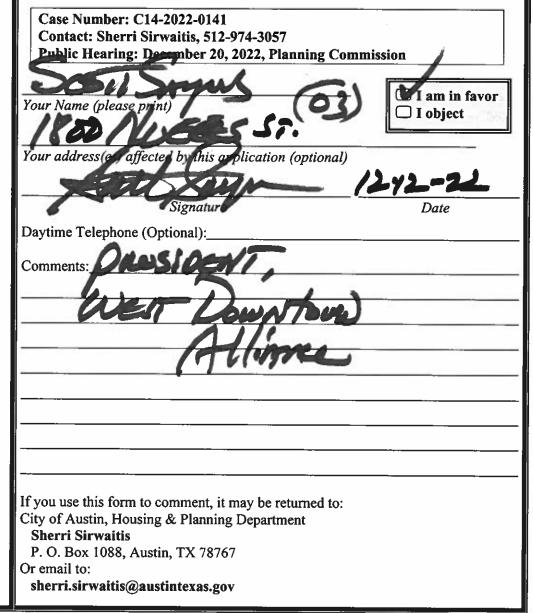
During its public hearing, the board or commission may postpone or continue an application's hearing to a later date or may evaluate the City staff's recommendation and public input forwarding its own recommendation to the City Council. If the board or commission announces a specific date and time for a postponement or continuation that is not later than 60 days from the announcement, no further notice is required.

During its public hearing, the City Council may grant or deny a zoning request or rezone the land to a less intensive zoning than requested but in no case will it grant a more intensive zoning.

However, in order to allow for mixed use development, the Council may add the MIXED USE (MU) COMBINING DISTRICT to certain commercial districts. The MU Combining District simply allows residential uses in addition to those uses already allowed in the seven commercial zoning districts. As a result, the MU Combining District allows the combination of office, retail, commercial, and residential uses within a single development.

For additional information on the City of Austin's land development process, visit our website: <u>www.austintexas.gov/planning</u>.

Written comments must be submitted to the board or commission (or the contact person listed on the notice) before the public hearing. Your comments should include the board or commission's name, the scheduled date of the public hearing, and the Case Number and the contact person listed on the notice. Correspondence and information submitted to the City of Austin are subject to the Texas Public Information Act (Chapter 552) and will be published online.



11 C14-2022-0093 - SDC-MLK, District 9

PUBLIC HEARING INFORMATION

This zoning/rezoning request will be reviewed and acted upon at two public hearings: before the Land Use Commission and the City Council. Although applicants and/or their agent(s) are expected to participate in a public hearing, you are not required to participate. This meeting will be conducted both online and in-person at which you will have the opportunity to speak FOR or AGAINST the proposed development or change. Contact the case manager for further information on how to participate in the public hearings. You may also contact a neighborhood or environmental organization that has expressed an interest in an application affecting your neighborhood.

Staff is conducting a pilot program to receive case-related comments online which can be accessed through this link or QR code: <u>https://bit.ly/ATXZoningComment.</u>



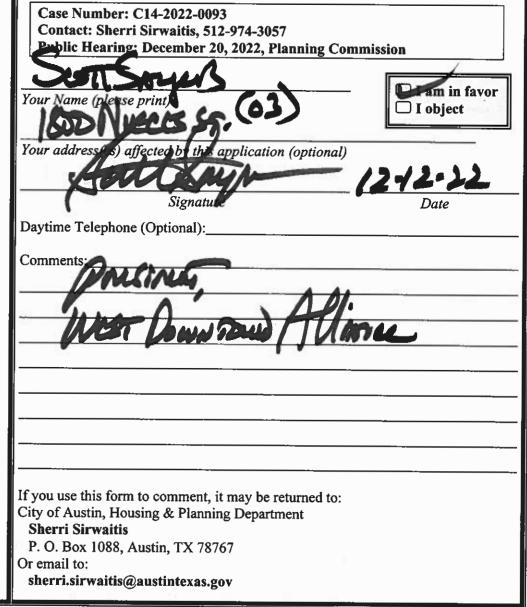
During its public hearing, the board or commission may postpone or continue an application's hearing to a later date or may evaluate the City staff's recommendation and public input forwarding its own recommendation to the City Council. If the board or commission announces a specific date and time for a postponement or continuation that is not later than 60 days from the announcement, no further notice is required.

During its public hearing, the City Council may grant or deny a zoning request or rezone the land to a less intensive zoning than requested but in no case will it grant a more intensive zoning.

However, in order to allow for mixed use development, the Council may add the MIXED USE (MU) COMBINING DISTRICT to certain commercial districts. The MU Combining District simply allows residential uses in addition to those uses already allowed in the seven commercial zoning districts. As a result, the MU Combining District allows the combination of office, retail, commercial, and residential uses within a single development.

For additional information on the City of Austin's land development process, visit our website: <u>www.austintexas.gov/planning</u>.

Written comments must be submitted to the board or commission (or the contact person listed on the notice) before the public hearing. Your comments should include the board or commission's name, the scheduled date of the public hearing, and the Case Number and the contact person listed on the notice. Correspondence and information submitted to the City of Austin are subject to the Texas Public Information Act (Chapter 552) and will be published online.



From:	William Schmidt
To:	Sirwaitis, Sherri
Subject:	C14-2022-0093 FW: Judges Hill position on rezoning request for MLK property
Date:	Monday, January 30, 2023 9:54:38 PM

You don't often get email from bill@billschmidtlaw.com. Learn why this is important

*** External Email - Exercise Caution ***

Resending with Case number in Subject line, thanks. Bill

From: William Schmidt []
Sent: Monday, January 30, 2023 5:58 PM
To: 'sherri.sirwaitis@austintexas.gov'
Subject: Judges Hill position on rezoning request for MLK property

Ms. Sirwaitis: I am the owner/resident of the historical property known as the West

Hill Carriage House located at 707 W 18th Street in the Judges Hill Neighborhood. I purchased the property in 1992 for use as my Law Office and remain here as my residence since retirement. Originally the carriage house was a component of the main house located at 1703 West Avenue which was built in the 1850's and designed by the noted architect, Abner Cook, as somewhat of a replica of the Governor's Mansion. My property has been maintained and preserved under historical guidelines. The Historic Commission has deemed my residence a

distinctive structure which serves as a major example, along with other 19th Century structures in the Judges Hill Neighborhood.

I live in the shadow of the proposed building and currently can still see the top of the UT tower from my upstairs window. Our unique and historic neighborhood is in favor of needed redevelopment of the subject property, but the 120' project violates existing ordinances and would undermine the historical essence of not just my one building, but of the whole community of the Judges Hill Neighborhood.

My location on 18th Street is the next street south of MLK and exiting Judges Hill Neighborhood onto MLK is already difficult at heavy traffic times. Although now fully designated a medium corridor, MLK is actually a 2 lane road from Lamar at its west side origin until it approaches the subject property. The project as proposed will undoubtedly generate an untenable traffic situation.

Thank you for your consideration of our concerns. We trust that the Planning Commission will only approve a project that best serves this portion of Central Austin which is neither Downtown, UT or Government Offices, but rather a residential and small business community which services those areas with a unique and historical flavor.

Respectfully submitted, William Schmidt

707 W 18th Street Austin, TX 78701

CAUTION: This email was received at the City of Austin, from an EXTERNAL source. Please use caution when clicking links or opening attachments. If you believe this to be a malicious and/or phishing email, please forward this email to cybersecurity@austintexas.gov.