

TRANSPORTATION PUBLIC WORKS

Active Transportation & Street Design (ATSD) Projects Update

Bicycle and Pedestrian Advisory Councils - Briefing



Project Mix





Support local and regional projects with multimodal street design outcomes



Street Design Services

Design, public engagement and delivery of projects on behalf of other capital programs such at Safe Routes to School

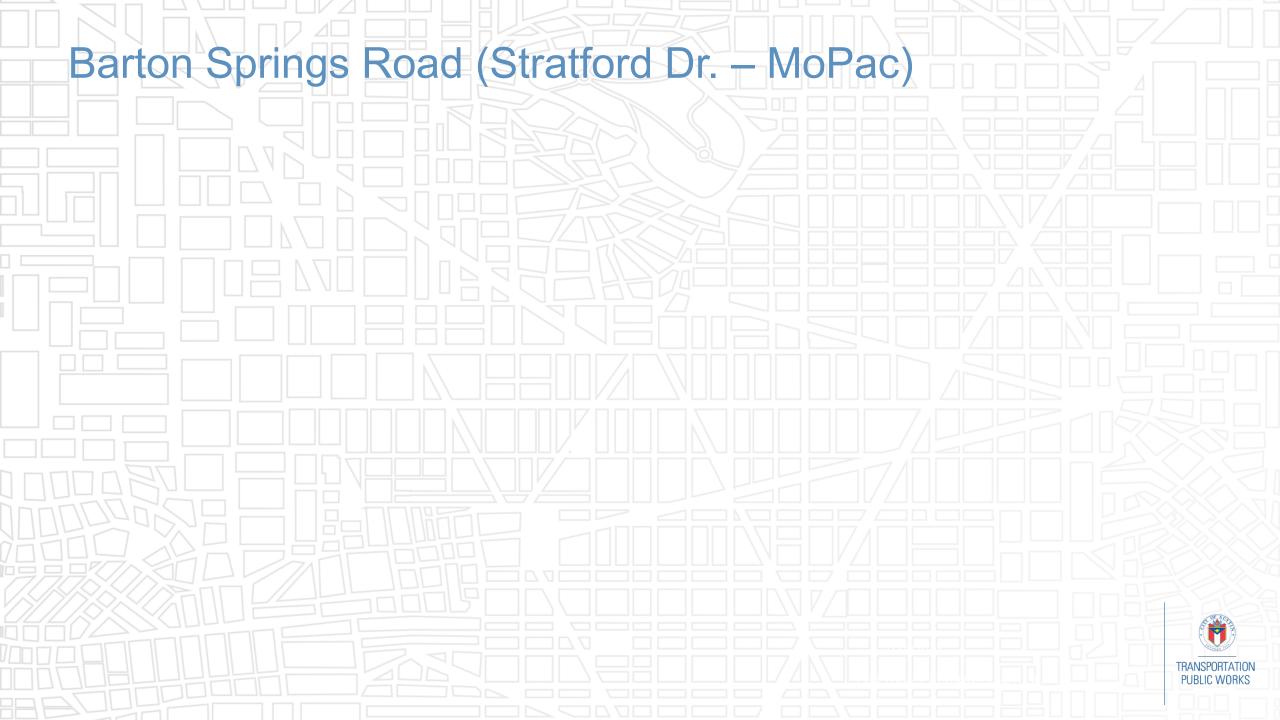


ATSD-Lead Projects

Projects that integrate Bikeway and Pedestrian Crossing investments with transit, safety and other elements.

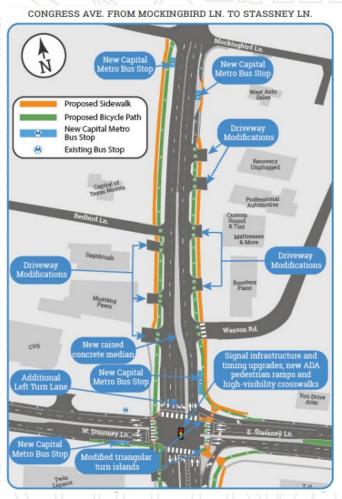






Congress Ave (Mockingbird Lane - Stassney Lane)





oncrete med New Left Turn Lane timing upgrades, new ADA pedestrian ramps and high-visibility crosswalks

7/26/2023
TRANSPORTATION PUBLIC WORKS

Edit footer in footer tab first



Copperfield Trail - Urban Trails Project









Chestnut Ave. (12th St. – 18th St.)









Kramer Lane at Burnet Road






E. 51st Street (IH-35 to Airport Blvd.)













Speedway at 30th St.





W. 50th St. Hancock Dr. W. 45th St. Ramsey Neighborhood Park W. 39th St. LEGEND Existing Bikeway New Bikeway New Sidewalk Crossing Improvements New Bus Stop Existing Bus Stop W 35th Stree

Bull Creek Road (45th St. – Hancock Dr. & 39th St. – Jefferson St.)



Connect to planned Airport Blvd. Corridor Program Project 11111 Bruning Ave. 177 пинининининини **LEGEND** Protected Bike Lanes New Sidewalks

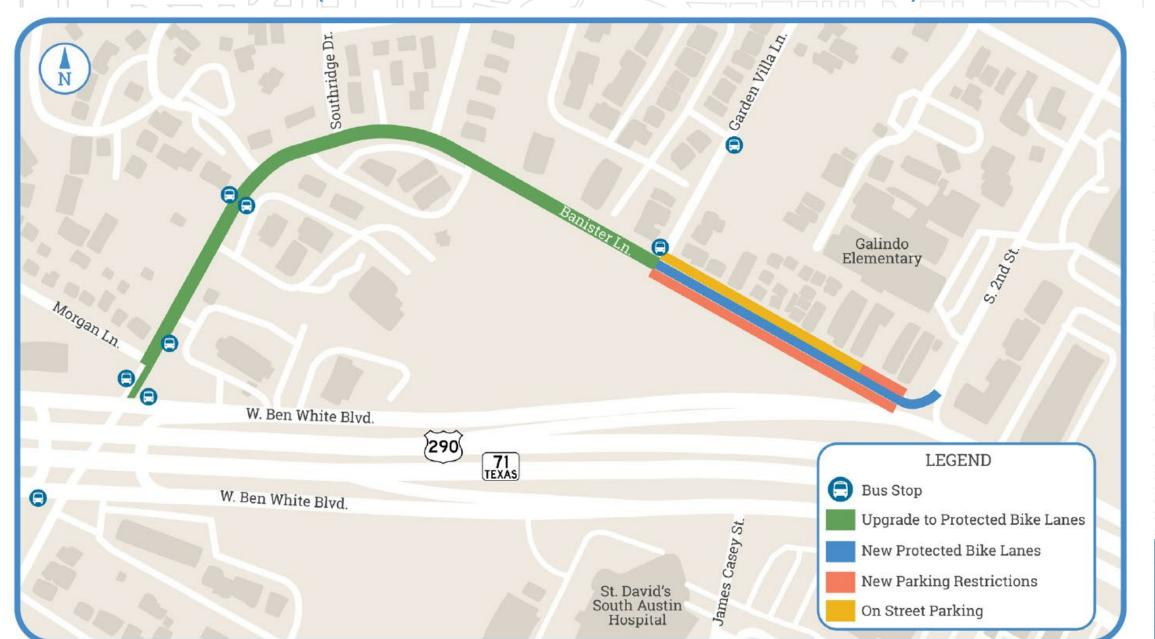
Bruning Ave. at E. 53rd



13 7/26/2023

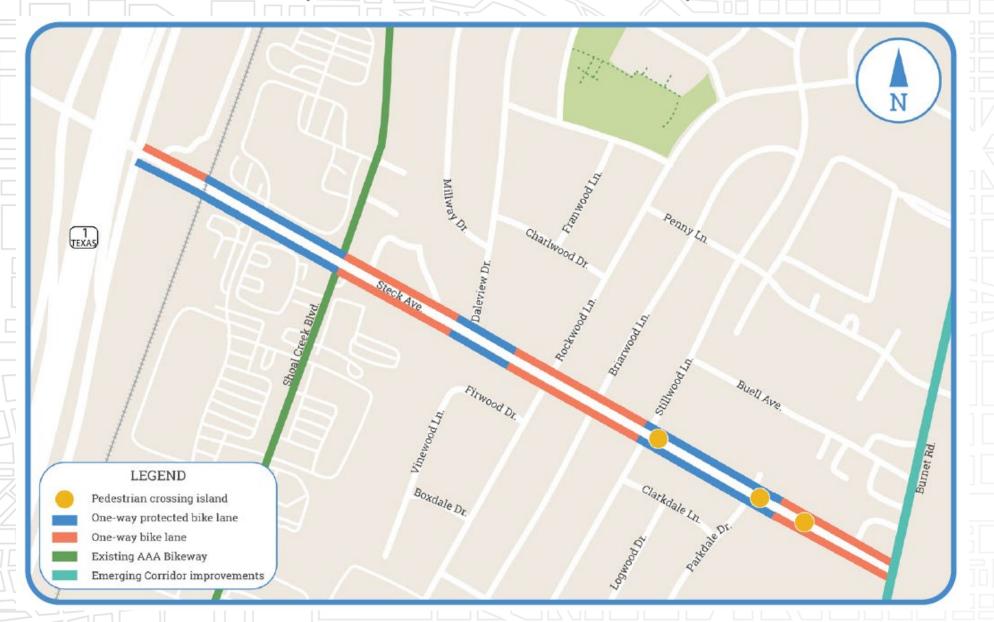


Banister Lane (Ben White Blvd. - S. 2nd Street)



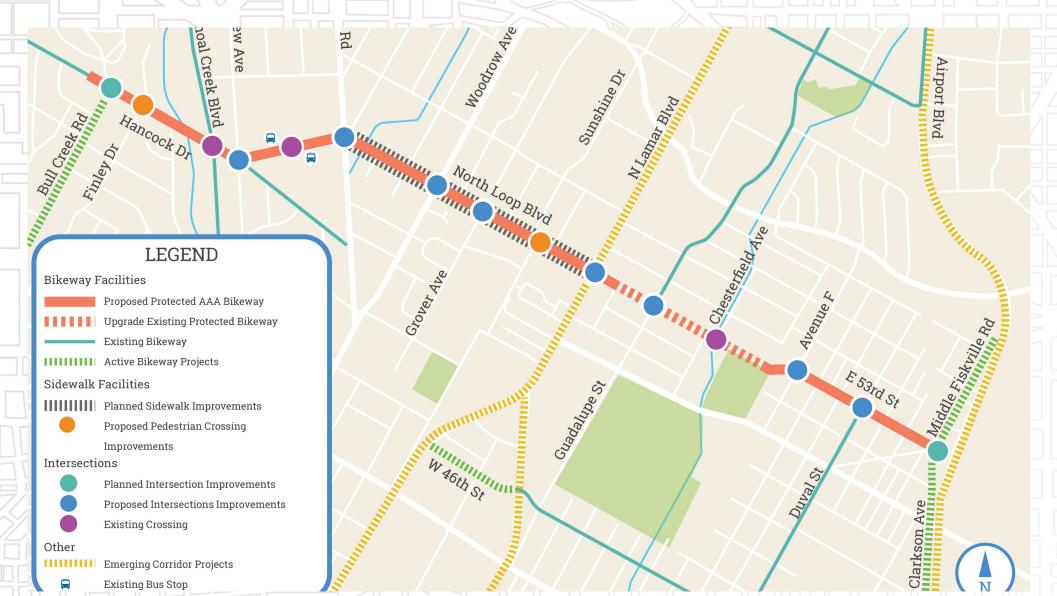


Steck Avenue (MoPac - Burnet Rd)






Hancock Dr. North Loop Blvd. E. 53rd St. (Bull Creek Rd. – Bruning Ave.





7/26/2023



More at Austin Mobility Flickr

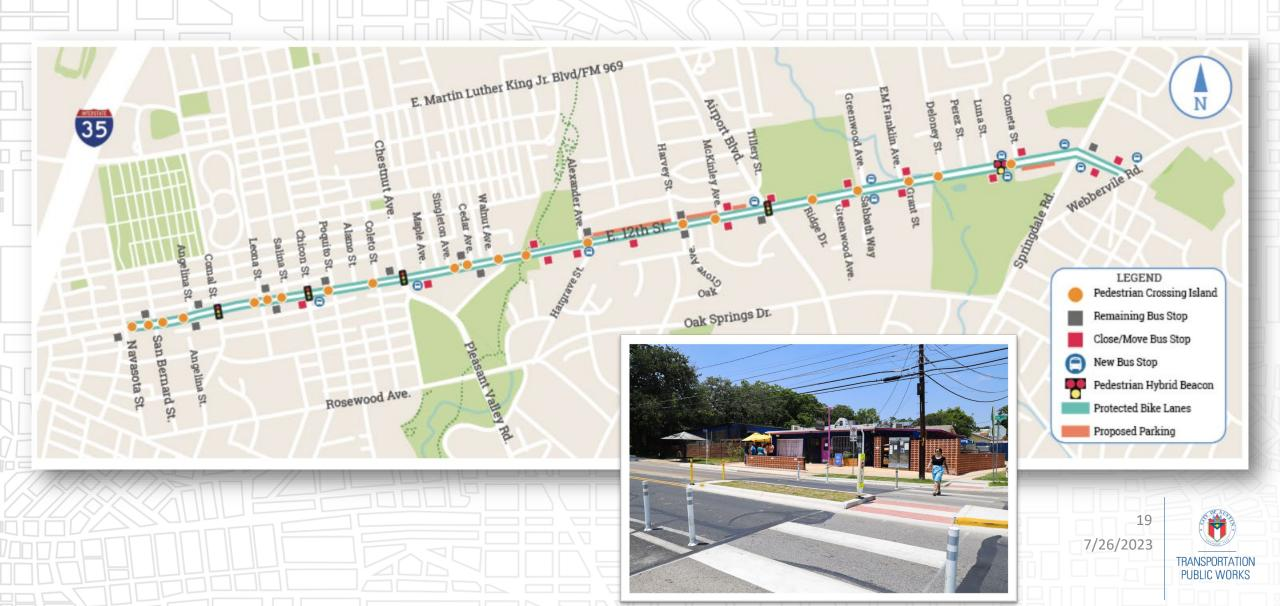






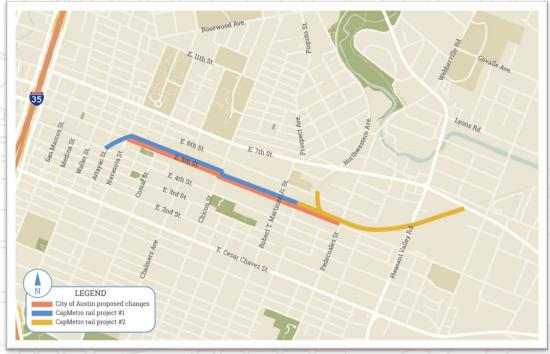


East 12th Street (Navasota Street - Webberville Road



East 5th Street Rail with Trail (Navasota St. - Pedernales St.)



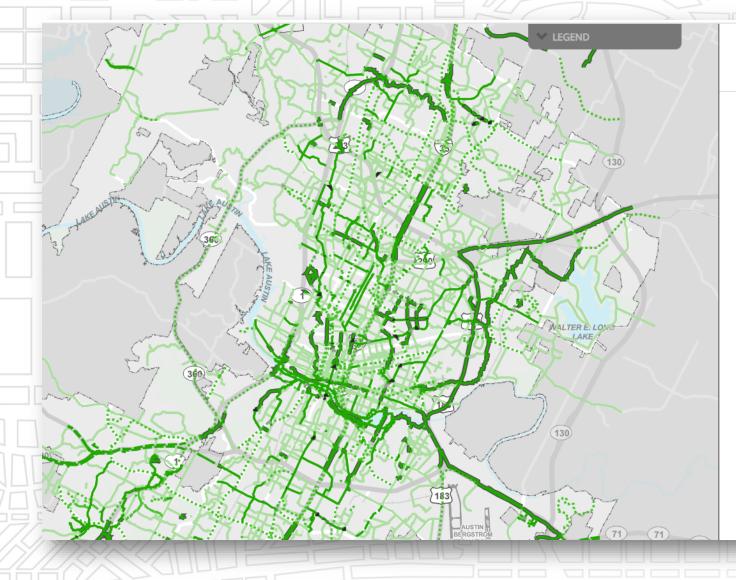


Share your feedback through August 14th! www.austintexas.gov/East5th





More available at www.austintexas.gov/aaabikenetwork



A Story Map

All Ages and Abilities Bicycle Priority Network

Buildout Status Map

This interactive map shows the current and anticipated build-out of the AAA Bicycle Network. This map helps understand how the existing network connects, where gaps exist and the status of projects to fill those gaps. Explore the map and click on pieces of the network to learn more about each project.

Wap Legend (Click on map for more information)
AAA Bicycle Priority Network
Complete (Full Build Quality)
Complete
Construction
Active
Potential
Protected Intersections
O Complete
Active
nhanced Bus Stops (Bus, Bike, Pedestrian Design)
Complete
Active