

LAKE BUCHANAN Buchanan Dam LAKE TRAVIS Handcox WTP Mansfield Dam Davis WTP Ullrich WTP Legend Water Treatment Plant (WTP) Dams Colorado River ---- Highways Austin Water Planning Area Boundary County Boundary

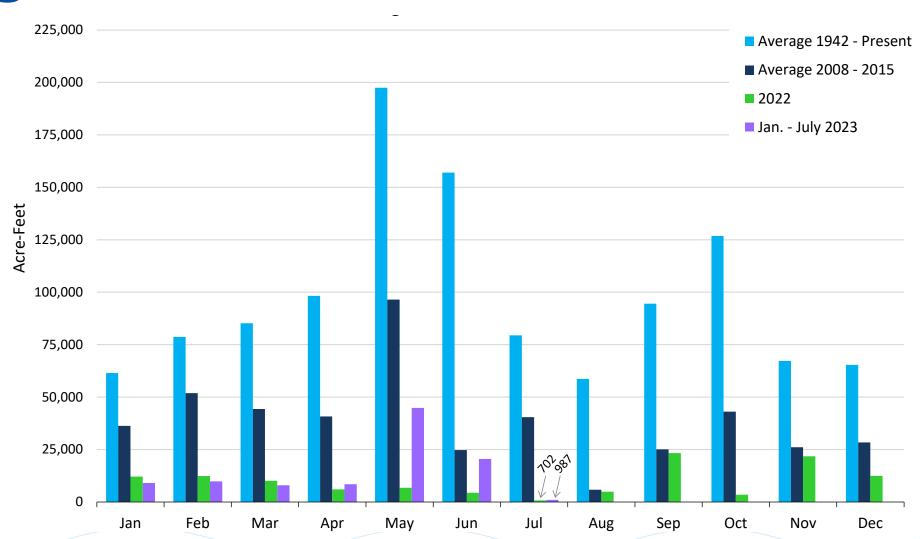
Water Supplies

City of Austin has access to water supplies of up to 325,000 acre-feet per year

Municipal supply comes from a combination of:

- City of Austin senior water rights (run-of-river)
- Water supply contracts with LCRA (providing firm water and firm back-up to Run of River rights)

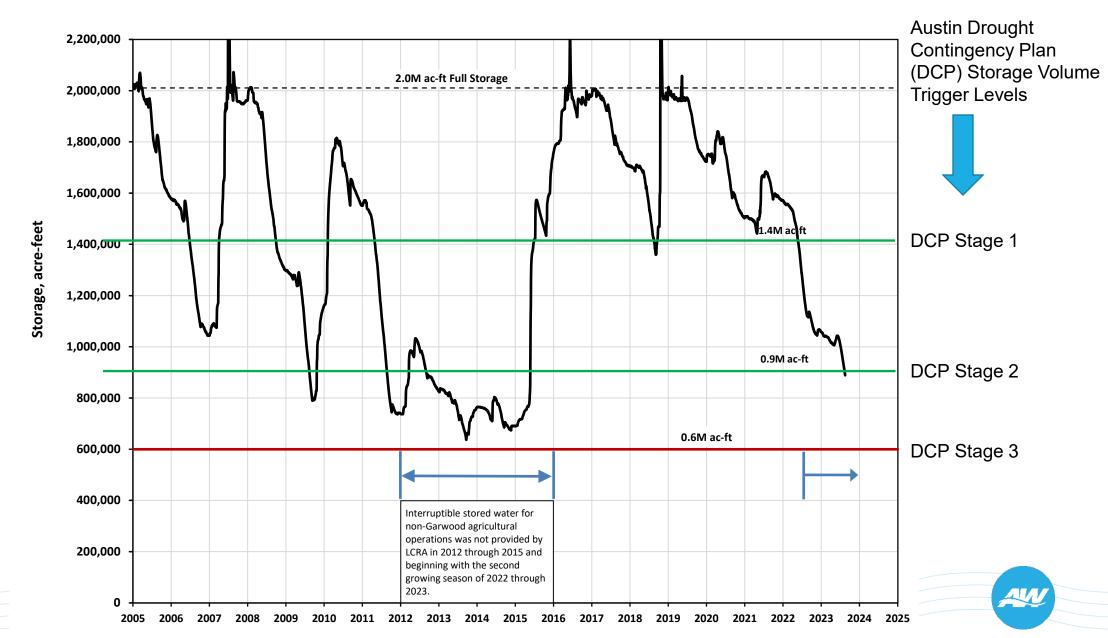
Highland Lakes Inflows





Combined Storage of Lakes Buchanan and Travis

January 1, 2005 through August 17, 2023



Texas Water Weekly

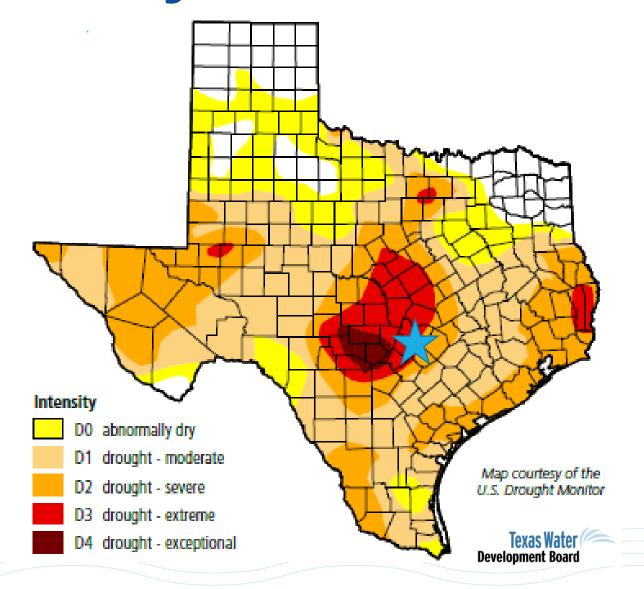
For the week of 08/14/23

Water conditions

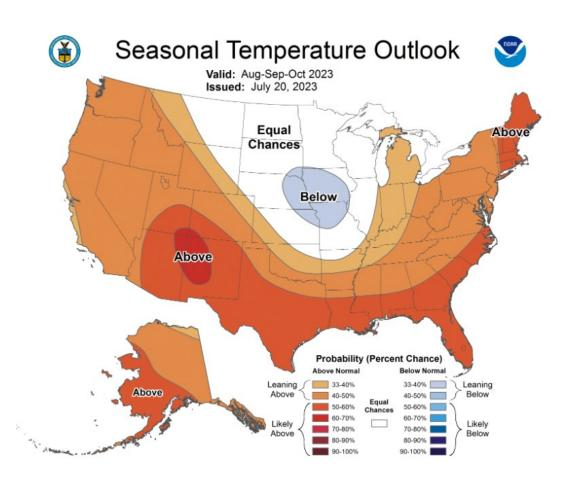
The area of the state impacted by drought increased for the eighth consecutive week. Large areas across the entire state experienced one class of drought degradation, and the most recent increase was the largest weekly increase in three years. Drought has reached its largest extent since early November 2022.

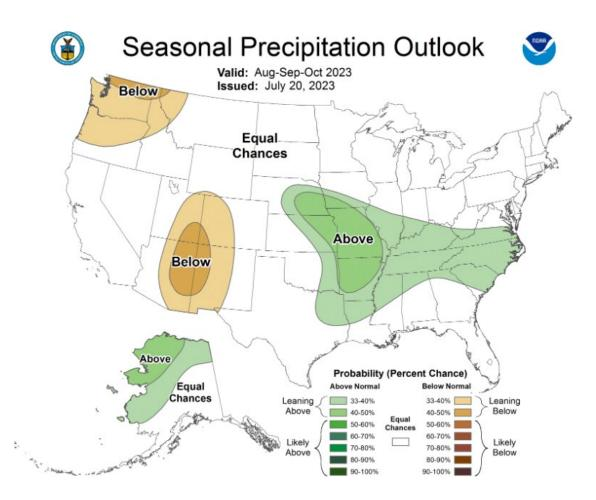
Drought conditions

- ♦ 69% now
- ♦ 52% a week ago
- 52% three months ago
- ♦ 96% a year ago



NOAA 3-Month Outlook: Aug - Oct



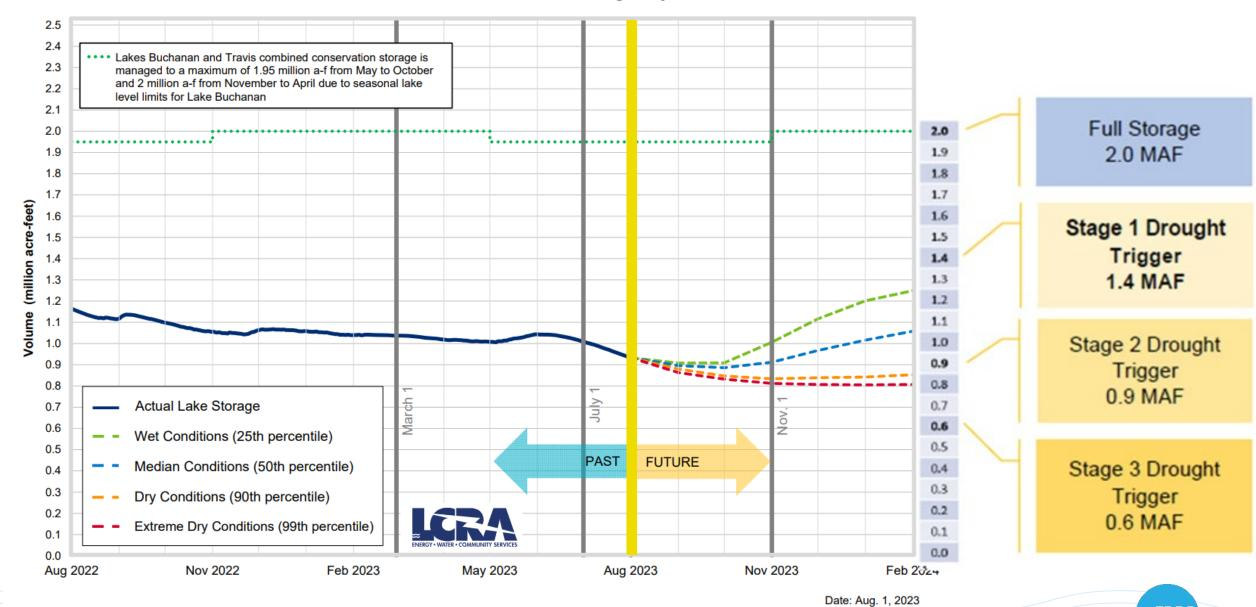


The seasonal outlooks combine long-term trends, soil moisture, and El Nino/Southern Oscillation.

There is a greater than 90% chance that El Niño will continue through the winter.



Lakes Buchanan and Travis Total Combined Storage Projections



Note: One acre-foot equals 325,851 gallons

Ongoing Activities

Monitoring

- Continued monitoring of Highland Lakes inflows, combined storage levels, forecasted weather conditions, and climate patterns
- Ongoing coordination with the Lower Colorado River Authority (LCRA) through our Water Partnership

Planning

- AW updating the Water Forward plan, with anticipated completion in 2024
- AW involved in the Region K water supply planning process

Implementation

- Water Forward conservation and reuse strategies
- Aquifer Storage and Recovery pilot project
- Indirect Potable Reuse preliminary planning



Recent Activities

- June 2022 Drought Stage 1
- Ongoing public messaging
 - Drought Response web page
 - Social media
 - Paid advertising
 - Portal messaging
 - Outreach events
- August 15 Drought Stage 2



July 2023 broke the record of consecutive days over 105 degrees! Hot temps coupled with little rainfall means we all need to conserve our precious resources. Consider skipping the carwash or cutting back on watering your lawn to #MakeltLast. Find conservation ideas at: https://www.austintexas.gov/department/saving-water-home





Stage 2 Drought Restrictions

- Landscape watering
 - Automatic irrigation
 - 1x per week (Wed/Thur)
 - Midnight **5:00 am**, 7:00 pm midnight
 - Hose-end sprinklers
 - 1x per week (Sat/Sun)
 - Midnight 10:00 am, 7:00 pm midnight
 - Increased enforcement patrols and investigations

- Ornamental fountains >4" are prohibited
- Golf course fairways irrigated1x per week
- Charity car washes not allowed
- Landscape establishment is no longer exempt from watering schedule



Next Steps

- For our customers we're in this together!
 - Take time to look at your own water use
 - Sign up for leak alerts in the My ATX Water portal
 - Ensure you know your watering schedule and are following it
 - Take steps to save water
- For more information: <u>AustinWater.org</u>



