# ZONING CHANGE REVIEW SHEET

CASE: C14-2023-0131 (E5ATX Rezone)

DISTRICT: 3

ADDRESS: 2613 and 2619 East 5<sup>th</sup> Street

ZONING FROM: LR-CO-MU-NP and GR-CO-MU-NP TO: CS-MU-CO-NP

<u>SITE AREA</u>: approximately 0.31 acres (approximately 13,591.5 square feet)

PROPERTY OWNER: E5ATX LLC

AGENT: Thrower Design, LLC (Ron Thower)

CASE MANAGER: Jonathan Tomko (512) 974-1057, jonathan.tomko@austintexas.gov

# STAFF RECOMMEDATION:

**Staff recommends granting general commercial services-mixed use-conditional overlayneighborhood plan (CS-MU-CO-NP) combining district zoning.** See the *basis or recommendation* section below for more information.

Staff's recommendation would maintain the Conditional Overlay present that **prohibits** the following uses:

- commercial off-street parking
- auto washing
- pawn shops
- adult businesses
- convenience storage
- kennels
- campground
- exterminators

# <u>PLANNING COMMISSION ACTION / RECOMMENDATION</u>: January 23, 2024: Case is scheduled to be heard by Planning Commission.

# CITY COUNCIL ACTION: TBD

ORDINANCE NUMBER: N/A

ISSUES: N/A

# CASE MANAGER COMMENTS:

The property in question is currently an approximately 1,800 square foot duplex and approximately 600 square foot office, both built in approximately 1970, and an approximately 1,500 square foot single family home built in approximately 1945. To the north is undeveloped land recently rezoned CS-MU-V-CO-NP by case C14-2020-0145 (*see area case histories section for more information*). To the south are three single family homes, two older and smaller and one newer and much larger. To the west is the

approximately 6,500 square foot Doggie Howser Pet Social Club built in approximately 2022. To the east is a largely undeveloped tract with a long empty metal carport that runs the length of the lot.

### BASIS OF RECOMMENDATION:

# The rezoning should be consistent with the policies and principles adopted by the City Council or Planning Commission.

The City Council and Planning Commission have made clear the need to promote housing density around public transportation assets and in and around Imagine Austin Centers and Corridors. This case exemplifies all of those principles. North Pleasant Valley Road is less than 500 feet to the east and is an Imagine Austin Corridor with bus service. There is a proposed Capital Metro Green Line (rail) stop proposed where North Pleasant Valley Road intersects with the railroad tracks one block north (approximately 700 feet northeast) of the subject tract. Lastly, the Plaza Saltillo Imagine Austin Center is approximately 500 feet to the west of the subject tract. With all of these important planning areas in the immediate area, it makes sense that this rezoning case should be granted to support these areas by promoting housing choice and walkability.

#### Granting of the request should result in an equal treatment of similarly situated properties.

Properties in the vicinity have been granted CS-MU-CO-NP zoning recently. Staff seeks to maintain the conditional overlay that has been applied on several other tracts in the area, prohibiting several CS uses that are the most intense given that there are single family zoned tracts immediately to the south. These prohibited uses are listed above in the *staff recommendation* section.

#### Zoning should allow for reasonable use of the property.

These two adjacent parcels have different zoning strings LR-CO-MU-NP and GR-CO-MU-NP, which makes it difficult to develop as one cohesive property. Given what the applicant is proposing with their request, the requested zoning would allow reasonable use of the property given the location of the site and area case histories granted for more intense uses.

	ZONING	LAND USES				
Site	LR-MU-CO-NP and GR-	An approximatley 1,800 square foot duplex and approximately				
	MU-CO-NP	600 square foot office, both built in approximately 1970. Ar				
		approximately 1,500 square foot single family home built in				
		approximately 1945.				
North	CS-MU-V-CO-NP	Undeveloped land (rezoned by case C14-2020-0145) – see				
		area case histories section below for more information				
South	SF-3-NP	3 single family homes: An approximately 600 square foot				
		single family home built in approximately 1939. An				
		approximately 1,400 square foot single family home built in				
		approximately 1947. An approximately 2,400 square foot				
		single family home built in approximately 2022.				
East	CS-MU-CO-NP	Long empty metal carport that runs the length of the lot which				
		is undeveloped apart from the carport.				
West	GR-MU-CO-NP	Approximately 6,500 square foot Doggie Howser Pet Social				
		Club built in approximately 2022.				

#### EXISTING ZONING AND LAND USES:

# NEIGHBORHOOD PLANNING AREA: Holly Neighborhood Planning Area

WATERSHED: Lady Bird Lake

<u>SCHOOLS</u>: A.I.S.D. Govalle Elementary School Martin Middle School Eastside Memorial High School

# COMMUNITY REGISTRY LIST:

Austin Independent School District, Austin Lost and Found Pets, Austin Neighborhoods Council, Barrio Unido Neighborhood Assn., Buena Vista Neighborhood Association, Capital Metro, Del Valle Conservancy, Coalition, Community East Austin El Concilio Mexican-American Neighborhoods, Friends of Austin Neighborhoods, Greater East Austin Neighborhood Association, Guadalupe Neighborhood Development Corporation, Homeless Neighborhood Association, Neighborhood Empowerment Foundation, Neighbors United for Progress, Preservation Austin, SELTexas, Sierra Club, Austin Regional Group, Tejano Town

Number	<u></u> Request	Commission	City Council		
C14-2023-0111 (518	The Applicant is	12.12.2023: PC	02.01.2024: Case is		
N. Pleasant Valley	proposing to rezone	approved staff	scheduled to be heard		
Rd.)	approximately 3.811	recommendation CS-	by Council.		
	acres from LI-CO-NP	MU-V-CO-NP			
	to CS-MU-V-NP.	on the consent agenda.			
		Motion by			
		Commissioner			
		Maxwell, 2nd by			
		Commissioner Azhar,			
		Vote 11-0.			
C14-2023-0013 (501	The Applicant is	09.12.2023: PC	10.19.2023: CS-MU-		
Pedernales)	proposing to rezone	approved on consent	V-CO-NP		
	approximately 1.79	staff recommendation	approved on Mayor		
	acres from CS-MU-	of CS-MU-V-CO-NP.	Pro Tem Ellis'		
	CO-NP to CS-MU-V-	Motion by Vice Chair	motion, Council		
	NP.	Hempel,	Member Pool's		
		seconded by	second on a 10-0		
		Commissioner	vote. Council		
		Azhar, unanimous.	Member Harper-		
<u>G14 0000 0110 (0(15</u>		02.14.2022 M .:	Madison was absent.		
C14-2022-0112 (2615	The Applicant is	03.14.2023: Motion	05.18.2023: CS-MU-		
and 2617 E. 6 <sup>th</sup> St.)	proposing to rezone	to grant Staff's	V-CO-NP		
	approximately 0.71 acres from LI-CO-NP	recommendation of CS-MU-V-CO-NP	approved without		
	to CS-MU-V-NP.		objection.		
	to CS-MU-V-NP.	was approved on the consent agenda on			
		the motion by			
		Commissioner			
		Schneider, seconded			
		by Vice-Chair			
		Hempel on a vote of			
		9-0. Commissioners			
		Flores, Mushtaler,			
		Shieh and			
		Thompson absent.			

# AREA CASE HISTORIES:

# 16 C14-2023-0131 - E5ATX Rezone; District 3 C14-2023-0131

C14-2020-0145 (2700,	The Applicant	03.09.2021: Apvd	06.10.2021:
2716, 2726 E. 5 <sup>th</sup> St.	proposes to rezone 3	CS-MU-V-CO-NP	Affirmed, approved
Zoning)	contiguous lots	w/CO prohibiting	CS-MU-V-CO-NP
	totaling 4.55 acres	campground,	as PC recommended
	from CS-MU-CO-NP	convenience storage,	on all 3 readings.
	to CS-MU-V-CO-NP.	exterminating svcs,	C
		kennels, pawn shop	
		svcs and adultoriented	
		businesses,	
		and establishing the	
		following as	
		conditional: auto	
		washing (of any	
		type) and	
		commercial offstreet	
		parking, as	
		Staff recommended	

<u>RELATED CASES</u>: None

ADDITIONAL STAFF COMMENTS: Comprehensive Planning **Project Name and Proposed Use:** 410 PRESSLER ST. C14-2023-0101, 1.13 acres from LI-CO-NP to LI-PDA-NP. Old West Austin NP. No FLUM. Indoor sports and rec and retail/surface parking to Mixed Use Multistory Building with general office and/or retail on ground floor and multifamily or office on other floors. (Staff assuming mixed use project with residential use). Aug 30, 2023

Yes	Imagine Austin Decision Guidelines				
	Complete Community Measures				
Y	Imagine Austin Growth Concept Map: Located within or adjacent to an Imagine Austin Activity Center,				
	Imagine Austin Activity Corridor, or Imagine Austin Job Center as identified the Growth Concept Map. Names				
	of Activity Centers/Activity Corridors/Job Centers: Abuts 5th Street Activity Corridor				
Y	Mobility and Public Transit: Located within 0.25 miles of public transit stop and/or light rail station.				
Y	Mobility and Bike/Ped Access: Adjoins a public sidewalk, shared path, and/or bike lane.				
Y	Connectivity, Good and Services, Employment: Provides or is located within 0.50 miles to goods and services, and/or employment center.				
	Connectivity and Food Access: Provides or is located within 0.50 miles of a grocery store/farmers market.				
	Connectivity and Education: Located within 0.50 miles from a public school or university.				
Y	Connectivity and Healthy Living: Provides or is located within 0.50 miles from a recreation area, park or walking trail.				
	<b>Connectivity and Health</b> : Provides or is located within 0.50 miles of health facility (ex: hospital, urgent care, doctor's office, drugstore clinic, and/or specialized outpatient care.)				
Y	Housing Choice: Expands the number of units and housing choice that suits a variety of household sizes,				
	incomes, and lifestyle needs of a diverse population (ex: apartments, triplex, granny flat, live/work units, cottage				
	homes, and townhomes) in support of Imagine Austin and the Strategic Housing Blueprint.				
	Housing Affordability: Provides a minimum of 10% of units for workforce housing (80% MFI or less) and/or fee in lieu for affordable housing.				
Y	Mixed use: Provides a mix of residential and non-industrial uses.				
	Culture and Creative Economy: Provides or is located within 0.50 miles of a cultural resource (ex: library, theater, museum, cultural center).				
	Culture and Historic Preservation: Preserves or enhances a historically and/or culturally significant site.				
	Creative Economy: Expands Austin's creative economy (ex: live music venue, art studio, film, digital, theater.)				
	Workforce Development, the Economy and Education: Expands the economic base by creating permanent				
	jobs, especially in industries that are currently not represented in a particular area or that promotes a new				
	technology, and/or promotes educational opportunities and workforce development training.				
	Industrial Land: Preserves or enhances industrial land.				
7	Total Number of "Yes's"				

#### Environmental

1. The site is not located over the Edwards Aquifer Recharge Zone. The site is located in the Ladybird Lake Watershed of the Colorado River Basin, which is classified as an Urban Watershed by Chapter 25-8 of the City's Land Development Code. It is in the Desired Development Zone.

2. Zoning district impervious cover limits apply in the Urban Watershed classification.

3. According to floodplain maps there is no floodplain within or adjacent to the project location.

4. Standard landscaping and tree protection will be required in accordance with LDC 25-2 and 25-8 for all development and/or redevelopment.

5. At this time, site specific information is unavailable regarding vegetation, areas of steep slope, or other environmental features such as bluffs, springs, canyon rimrock, caves, sinkholes, and wetlands.

6. This site is required to provide on-site water quality controls (or payment in lieu of) for all development and/or redevelopment when 8,000 s.f. cumulative is exceeded, and on site control for the two-year storm.

7. At this time, no information has been provided as to whether this property has any preexisting approvals that preempt current water quality or Code requirements.

#### Fire

No comments on rezoning

#### PARD – Planning & Design Review

Parkland dedication will be required for the residential uses proposed by this development, at the time of subdivision or site plan, per City Code § 25-1-601. Whether the requirement shall be met with fees in-lieu or dedicated land will be determined using the criteria in City Code Title 25, Article 14, as amended. Should fees in-lieu be required, those fees shall be used toward park investments in the form of land acquisition and/or park amenities within the surrounding area, per the Parkland Dedication Operating Procedures § 14.3.11 and City Code § 25-1-607 (B)(1) & (2).

If the applicant wishes to discuss parkland dedication requirements in advance of site plan or subdivision applications, please contact this reviewer: scott.grantham@austintexas.gov. At the applicant's request, PARD can provide an early determination of whether fees in-lieu of land will be allowed.

#### Site Plan

SP 1. Site plans will be required for any new development other than single-family or duplex residential.

SP 2. Any development which occurs in an SF-6 or less restrictive zoning district which is located 540feet or less from property in an SF-5 or more restrictive zoning district will be subject to compatibility development regulations.

SP 3. Any new development is subject to Subchapter E. Design Standards and Mixed Use. Additional comments will be made when the site plan is submitted.

SP 4. The proposed zoning area is located within the Holly Neighborhood Plan.

SP 5. This tract is already developed, and the proposed zoning change is a footprint within the existing development.

#### Transportation and Public Works Department – Engineering Review

ATD 1. The Austin Strategic Mobility Plan (ASMP) calls for 84 feet of right-of-way for E 5th Street. It is recommended that 42 feet of right-of-way from the existing centerline should be dedicated for E 5th Street according to the Transportation Plan with the first subdivision or site plan application. [LDC 25-6-51 and 25-6-55].

ATD 2. The Austin Strategic Mobility Plan (ASMP) calls for 58 feet of right-of-way for Santa Rosa Street. It is recommended that 29 feet of right-of-way from the existing centerline should be dedicated for Santa Rosa Street according to the Transportation Plan with the first subdivision or site plan application. [LDC 25-6-51 and 25-6-55].

#### EXISTING STREET CHARACTERISTICS:

Name	ASMP Classification	ASMP Required ROW	Existing ROW	Existing Pavement	Sidewalks	Bicycle Route	Capital Metro (within ¼ mile)
E 5 <sup>th</sup> Street	Level 2	84'	58'	42'	Yes	Yes	Yes
Santa Rosa Street	Level 1	58'	50'	29'	Yes	No	Yes

<u>TIA</u>: A TIA is not required for rezoning. The traffic generated by the proposal does not exceed the threshold established in the Land Development Code.

#### Austin Water Utility

AW1. No comments on zoning change.

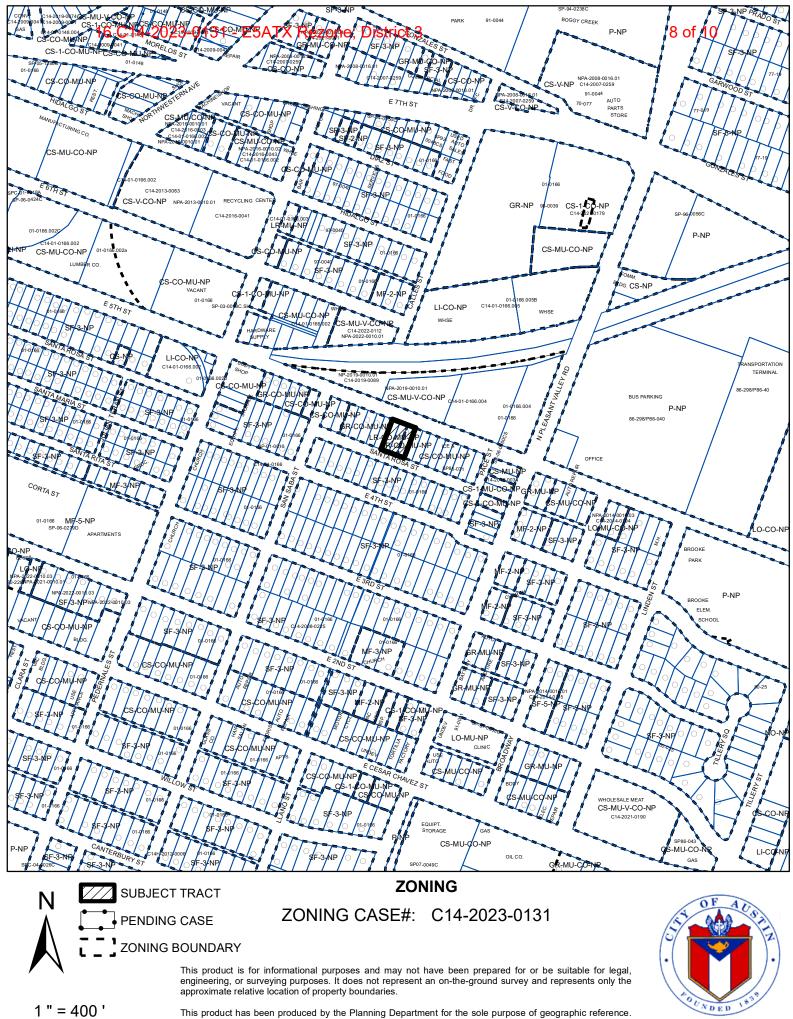
FYI: The landowner intends to serve the site with City of Austin water and wastewater utilities. The landowner, at own expense, will be responsible for providing any water and wastewater utility improvements, offsite main extensions, utility relocations and or abandonments required by the land use. The water and wastewater utility plan must be reviewed and approved by Austin Water for compliance with City criteria and suitability for operation and maintenance.

Based on current public infrastructure configurations, it appears that service extension requests (SER) will be required to provide adequate service to this lot. For more information pertaining to the Service Extension Request process and submittal requirements contact the Austin Water SER team at ser@austintexas.gov.

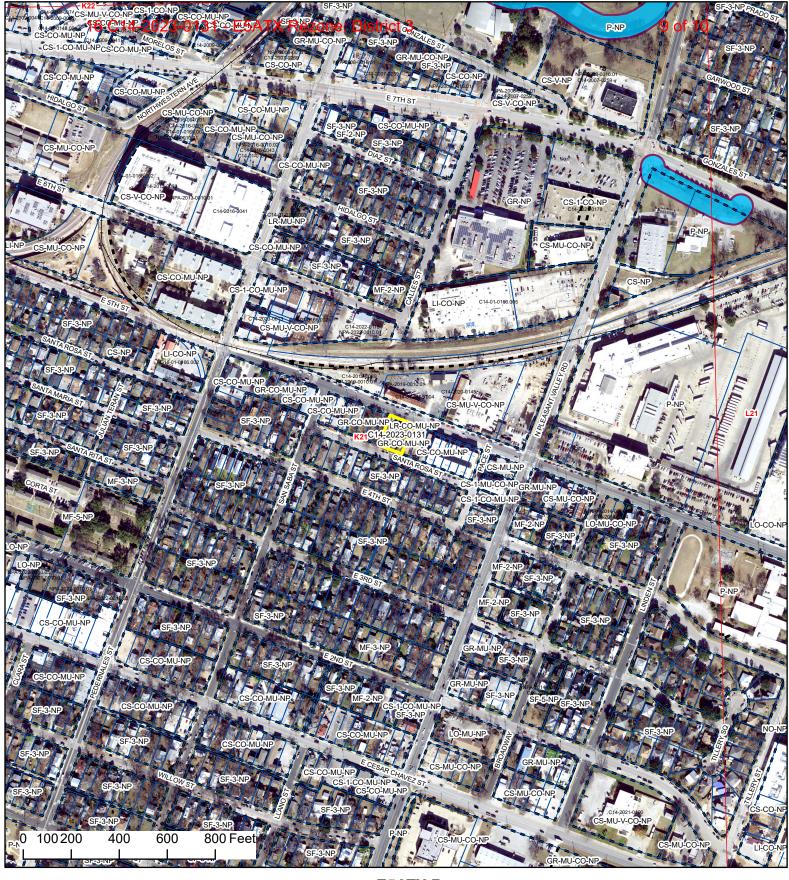
All new development within the proposed project will be subject to City Code Chapter 25-9 and any future amendments relating to reclaimed water connections, water benchmarking, and mandatory onsite water reuse.

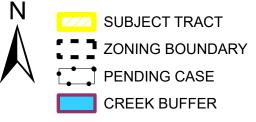
All water and wastewater construction must be inspected by the City of Austin. The landowner must pay the City inspection fee with the utility construction. The landowner must pay the tap and impact fee once the landowner makes an application for a City of Austin water and wastewater utility tap permit.

INDEX OF EXHIBITS AND ATTACHMENTS TO FOLLOW: A. Zoning Map B. Aerial Map C. Applicant's Summary Letter



No warranty is made by the City of Austin regarding specific accuracy or completeness.





# E5ATX Rezone

ZONING CASE#: LOCATION: SUBJECT AREA: GRID: MANAGER: C14-2023-0131 2613-2619 E 5th St 0.31 Acres K21 Jonathan Tomko



This product has been produced by the Planning Department for the sole purpose of geographic reference. No warranty is made by the City of Austin regarding specific accuracy or completeness.

Created: 12/12/2023

16 C14-2023-0131 - E5ATX Rezone; District 3



Thrower Design

October 9, 2023

Mrs. Lauren Middleton-Pratt Director, Planning Department City of Austin 1000 E 11<sup>th</sup> Street Austin, TX 78702 Via Electronic Delivery

Re: Rezoning Application – E5ATX Rezone – 2613 & 2619 E 5th Street

Dear Mrs. Middleton-Prat:

On behalf of the Owner(s) of the property referenced above, we respectfully submit the enclosed rezoning application. The subject lands are legally platted as Lots 20, 22-23 OLT 12 DIV O PACE D C ADDN., comprised of 13,591.5 square feet. The lands are in the Holly Neighborhood Planning Area and within Council District 3, represented by Council Member Jose Velasquez.

The Future Land Use Map (FLUM) of the Holly Neighborhood Plan designates the properties for *Mixed Use* and the properties are zoned "LR-CO-MU-NP" and "GR-CO-MU-NP". The Neighborhood Plan does not specifically call out either property for specific conditions, other than that an existing legal lot with single-family use is allowed reduced site development requirements. The request of this rezoning application to change the zoning of the subject tracts to CS-MU-NP to allow for a mixed-use development, allowing for the possibility of commercial uses on the ground floor and residential uses on upper floors. The property is currently used for residential uses of single-family and multifamily in buildings that are dilapidated. The Plaza Saltillo Imagine Austin Neighborhood Center is about 500 feet to the west and north and there are existing CapMetro bus service and stops, less than 500 feet to the east.

The CS-MU-NP zoning district will allow <u>up to</u> 16 x efficiency units,  $13 \times 1$ -BR units, or  $11 \times 2$ -BR units. However, the unit mix and numbers are undetermined at this time.

We respectfully request support for the requests made. Please contact our office should you have need for additional information. Thank you for your time and attention to this application.

Kind regards,

Victoria Haase www.throwerdesign.com 512-998-5900 Cell 512-476-4456 Office