

ORDINANCE NO. 20240516-003

AN ORDINANCE REZONING AND CHANGING THE ZONING MAP TO ADD EQUITABLE TRANSIT-ORIENTED DEVELOPMENT (ETOD) COMBINING DISTRICT AND DENSITY BONUS ETOD (DBETOD) COMBINING DISTRICT TO THE BASE ZONING DISTRICT FOR PROPERTY WITHIN A CERTAIN DISTANCE ALONG NORTH LAMAR BOULEVARD, GUADALUPE STREET, SOUTH CONGRESS AVENUE, AND LOCATED SOUTH OF U.S. HWY 183 AND NORTH OF LIGHTSEY ROAD/WOODWARD STREET.

BE IT ORDAINED BY THE CITY COUNCIL OF THE CITY OF AUSTIN:

PART 1. The zoning map established by Section 25-2-191 of the City Code is amended to add equitable transit-oriented development (ETOD) combining district and density bonus ETOD (DBETOD) combining district to the base districts as indicated in the Zoning Table on the property described in Case No. C20-2023-004, on file at the Planning Department, as follows:

Approximately 850 acres of land in the City of Austin, Travis County, Texas, being all of the property generally identified in the maps attached as **Exhibit “A-1”** through **Exhibit “A-13”** incorporated into this ordinance (the "Identified Properties")

And locally known as the addresses or descriptions provided in the list attached as **Exhibit “B”**. In the event of a conflict between Exhibits “A-1” through “A-13” and Exhibit “B”, Exhibits “A-1” through “A-13” control.

“Subdistrict 1 (120 FEET)” or “Subdistrict 2 (90 FEET)” shown on Exhibits “A-1” through “A-13” reflect the maximum building height an Identified Property can achieve when developing using DBETOD density bonus program.

Zoning Table:

From Existing Zoning	To Include ETOD-DBETOD Zoning
CBD	CBD-ETOD-DBETOD
CBD-CURE	CBD-CURE-ETOD-DBETOD
CBD-H	CBD-H-ETOD-DBETOD
CS	CS-ETOD-DBETOD
CS-1	CS-1-ETOD-DBETOD
CS-1-CO-NP	CS-1-CO-ETOD-DBETOD-NP
CS-1-H-NCCD-NP	CS-1-H-NCCD-ETOD-DBETOD-NP
CS-1-MU-CO-NP	CS-1-MU-CO-ETOD-DBETOD-NP

CS-1-MU-NCCD-NP	CS-1-MU-NCCD-ETOD-DBETOD-NP
CS-1-MU-V-CO-NP	CS-1-MU-V-CO-ETOD-DBETOD-NP
CS-1-MU-V-NCCD-NP	CS-1-MU-V-NCCD-ETOD-DBETOD-NP
CS-1-MU-V-NP	CS-1-MU-V-ETOD-DBETOD-NP
CS-1-NCCD-NP	CS-1- NCCD-ETOD-DBETOD- -NP
CS-1-NP	CS-1-ETOD-DBETOD-NP
CS-1-V	CS-1-V-ETOD-DBETOD
CS-1-V-CO-NCCD-NP	CS-1-V-CO-NCCD-ETOD-DBETOD-NP
CS-1-V-CO-NP	CS-1-V-CO-ETOD-DBETOD-NP
CS-1-V-H-CO-NCCD-NP	CS-1-V-H-CO-NCCD-ETOD-DBETOD-NP
CS-1-V-MU-CO-NP	CS-1-V-MU-CO-ETOD-DBETOD-NP
CS-1-V-NCCD-NP	CS-1-V-NCCD-ETOD-DBETOD-NP
CS-1-V-NP	CS-1-V-ETOD-DBETOD-NP
CS-CO	CS-CO-ETOD-DBETOD
CS-CO-NCCD-NP	CS-CO-NCCD-ETOD-DBETOD-NP
CS-CO-NP	CS-CO-ETOD-DBETOD-NP
CS-CO-V-NP	CS-CO-V-ETOD-DBETOD-NP
CS-H-CO-NP	CS-H-CO-ETOD-DBETOD-NP
CS-HD-NCCD-NP	CS-HD-NCCD-ETOD-DBETOD-NP
CS-H-HD-NCCD-NP	CS-H-HD-NCCD-ETOD-DBETOD-NP
CS-MU-CO	CS-MU-CO-ETOD-DBETOD
CS-MU-CO-NP	CS-MU-CO-ETOD-DBETOD-NP
CS-MU-H-CO-NP	CS-MU-H-CO-ETOD-DBETOD-NP
CS-MU-NCCD-NP	CS-MU-NCCD-ETOD-DBETOD-NP
CS-MU-NP	CS-MU-ETOD-DBETOD-NP
CS-MU-V-CO-NP	CS-MU-V-CO-ETOD-DBETOD-NP
CS-MU-V-NCCD-NP	CS-MU-V-NCCD-ETOD-DBETOD-NP
CS-MU-V-NP	CS-MU-V-ETOD-DBETOD-NP
CS-NCCD-NP	CS-NCCD-ETOD-DBETOD-NP
CS-NP	CS-ETOD-DBETOD-NP
CS-V	CS-V-ETOD-DBETOD
CS-V-CO-NP	CS-V-CO-ETOD-DBETOD-NP
CS-V-NCCD-NP	CS-V-NCCD-ETOD-DBETOD-NP
CS-V-NP	CS-V-ETOD-DBETOD-NP
DMU	DMU-ETOD-DBETOD
DMU-CO	DMU-CO-ETOD-DBETOD
DMU-H	DMU-H-ETOD-DBETOD
DMU-H-CO	DMU-H-CO-ETOD-DBETOD

GO	GO-ETOD-DBETOD
GO-CO-NP	GO-CO-ETOD-DBETOD-NP
GO-H	GO-H-ETOD-DBETOD
GO-H-NCCD-NP	GO-H-NCCD-ETOD-DBETOD-NP
GO-MU	GO-MU-ETOD-DBETOD
GO-MU-CO	GO-MU-CO-ETOD-DBETOD
GO-MU-CO-NP	GO-MU-CO-ETOD-DBETOD-NP
GO-MU-H	GO-MU-H-ETOD-DBETOD
GO-MU-H-CO	GO-MU-H-CO-ETOD-DBETOD
GO-MU-NP	GO-MU-ETOD-DBETOD-NP
GO-MU-V-NP	GO-MU-V-ETOD-DBETOD-NP
GO-NCCD-NP	GO-NCCD-ETOD-DBETOD-NP
GO-NP	GO-ETOD-DBETOD-NP
GO-V	GO-V-ETOD-DBETOD
GO-V-CO	GO-V-CO-ETOD-DBETOD
GO-V-NP	GO-V-ETOD-DBETOD-NP
GR	GR-ETOD-DBETOD
GR-CO	GR-CO-ETOD-DBETOD
GR-CO-NP	GR-CO-ETOD-DBETOD-NP
GR-HD-H-NCCD-NP	GR-HD-H-NCCD-ETOD-DBETOD-NP
GR-HD-NCCD-NP	GR-HD-NCCD-ETOD-DBETOD-NP

GR-MU-CO-NP	GR-MU-CO-ETOD-DBETOD-NP
GR-MU-NP	GR-MU-ETOD-DBETOD-NP
GR-MU-V-CO-NCCD-NP	GR-MU-V-CO-NCCD-ETOD-DBETOD-NP
GR-MU-V-CO-NP	GR-MU-V-CO-ETOD-DBETOD-NP
GR-MU-V-NP	GR-MU-V-ETOD-DBETOD-NP
GR-NCCD-NP	GR-NCCD-ETOD-DBETOD-NP
GR-NP	GR-ETOD-DBETOD-NP
GR-V	GR-V-ETOD-DBETOD
GR-V-CO-NCCD-NP	GR-V-CO-NCCD-ETOD-DBETOD-NP
GR-V-CO-NP	GR-V-CO-ETOD-DBETOD-NP
GR-V-NP	GR-V-ETOD-DBETOD-NP
LI-CO-NP	LI-CO-ETOD-DBETOD-NP
LO	LO-ETOD-DBETOD
LO-CO	LO-CO-ETOD-DBETOD
LO-CO-NP	LO-CO-ETOD-DBETOD-NP
LO-H	LO-H-ETOD-DBETOD
LO-HD-NCCD-NP	LO-HD-NCCD-ETOD-DBETOD-NP

LO-H-HD-NCCD-NP	LO-H-HD-NCCD-ETOD-DBETOD-NP
LO-H-NCCD-NP	LO-H-NCCD-ETOD-DBETOD-NP
LO-H-NP	LO-H-ETOD-DBETOD-NP
LO-MU	LO-MU-ETOD-DBETOD
LO-MU-CO	LO-MU-CO-ETOD-DBETOD
LO-MU-CO-NP	LO-MU-CO-ETOD-DBETOD-NP
LO-MU-NP	LO-MU-ETOD-DBETOD-NP
LO-MU-V-NP	LO-MU-V-ETOD-DBETOD-NP
LO-NCCD-NP	LO-NCCD-ETOD-DBETOD-NP
LO-NP	LO-ETOD-DBETOD-NP
LO-V	LO-V-ETOD-DBETOD
LO-V-CO	LO-V-CO-ETOD-DBETOD
LO-V-HD-NCCD-NP	LO-V-HD-NCCD-ETOD-DBETOD-NP
LO-V-NCCD-NP	LO-V-NCCD-ETOD-DBETOD-NP
LO-V-NP	LO-V-ETOD-DBETOD-NP
LR	LR-ETOD-DBETOD
LR-CO	LR-CO-ETOD-DBETOD
LR-CO-NP	LR-CO-ETOD-DBETOD-NP
LR-H	LR-H-ETOD-DBETOD
LR-H-CO-NP	LR-H-CO-ETOD-DBETOD-NP
LR-HD-NCCD-NP	LR-HD-NCCD-ETOD-DBETOD-NP
LR-MU-CO	LR-MU-CO-ETOD-DBETOD
LR-MU-CO-NP	LR-MU-CO-ETOD-DBETOD-NP
LR-MU-H-CO	LR-MU-H-CO-ETOD-DBETOD
LR-MU-HD-NCCD-NP	LR-MU-HD-NCCD-ETOD-DBETOD-NP
LR-MU-NP	LR-MU-ETOD-DBETOD-NP
LR-MU-V-HD-NCCD-NP	LR-MU-V-HD-NCCD-ETOD-DBETOD-NP
LR-NCCD-NP	LR-NCCD-ETOD-DBETOD-NP
LR-NP	LR-ETOD-DBETOD-NP
LR-V	LR-V-ETOD-DBETOD
LR-V-CO-NP	LR-V-CO-ETOD-DBETOD-NP
MF-1-CO-NP	MF-1-CO-ETOD-DBETOD-NP
MF-1-H-NCCD-NP	MF-1-H-NCCD-ETOD-DBETOD-NP
MF-1-NCCD	MF-1-NCCD-ETOD-DBETOD
MF-1-NCCD-NP	MF-1-NCCD-ETOD-DBETOD-NP
MF-1-NP	MF-1-ETOD-DBETOD-NP
MF-2	MF-2-ETOD-DBETOD
MF-2-CO-NP	MF-2-CO-ETOD-DBETOD-NP
MF-2-HD-NCCD-NP	MF-2-HD-NCCD-ETOD-DBETOD-NP

MF-2-H-HD-NCCD-NP	MF-2-H-HD-NCCD-ETOD-DBETOD-NP
MF-2-H-NCCD-NP	MF-2-H-NCCD-ETOD-DBETOD-NP
MF-2-NCCD-NP	MF-2-NCCD-ETOD-DBETOD-NP
MF-2-NP	MF-2-ETOD-DBETOD-NP
MF-3	MF-3-ETOD-DBETOD
MF-3-CO-NP	MF-3-CO-ETOD-DBETOD-NP
MF-3-HD-NCCD-NP	MF-3-HD-NCCD-ETOD-DBETOD-NP
MF-3-H-NCCD-NP	MF-3-H-NCCD-ETOD-DBETOD-NP
MF-3-NCCD-NP	MF-3-NCCD-ETOD-DBETOD-NP
MF-3-NP	MF-3-ETOD-DBETOD-NP
MF-4	MF-4-ETOD-DBETOD
MF-4-CO-NP	MF-4-CO-ETOD-DBETOD-NP
MF-4-H	MF-4-H-ETOD-DBETOD
MF-4-HD-NCCD-NP	MF-4-HD-NCCD-ETOD-DBETOD-NP
MF-4-H-NCCD-NP	MF-4-H-NCCD-ETOD-DBETOD-NP
MF-4-NCCD-NP	MF-4-NCCD-ETOD-DBETOD-NP
MF-4-NP	MF-4-ETOD-DBETOD-NP
MF-5	MF-5-ETOD-DBETOD
MF-5-H	MF-5-H-ETOD-DBETOD
MF-5-NCCD-NP	MF-5-NCCD-ETOD-DBETOD-NP
MF-5-NP	MF-5-ETOD-DBETOD-NP
MF-6-CO	MF-6-CO-ETOD-DBETOD
MF-6-CO-NP	MF-6-CO-ETOD-DBETOD-NP
MF-6-NCCD-NP	MF-6-NCCD-ETOD-DBETOD-NP
NO-H-CO	NO-H-CO-ETOD-DBETOD
NO-H-HD-NCCD-NP	NO-H-HD-NCCD-ETOD-DBETOD-NP
NO-H-NCCD-NP	NO-H-NCCD-ETOD-DBETOD-NP
NO-MU	NO-MU-ETOD-DBETOD
NO-MU-CO-NP	NO-MU-CO-ETOD-DBETOD-NP
NO-MU-NP	NO-MU-ETOD-DBETOD-NP
NO-MU-V-NP	NO-MU-V-ETOD-DBETOD-NP
NO-NCCD-NP	NO-NCCD-ETOD-DBETOD-NP
NO-NP	NO-ETOD-DBETOD-NP
NO-V-NCCD-NP	NO-V-NCCD-ETOD-DBETOD-NP

PART 2. The subdistricts identified in this ordinance and referenced in Subsection (G) of Section 25-2-654 (*Density Bonus ETOD (DBETOD) Combining District Regulations*) of City Code are based on the following parameters: designate properties within 0.25 mile

of the Project Connect Austin Light Rail Phase 1 and Priority Extensions as Subdistrict 1 and designate the remaining properties within a 0.5 mile of Project Connect Austin Light Rail Phase 1 and Priority Extensions as Subdistrict 2.

PART 3. Except as specifically modified by this ordinance, the Identified Properties remain subject to the ordinance establishing zoning, including combining districts and vertical mixed-use building, on the respective property.


PART 4. Except as specifically modified by this ordinance, the Identified Properties located within a neighborhood plan area are subject to the ordinance that establishes zoning for the respective neighborhood plan.


PART 5. A use that is prohibited under Section 25-2-653 (*Equitable Transit-Oriented Development (ETOD) Combining District Regulations*) may continue in the same manner until (1) the city council specifically requires by ordinance the immediate discontinuation of the use; or (2) the use is 'discontinued' as defined by City Code for 180 consecutive days.


PART 6. This ordinance takes effect on July 15, 2024.

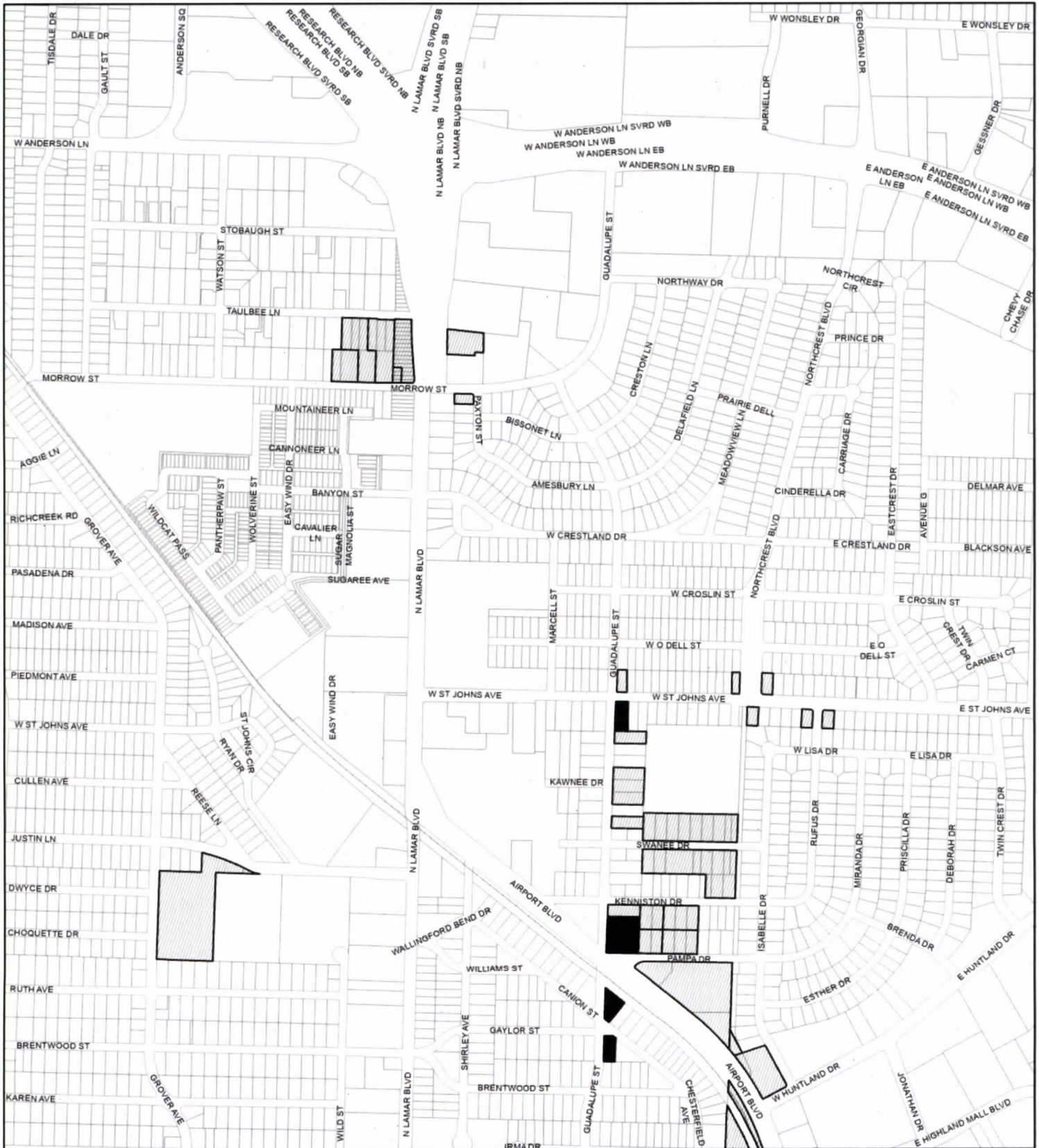
PASSED AND APPROVED



_____, May 16, 2024

§
§
§ 
Kirk Watson
Mayor


APPROVED: 
Anne L. Morgan
City Attorney

ATTEST: 
Myrna Rios
City Clerk



 SUBDISTRICT 1 (120 FEET) CODE AMENDMENT AND REZONING
 SUBDISTRICT 2 (90 FEET) CASE#: C20-2023-004



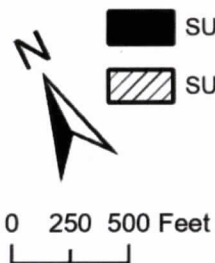
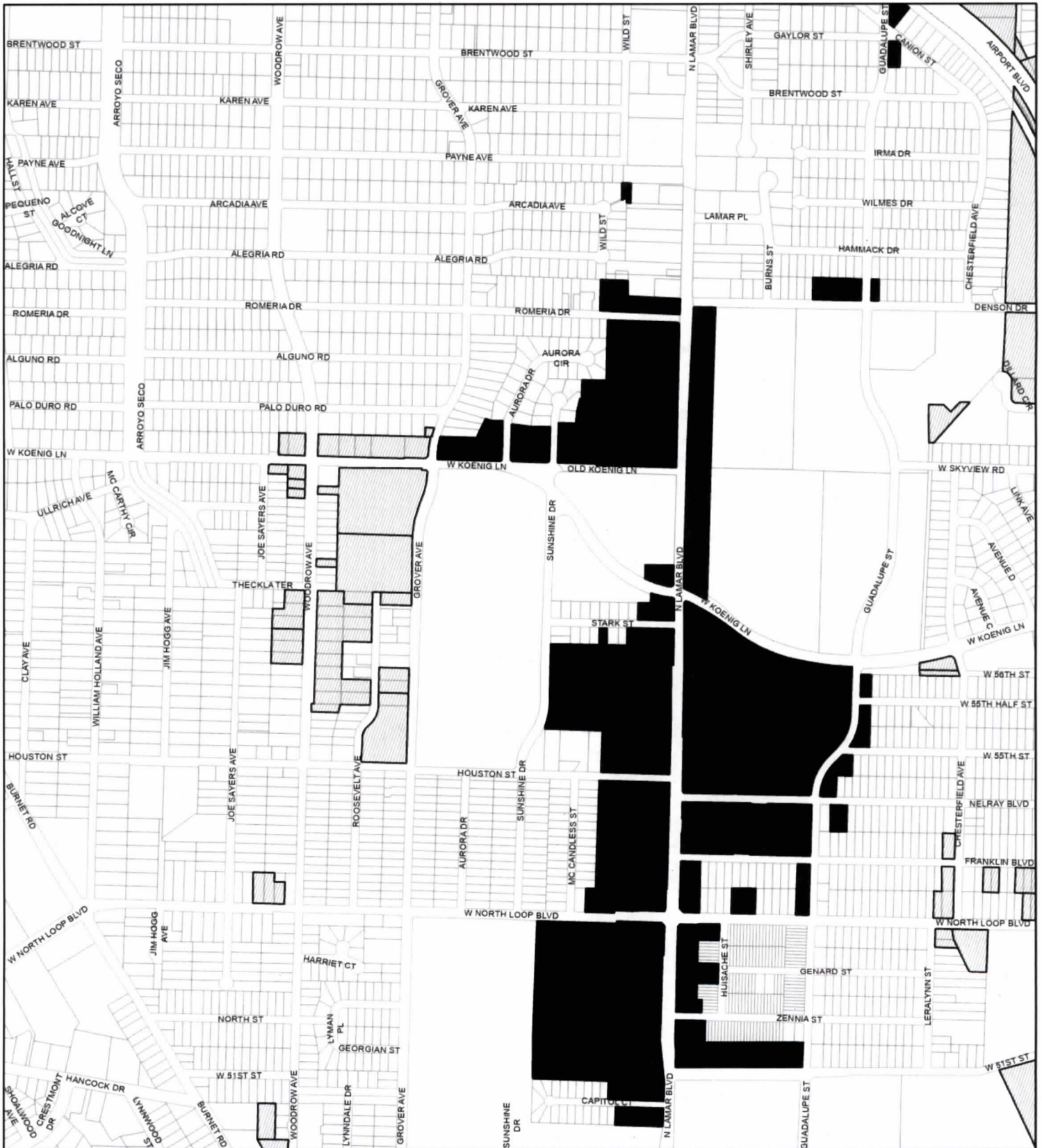
0 250 500 Feet


This product is for informational purposes and may not have been prepared for or be suitable for legal, engineering, or surveying purposes. It does not represent an on-the-ground survey and represents only the approximate relative location of property boundaries.

This product has been produced by the Planning Department for the sole purpose of geographic reference. No warranty is made by the City of Austin regarding specific accuracy or completeness.



Created: 5/20/2024



SUBDISTRICT 1 (120 FEET) CODE AMENDMENT AND REZONING
SUBDISTRICT 2 (90 FEET)
CASE#: C20-2023-004

This product is for informational purposes and may not have been prepared for or be suitable for legal, engineering, or surveying purposes. It does not represent an on-the-ground survey and represents only the approximate relative location of property boundaries.

This product has been produced by the Planning Department for the sole purpose of geographic reference. No warranty is made by the City of Austin regarding specific accuracy or completeness.



Created: 5/20/2024



0 250 500 Feet



SUBDISTRICT 1 (120 FEET)

SUBDISTRICT 2 (90 FEET)

CODE AMENDMENT AND REZONING

CASE#: C20-2023-004

This product is for informational purposes and may not have been prepared for or be suitable for legal, engineering, or surveying purposes. It does not represent an on-the-ground survey and represents only the approximate relative location of property boundaries.

This product has been produced by the Planning Department for the sole purpose of geographic reference. No warranty is made by the City of Austin regarding specific accuracy or completeness.



Created: 5/20/2024



0 250 500 Feet

SUBDISTRICT 1 (120 FEET)

SUBDISTRICT 2 (90 FEET)

CODE AMENDMENT AND REZONING

CASE#: C20-2023-004



This product is for informational purposes and may not have been prepared for or be suitable for legal, engineering, or surveying purposes. It does not represent an on-the-ground survey and represents only the approximate relative location of property boundaries.

This product has been produced by the Planning Department for the sole purpose of geographic reference. No warranty is made by the City of Austin regarding specific accuracy or completeness.



Created: 5/20/2024

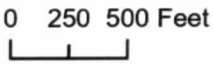


 SUBDISTRICT 1 (120 FEET) CODE AMENDMENT AND REZONING
 SUBDISTRICT 2 (90 FEET) CASE#: C20-2023-004

This product has been produced by the Planning Department for the sole purpose of geographic reference. No warranty is made by the City of Austin regarding specific accuracy or completeness.



Created: 5/20/2024



This product has been produced by the Planning Department for the sole purpose of geographic reference. No warranty is made by the City of Austin regarding specific accuracy or completeness.



Created: 5/20/2024







SUBDISTRICT 1 (120 FEET) CODE AMENDMENT AND REZONING



SUBDISTRICT 2 (90 FEET)

CASE#: C20-2023-004



0 250 500 Feet

This product is for informational purposes and may not have been prepared for or be suitable for legal, engineering, or surveying purposes. It does not represent an on-the-ground survey and represents only the approximate relative location of property boundaries.

This product has been produced by the Planning Department for the sole purpose of geographic reference. No warranty is made by the City of Austin regarding specific accuracy or completeness.



Created: 5/20/2024

 SUBDISTRICT 2 (90 FEET)

This product has been produced by the Planning Department for the sole purpose of geographic reference. No warranty is made by the City of Austin regarding specific accuracy or completeness.



Created: 5/20/2024





This product is for informational purposes and may not have been prepared for or be suitable for legal, engineering, or surveying purposes. It does not represent an on-the-ground survey and represents only the approximate relative location of property boundaries.

This product has been produced by the Planning Department for the sole purpose of geographic reference. No warranty is made by the City of Austin regarding specific accuracy or completeness.



Created: 5/20/2024



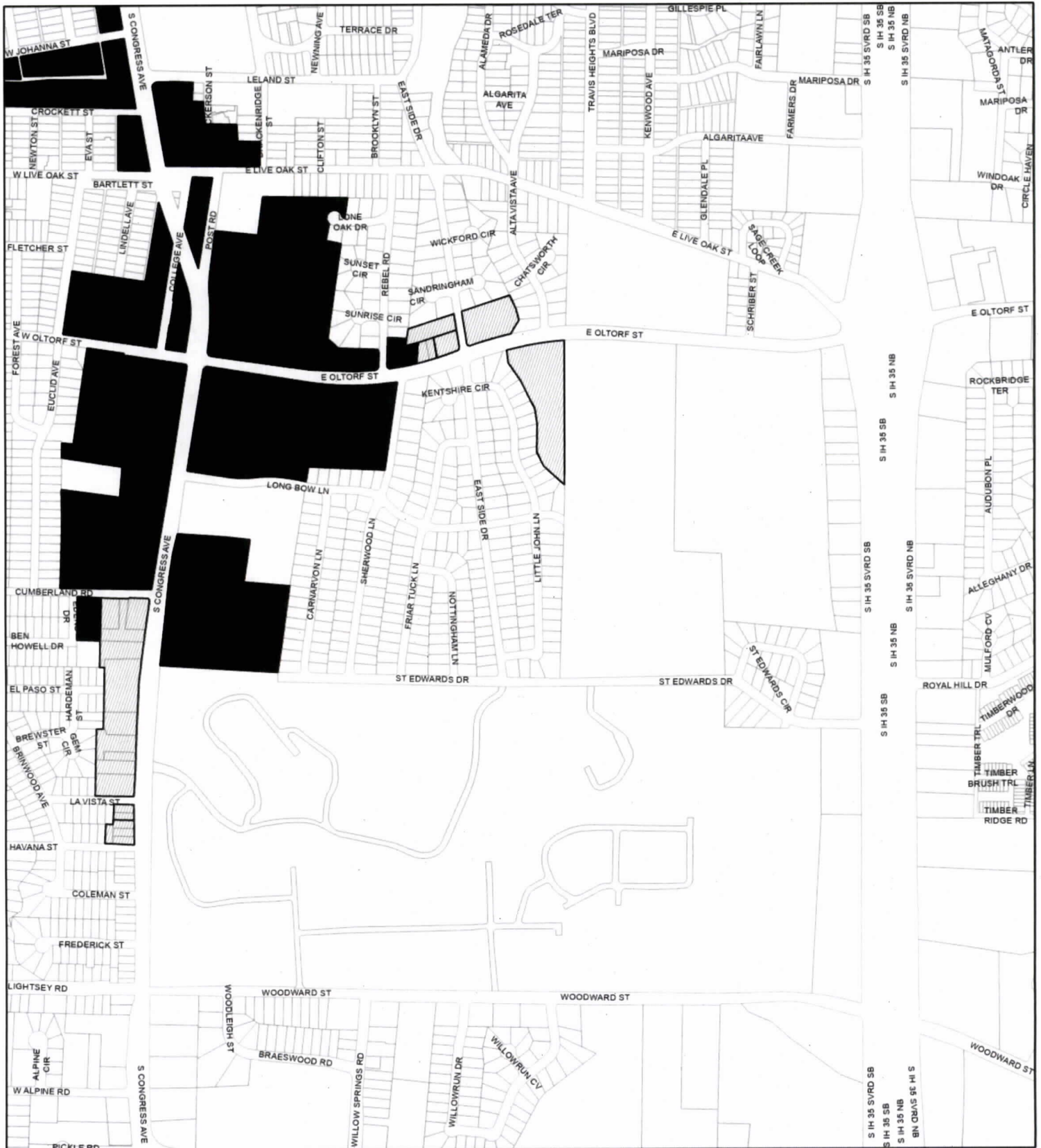
 SUBDISTRICT 1 (120 FEET) CODE AMENDMENT AND REZONING
 SUBDISTRICT 2 (90 FEET) CASE#: C20-2023-004

This product is for informational purposes and may not have been prepared for or be suitable for legal, engineering, or surveying purposes. It does not represent an on-the-ground survey and represents only the approximate relative location of property boundaries.

This product has been produced by the Planning Department for the sole purpose of geographic reference. No warranty is made by the City of Austin regarding specific accuracy or completeness.



Created: 5/20/2024



0 250 500 Feet

SUBDISTRICT 1 (120 FEET) CODE AMENDMENT AND REZONING
SUBDISTRICT 2 (90 FEET)
CASE#: C20-2023-004

This product is for informational purposes and may not have been prepared for or be suitable for legal, engineering, or surveying purposes. It does not represent an on-the-ground survey and represents only the approximate relative location of property boundaries.

This product has been produced by the Planning Department for the sole purpose of geographic reference. No warranty is made by the City of Austin regarding specific accuracy or completeness.



Created: 5/20/2024

EXHIBIT "B"

600 W 10TH ST
603 1/2 W 10TH ST
605 W 10TH ST
607 W 10TH ST
609 W 10TH ST
702 W 10TH ST
703 W 10TH ST
703 1/2 W 10TH ST
707 W 10TH ST
708 W 10TH ST
805 W 10TH ST
806 W 10TH ST
808 W 10TH ST
810 W 10TH ST
812 W 10TH ST
814 W 10TH ST
816 W 10TH ST
818 W 10TH ST
820 W 10TH ST
822 W 10TH ST
900 W 10TH ST
510 W 11TH ST
601 W 11TH ST
602 W 11TH ST
604 W 11TH ST
606 W 11TH ST
701 W 11TH ST
703 W 11TH ST
705 W 11TH ST
705 1/2 W 11TH ST
806 W 11TH ST
808 W 11TH ST
810 W 11TH ST
812 W 11TH ST
813 W 11TH ST
815 W 11TH ST
817 W 11TH ST
819 W 11TH ST
819 1/2 W 11TH ST
821 W 11TH ST
823 W 11TH ST
823 1/2 W 11TH ST
501 W 12TH ST
501 1/2 W 12TH ST
502 W 12TH ST
504 W 12TH ST
505 W 12TH ST
506 W 12TH ST
508 W 12TH ST
509 W 12TH ST
603 W 12TH ST
604 W 12TH ST

605 W 12TH ST
606 W 12TH ST
608 W 12TH ST
801 W 12TH ST
807 W 12TH ST
809 W 12TH ST
900 W 12TH ST
903 W 12TH ST
904 W 12TH ST
905 W 12TH ST
907 W 12TH ST
908 W 12TH ST
915 W 12TH ST
916 W 12TH ST
917 W 12TH ST
918 W 12TH ST
919 W 12TH ST
922 W 12TH ST
927 W 12TH ST
1002 W 12TH ST
406 W 13TH ST
406 1/2 W 13TH ST
500 W 13TH ST
501 W 13TH ST
502 W 13TH ST
504 W 13TH ST
505 W 13TH ST
508 W 13TH ST
600 W 13TH ST
602 W 13TH ST
603 W 13TH ST
604 W 13TH ST
605 W 13TH ST
405 W 14TH ST
408 W 14TH ST
409 W 14TH ST
412 W 14TH ST
502 W 14TH ST
503 W 14TH ST
504 W 14TH ST
505 W 14TH ST
506 W 14TH ST
507 W 14TH ST
508 W 14TH ST
509 W 14TH ST
601 W 14TH ST
603 W 14TH ST
604 W 14TH ST
605 W 14TH ST
607 W 14TH ST
611 W 14TH ST
707 W 14TH ST

709 W 14TH ST
710 W 14TH ST
711 W 14TH ST
712 W 14TH ST
713 W 14TH ST
601 1/2 W 15TH ST
604 W 15TH ST
605 W 15TH ST
606 W 15TH ST
611 W 15TH ST
700 W 15TH ST
824 1/2 W 15TH ST
712 W 16TH ST
801 W 17TH ST
806 W 17TH ST
609 W 18TH ST
701 1/2 W 18TH ST
701 W 18TH ST
707 W 18TH ST
614 S 1ST ST
620 S 1ST ST
700 S 1ST ST
708 S 1ST ST
800 S 1ST ST
801 1/2 S 1ST ST
801 S 1ST ST
802 S 1ST ST
805 1/2 S 1ST ST
900 1/2 S 1ST ST
900 S 1ST ST
902 1/2 S 1ST ST
908 S 1ST ST
910 1/2 S 1ST ST
910 S 1ST ST
1000 1/2 S 1ST ST
1000 S 1ST ST
1002 S 1ST ST
1004 S 1ST ST
1006 S 1ST ST
1100 S 1ST ST
1104 S 1ST ST
1106 S 1ST ST
1108 S 1ST ST
1110 S 1ST ST
1112 S 1ST ST
1114 S 1ST ST
1200 S 1ST ST
1207 S 1ST ST
1209 S 1ST ST
1214 S 1ST ST
1301 S 1ST ST
1302 S 1ST ST

1302 1/2 S 1ST ST
1306 S 1ST ST
1310 S 1ST ST
1311 S 1ST ST
1400 S 1ST ST
1406 S 1ST ST
1408 S 1ST ST
1410 S 1ST ST
1413 S 1ST ST
1413 1/2 S 1ST ST
1415 S 1ST ST
1417 S 1ST ST
1500 S 1ST ST
1501 S 1ST ST
1502 S 1ST ST
1503 S 1ST ST
1506 S 1ST ST
1600 S 1ST ST
1601 S 1ST ST
1605 S 1ST ST
1609 S 1ST ST
1611 S 1ST ST
1613 S 1ST ST
1615 S 1ST ST
1617 S 1ST ST
1617 1/2 S 1ST ST
1619 S 1ST ST
1628 S 1ST ST
1632 S 1ST ST
1636 S 1ST ST
1700 S 1ST ST
1701 S 1ST ST
1703 S 1ST ST
1708 S 1ST ST
1711 S 1ST ST
1713 S 1ST ST
1715 S 1ST ST
1718 S 1ST ST
1720 S 1ST ST
1800 S 1ST ST
1801 S 1ST ST
1803 S 1ST ST
1804 S 1ST ST
1805 S 1ST ST
1807 S 1ST ST
1809 S 1ST ST
1811 S 1ST ST
1816 S 1ST ST
1900 S 1ST ST
1901 S 1ST ST
1902 S 1ST ST
1902 1/2 S 1ST ST
1903 S 1ST ST

1905 S 1ST ST
1906 S 1ST ST
1919 S 1ST ST
1924 S 1ST ST
2000 1/2 S 1ST ST
2001 1/2 S 1ST ST
2001 S 1ST ST
2003 S 1ST ST
2004 S 1ST ST
2005 S 1ST ST
2006 S 1ST ST
2007 S 1ST ST
2007 1/2 S 1ST ST
2008 S 1ST ST
2009 S 1ST ST
2101 S 1ST ST
2104 S 1ST ST
2201 S 1ST ST
2207 1/2 S 1ST ST
2209 S 1ST ST
2210 S 1ST ST
2210 1/2 S 1ST ST
2212 S 1ST ST
2213 1/2 S 1ST ST
2213 S 1ST ST
2214 S 1ST ST
2215 S 1ST ST
2216 S 1ST ST
2217 S 1ST ST
2300 S 1ST ST
2301 S 1ST ST
2303 S 1ST ST
2304 S 1ST ST
2305 S 1ST ST
2306 S 1ST ST
2307 1/2 S 1ST ST
2310 S 1ST ST
2312 S 1ST ST
2313 S 1ST ST
2314 1/2 S 1ST ST
2316 S 1ST ST
2316 1/2 S 1ST ST
2318 S 1ST ST
2400 S 1ST ST
2400 1/2 S 1ST ST
2406 S 1ST ST
2407 S 1ST ST
2408 S 1ST ST
2414 S 1ST ST
2414 1/2 S 1ST ST
2420 S 1ST ST
2424 S 1ST ST
2428 S 1ST ST

2432 S 1ST ST
2436 S 1ST ST
2444 S 1ST ST
2448 S 1ST ST
2510 S 1ST ST
2510 1/2 S 1ST ST
2516 S 1ST ST
2600 S 1ST ST
2600 1/2 S 1ST ST
2602 S 1ST ST
2604 S 1ST ST
2606 S 1ST ST
2607 S 1ST ST
2608 S 1ST ST
2610 S 1ST ST
2612 S 1ST ST
2613 S 1ST ST
2617 S 1ST ST
2617 1/2 S 1ST ST
2707 S 1ST ST
101 E 21ST ST
105 E 21ST ST
1001 W 22ND ST
1005 W 22ND ST
1007 W 22ND ST
1101 W 22ND ST
1103 W 22ND ST
1010 W 23RD ST
1011 W 23RD ST
1013 W 23RD ST
302 W 24TH ST
1023 W 24TH ST
206 E 26TH HALF ST
209 E 26TH HALF ST
211 E 26TH HALF ST
301 E 26TH HALF ST
302 E 26TH HALF ST
302 1/2 E 26TH HALF ST
100 E 27TH ST
102 1/2 E 27TH ST
102 E 27TH ST
106 E 27TH ST
107 E 27TH ST
100 W 27TH ST
102 W 27TH ST
104 W 27TH ST
107 1/2 W 27TH ST
107 W 27TH ST
109 W 27TH ST
209 W 27TH ST
209 1/2 W 27TH ST
210 W 27TH ST
300 W 27TH ST

309 1/2 W 27TH ST
703 W 28TH HALF ST
300 W 29TH ST
301 W 29TH ST
303 W 29TH ST
305 W 29TH ST
306 W 29TH ST
400 W 29TH ST
401 W 29TH ST
409 1/2 W 29TH ST
512 W 29TH ST
604 W 29TH ST
606 W 29TH ST
620 W 29TH ST
704 W 29TH ST
705 W 29TH ST
709 W 29TH ST
718 W 29TH ST
801 W 29TH ST
804 W 29TH ST
805 W 29TH ST
806 W 29TH ST
807 W 29TH ST
808 W 29TH ST
809 W 29TH ST
810 W 29TH ST
812 W 29TH ST
814 W 29TH ST
900 W 29TH ST
904 W 29TH ST
905 W 29TH ST
906 W 29TH ST
908 W 29TH ST
909 W 29TH ST
910 W 29TH ST
911 W 29TH ST
913 W 29TH ST
915 W 29TH ST
917 W 29TH ST
919 W 29TH ST
604 W 29TH HALF ST
605 W 29TH HALF ST
606 W 29TH HALF ST
901 S 2ND ST
909 S 2ND ST
911 S 2ND ST
915 S 2ND ST
1001 S 2ND ST
1003 S 2ND ST
1007 S 2ND ST
1101 S 2ND ST
100 E 30TH ST
101 E 30TH ST

102 E 30TH ST
103 E 30TH ST
103 1/2 E 30TH ST
105 E 30TH ST
106 E 30TH ST
107 E 30TH ST
108 E 30TH ST
109 E 30TH ST
110 E 30TH ST
111 E 30TH ST
200 E 30TH ST
201 E 30TH ST
202 E 30TH ST
203 E 30TH ST
204 E 30TH ST
205 E 30TH ST
206 E 30TH ST
300 E 30TH ST
302 E 30TH ST
304 E 30TH ST
304 1/2 E 30TH ST
306 1/2 E 30TH ST
306 E 30TH ST
400 E 30TH ST
401 E 30TH ST
402 E 30TH ST
403 E 30TH ST
404 E 30TH ST
405 E 30TH ST
406 E 30TH ST
407 E 30TH ST
409 E 30TH ST
411 E 30TH ST
411 1/2 E 30TH ST
413 E 30TH ST
414 1/2 E 30TH ST
415 E 30TH ST
101 W 30TH ST
103 W 30TH ST
108 W 30TH ST
109 W 30TH ST
400 W 30TH ST
404 W 30TH ST
406 W 30TH ST
406 1/2 W 30TH ST
409 W 30TH ST
500 W 30TH ST
501 W 30TH ST
502 1/2 W 30TH ST
502 W 30TH ST
503 W 30TH ST
601 W 30TH ST
602 1/2 W 30TH ST

609 W 30TH ST
610 W 30TH ST
701 W 30TH ST
703 W 30TH ST
705 W 30TH ST
706 W 30TH ST
707 W 30TH ST
909 W 30TH ST
101 E 31ST ST
103 E 31ST ST
104 E 31ST ST
105 E 31ST ST
106 E 31ST ST
107 E 31ST ST
109 E 31ST ST
110 E 31ST ST
114 E 31ST ST
200 E 31ST ST
202 E 31ST ST
203 E 31ST ST
206 E 31ST ST
208 E 31ST ST
208 1/2 E 31ST ST
209 E 31ST ST
305 E 31ST ST
307 E 31ST ST
311 E 31ST ST
404 E 31ST ST
405 E 31ST ST
411 E 31ST ST
101 W 31ST ST
103 W 31ST ST
105 W 31ST ST
109 W 31ST ST
201 W 31ST ST
609 W 31ST ST
611 W 31ST ST
621 W 31ST ST
635 W 31ST ST
906 W 31ST ST
1001 W 31ST ST
1001 1/2 W 31ST ST
1004 W 31ST ST
1006 W 31ST ST
1011 W 31ST ST
1018 W 31ST ST
635 W 31ST HALF ST
637 W 31ST HALF ST
639 W 31ST HALF ST
641 W 31ST HALF ST
643 W 31ST HALF ST
645 W 31ST HALF ST
104 E 32ND ST

200 E 32ND ST
202 E 32ND ST
208 E 32ND ST
209 E 32ND ST
210 E 32ND ST
300 E 32ND ST
301 E 32ND ST
302 E 32ND ST
304 E 32ND ST
306 E 32ND ST
308 E 32ND ST
610 W 32ND ST
701 W 32ND ST
704 W 32ND ST
706 W 32ND ST
711 W 32ND ST
806 W 32ND ST
1004 1/2 W 32ND ST
1004 W 32ND ST
1006 W 32ND ST
1009 W 32ND ST
1011 W 32ND ST
1019 W 32ND ST
101 E 33RD ST
300 E 33RD ST
301 E 33RD ST
302 E 33RD ST
304 E 33RD ST
307 E 33RD ST
606 W 33RD ST
1006 W 33RD ST
1100 W 33RD ST
1208 W 33RD ST
103 E 34TH ST
300 E 34TH ST
301 E 34TH ST
302 E 34TH ST
304 E 34TH ST
305 E 34TH ST
306 E 34TH ST
308 E 34TH ST
309 E 34TH ST
310 E 34TH ST
311 E 34TH ST
306 W 34TH ST
308 W 34TH ST
310 W 34TH ST
312 W 34TH ST
500 W 34TH ST
502 W 34TH ST
504 W 34TH ST
506 W 34TH ST
508 W 34TH ST

612 W 34TH ST
616 W 34TH ST
620 W 34TH ST
624 W 34TH ST
626 W 34TH ST
630 W 34TH ST
640 W 34TH ST
642 W 34TH ST
642 1/2 W 34TH ST
700 W 34TH ST
701 W 34TH ST
702 W 34TH ST
704 W 34TH ST
706 W 34TH ST
707 W 34TH ST
709 W 34TH ST
710 W 34TH ST
712 W 34TH ST
714 W 34TH ST
715 W 34TH ST
720 W 34TH ST
725 W 34TH ST
800 W 34TH ST
801 W 34TH ST
804 W 34TH ST
806 W 34TH ST
808 W 34TH ST
901 W 34TH ST
905 W 34TH ST
907 W 34TH ST
1001 1/2 W 34TH ST
1001 W 34TH ST
1003 W 34TH ST
1005 W 34TH ST
1007 W 34TH ST
1009 W 34TH ST
1011 W 34TH ST
1013 W 34TH ST
1015 W 34TH ST
1020 W 34TH ST
1024 W 34TH ST
1101 W 34TH ST
1104 W 34TH ST
1106 W 34TH ST
1108 W 34TH ST
1111 W 34TH ST
1100 S IH 35 SVRD SB
1124 1/2 S IH 35 SVRD SB
1124 S IH 35 SVRD SB
1524 1/2 S IH 35 SVRD SB
1524 S IH 35 SVRD SB
1620 S IH 35 SVRD SB
1638 1/2 S IH 35 SVRD SB

300 E 35TH ST
101 W 35TH ST
102 W 35TH ST
103 W 35TH ST
104 W 35TH ST
106 W 35TH ST
303 W 35TH ST
305 W 35TH ST
400 W 35TH ST
404 W 35TH ST
501 1/2 W 35TH ST
502 W 35TH ST
510 W 35TH ST
510 1/2 W 35TH ST
604 W 35TH ST
717 1/2 W 35TH ST
717 W 35TH ST
718 W 35TH ST
1000 W 35TH ST
104 E 37TH ST
110 E 37TH ST
408 W 37TH ST
501 W 37TH ST
503 W 37TH ST
505 W 37TH ST
506 W 37TH ST
507 W 37TH ST
509 W 37TH ST
511 W 37TH ST
519 W 37TH ST
601 1/2 W 37TH ST
605 W 37TH ST
605 1/2 W 37TH ST
613 W 37TH ST
615 W 37TH ST
617 W 37TH ST
619 W 37TH ST
621 W 37TH ST
624 W 37TH ST
805 W 37TH ST
805 1/2 W 37TH ST
914 1/2 W 37TH ST
1015 W 37TH ST
1101 1/2 W 37TH ST
103 1/2 E 38TH ST
104 E 38TH ST
105 E 38TH ST
105 1/2 E 38TH ST
102 W 38TH ST
106 W 38TH ST
108 W 38TH ST
109 W 38TH ST
111 W 38TH ST

112 W 38TH ST
206 W 38TH ST
210 W 38TH ST
301 W 38TH ST
302 W 38TH ST
306 W 38TH ST
403 W 38TH ST
407 W 38TH ST
409 W 38TH ST
500 W 38TH ST
503 W 38TH ST
504 W 38TH ST
505 W 38TH ST
605 1/2 W 38TH ST
623 1/2 W 38TH ST
623 W 38TH ST
625 1/2 W 38TH ST
631 W 38TH ST
711 W 38TH ST
727 W 38TH ST
801 W 38TH ST
801 1/2 W 38TH ST
901 W 38TH ST
911 W 38TH ST
1005 W 38TH ST
1010 W 38TH ST
1106 W 38TH ST
104 W 38TH HALF ST
105 W 38TH HALF ST
408 W 38TH HALF ST
408 1/2 W 38TH HALF ST
101 W 39TH ST
104 1/2 W 39TH ST
109 W 39TH ST
203 W 39TH ST
301 W 39TH ST
305 W 39TH ST
401 W 39TH ST
405 W 39TH ST
415 W 39TH ST
511 W 39TH ST
513 1/2 W 39TH ST
517 W 39TH ST
1000 W 39TH ST
1010 W 39TH HALF ST
1015 W 39TH HALF ST
1100 W 39TH HALF ST
500 S 3RD ST
508 1/2 S 3RD ST
201 1/2 W 40TH ST
303 W 40TH ST
404 W 40TH ST
406 W 40TH ST

406 1/2 W 40TH ST
408 W 40TH ST
500 1/2 W 40TH ST
1010 W 40TH ST
1011 W 40TH ST
1101 W 40TH ST
313 W 41ST ST
505 W 41ST ST
511 W 41ST ST
513 W 41ST ST
1005 W 41ST ST
1100 W 41ST ST
1105 W 41ST ST
1108 W 41ST ST
505 W 42ND ST
506 W 42ND ST
1105 W 42ND ST
312 E 43RD ST
108 W 43RD ST
511 W 43RD ST
513 W 43RD ST
514 W 43RD ST
402 W 44TH ST
406 W 44TH ST
505 W 44TH ST
507 W 44TH ST
1002 W 44TH ST
1003 W 44TH ST
109 1/2 E 45TH ST
202 E 45TH ST
108 W 45TH ST
200 W 45TH ST
307 W 45TH ST
309 W 45TH ST
315 W 45TH ST
407 W 45TH ST
408 W 45TH ST
501 1/2 W 45TH ST
700 W 45TH ST
700 1/2 W 45TH ST
900 1/2 W 45TH ST
904 W 45TH ST
1007 W 45TH ST
1007 1/2 W 45TH ST
1107 W 45TH ST
1201 W 45TH ST
1203 W 45TH ST
1402 W 47TH ST
1404 W 47TH ST
1406 W 47TH ST
1200 W 49TH ST
1201 W 49TH ST
1203 W 49TH ST

1205 W 49TH ST
1205 1/2 W 49TH ST
1209 W 49TH ST
1210 W 49TH ST
1211 W 49TH ST
1213 W 49TH ST
1301 W 49TH ST
1304 W 49TH ST
1306 W 49TH ST
1307 W 49TH ST
1200 W 49TH HALF ST
100 E 50TH ST
105 W 51ST ST
107 1/2 W 51ST ST
201 1/2 W 51ST ST
600 W 51ST ST
602 W 51ST ST
604 W 51ST ST
606 W 51ST ST
608 W 51ST ST
610 W 51ST ST
612 W 51ST ST
614 W 51ST ST
616 W 51ST ST
618 W 51ST ST
620 W 51ST ST
502 W 55TH ST
400 W 7TH ST
402 W 7TH ST
404 W 7TH ST
501 1/2 W 7TH ST
504 W 7TH ST
505 W 7TH ST
506 W 7TH ST
506 1/2 W 7TH ST
507 W 7TH ST
511 W 7TH ST
600 W 7TH ST
602 W 7TH ST
710 W 7TH ST
405 1/2 W 8TH ST
502 W 8TH ST
504 W 8TH ST
506 W 8TH ST
509 W 8TH ST
600 W 8TH ST
602 W 8TH ST
603 W 8TH ST
604 W 8TH ST
604 1/2 W 8TH ST
606 W 8TH ST
705 W 8TH ST
707 W 8TH ST

708 W 8TH ST
600 W 9TH ST
602 W 9TH ST
603 W 9TH ST
604 W 9TH ST
605 W 9TH ST
606 W 9TH ST
607 W 9TH ST
609 W 9TH ST
703 W 9TH ST
704 W 9TH ST
704 1/2 W 9TH ST
705 W 9TH ST
706 W 9TH ST
110 1/2 ACADEMY DR
100 1/2 ACADEMY DR
105 ACADEMY DR
110 ACADEMY DR
112 ACADEMY DR
119 ACADEMY DR
122 ACADEMY DR
144 1/2 ACADEMY DR
146 1/2 ACADEMY DR
151 ACADEMY DR
200 1/2 ACADEMY DR
200 ACADEMY DR
201 ACADEMY DR
204 1/2 ACADEMY DR
604 ACADEMY DR
6404 1/2 AIRPORT BLVD
6418 1/2 AIRPORT BLVD
6500 1/2 AIRPORT BLVD
6510 1/2 AIRPORT BLVD
6601 AIRPORT BLVD
6603 AIRPORT BLVD
6605 AIRPORT BLVD
6607 AIRPORT BLVD
6609 AIRPORT BLVD
6611 AIRPORT BLVD
6613 AIRPORT BLVD
6615 AIRPORT BLVD
6617 AIRPORT BLVD
6619 AIRPORT BLVD
6620 1/2 AIRPORT BLVD
6622 1/2 AIRPORT BLVD
6757 AIRPORT BLVD
6801 AIRPORT BLVD
104 E ANNIE ST
105 E ANNIE ST
100 1/2 W ANNIE ST
211 W ANNIE ST
501 W ANNIE ST
514 W ANNIE ST

516 W ANNIE ST
602 W ANNIE ST
603 1/2 W ANNIE ST
5908 AURORA DR
4000 AVENUE A
4100 AVENUE A
4111 AVENUE A
4200 AVENUE A
4206 AVENUE A
4307 AVENUE A
4311 AVENUE A
4312 AVENUE A
4400 AVENUE A
4401 AVENUE A
4403 AVENUE A
4405 AVENUE A
4406 AVENUE A
4408 AVENUE A
4409 AVENUE A
4412 AVENUE A
4413 AVENUE A
4415 AVENUE A
4504 AVENUE A
4507 AVENUE A
4509 AVENUE A
4533 AVENUE A
4546 AVENUE A
4547 AVENUE A
4548 AVENUE A
4550 AVENUE A
4552 AVENUE A
4554 AVENUE A
4556 AVENUE A
4557 AVENUE A
4558 AVENUE A
4559 AVENUE A
4605 AVENUE A
3805 1/2 AVENUE B
3807 1/2 AVENUE B
3804 AVENUE B
3805 AVENUE B
3811 1/2 AVENUE B
3908 AVENUE B
3908 1/2 AVENUE B
4000 AVENUE B
4011 1/2 AVENUE B
4209 AVENUE B
4310 AVENUE B
4400 AVENUE B
4415 AVENUE B
4500 AVENUE B
3909 AVENUE C
4004 AVENUE C

4006 AVENUE C
4007 AVENUE C
4008 AVENUE C
4010 AVENUE C
4100 AVENUE C
4406 AVENUE C
3914 AVENUE D
3914 1/2 AVENUE D
4115 AVENUE D
4500 AVENUE D
3908 AVENUE F
4000 AVENUE F
4410 AVENUE F
811 1/2 BARTON SPRINGS RD
811 BARTON SPRINGS RD
505 BELLEVUE PL
4305 BELLVUE AVE
4307 BELLVUE AVE
4309 BELLVUE AVE
4311 BELLVUE AVE
3103 BENELVA DR
3116 BENELVA DR
513 1/2 BOULDIN AVE
515 1/2 BOULDIN AVE
2118 BRACKENRIDGE ST
4704 1/2 BURNET RD
4809 1/2 BURNET RD
4701 BURNET RD
4703 BURNET RD
4704 BURNET RD
4705 BURNET RD
4707 BURNET RD
4707 1/2 BURNET RD
4708 BURNET RD
4709 1/2 BURNET RD
4710 BURNET RD
4718 BURNET RD
4727 BURNET RD
4729 BURNET RD
4800 BURNET RD
4801 BURNET RD
4803 BURNET RD
4805 BURNET RD
4806 BURNET RD
4807 BURNET RD
4810 BURNET RD
4818 BURNET RD
801 CAPITOL CT
803 CAPITOL CT
805 CAPITOL CT
807 CAPITOL CT
809 CAPITOL CT
812 CAPITOL CT

3001 CEDAR ST
3008 CEDAR ST
3009 CEDAR ST
3101 CEDAR ST
3105 CEDAR ST
3701 CEDAR ST
3707 CEDAR ST
3709 CEDAR ST
2201 COLLEGE AVE
2216 COLLEGE AVE
2218 COLLEGE AVE
2222 COLLEGE AVE
1009 S CONGRESS AVE
1011 S CONGRESS AVE
1015 1/2 S CONGRESS AVE
1101 S CONGRESS AVE
1109 S CONGRESS AVE
1111 S CONGRESS AVE
1113 S CONGRESS AVE
1115 S CONGRESS AVE
1117 S CONGRESS AVE
1123 S CONGRESS AVE
1200 S CONGRESS AVE
1200 1/2 S CONGRESS AVE
1201 S CONGRESS AVE
1202 S CONGRESS AVE
1204 S CONGRESS AVE
1206 S CONGRESS AVE
1208 S CONGRESS AVE
1208 1/2 S CONGRESS AVE
1210 S CONGRESS AVE
1215 S CONGRESS AVE
1220 S CONGRESS AVE
1220 1/2 S CONGRESS AVE
1221 1/2 S CONGRESS AVE
1221 S CONGRESS AVE
1223 1/2 S CONGRESS AVE
1224 S CONGRESS AVE
1225 1/2 S CONGRESS AVE
1300 S CONGRESS AVE
1301 S CONGRESS AVE
1303 S CONGRESS AVE
1306 1/2 S CONGRESS AVE
1313 S CONGRESS AVE
1315 S CONGRESS AVE
1316 S CONGRESS AVE
1317 S CONGRESS AVE
1318 S CONGRESS AVE
1321 S CONGRESS AVE
1323 S CONGRESS AVE
1324 S CONGRESS AVE
1325 S CONGRESS AVE
1329 S CONGRESS AVE

1333 S CONGRESS AVE
1400 S CONGRESS AVE
1401 S CONGRESS AVE
1403 S CONGRESS AVE
1406 S CONGRESS AVE
1410 S CONGRESS AVE
1412 S CONGRESS AVE
1413 S CONGRESS AVE
1415 S CONGRESS AVE
1421 S CONGRESS AVE
1423 S CONGRESS AVE
1500 S CONGRESS AVE
1501 S CONGRESS AVE
1503 1/2 S CONGRESS AVE
1504 S CONGRESS AVE
1505 1/2 S CONGRESS AVE
1506 S CONGRESS AVE
1508 S CONGRESS AVE
1508 1/2 S CONGRESS AVE
1510 S CONGRESS AVE
1510 1/2 S CONGRESS AVE
1511 S CONGRESS AVE
1512 S CONGRESS AVE
1516 S CONGRESS AVE
1518 S CONGRESS AVE
1522 S CONGRESS AVE
1522 1/2 S CONGRESS AVE
1600 S CONGRESS AVE
1602 S CONGRESS AVE
1603 S CONGRESS AVE
1604 S CONGRESS AVE
1606 S CONGRESS AVE
1608 S CONGRESS AVE
1610 S CONGRESS AVE
1612 S CONGRESS AVE
1700 S CONGRESS AVE
1701 S CONGRESS AVE
1704 1/2 S CONGRESS AVE
1704 S CONGRESS AVE
1706 S CONGRESS AVE
1708 S CONGRESS AVE
1710 S CONGRESS AVE
1711 S CONGRESS AVE
1712 S CONGRESS AVE
1714 S CONGRESS AVE
1716 S CONGRESS AVE
1718 S CONGRESS AVE
1720 S CONGRESS AVE
1722 S CONGRESS AVE
1800 S CONGRESS AVE
1800 1/2 S CONGRESS AVE
1801 S CONGRESS AVE
1801 1/2 S CONGRESS AVE

1806 1/2 S CONGRESS AVE
1808 S CONGRESS AVE
1811 S CONGRESS AVE
1822 S CONGRESS AVE
1900 S CONGRESS AVE
1902 S CONGRESS AVE
1912 S CONGRESS AVE
1920 S CONGRESS AVE
2000 S CONGRESS AVE
2002 S CONGRESS AVE
2004 S CONGRESS AVE
2004 1/2 S CONGRESS AVE
2008 S CONGRESS AVE
2008 1/2 S CONGRESS AVE
2010 1/2 S CONGRESS AVE
2020 S CONGRESS AVE
2101 S CONGRESS AVE
2103 S CONGRESS AVE
2105 S CONGRESS AVE
2109 S CONGRESS AVE
2110 S CONGRESS AVE
2114 S CONGRESS AVE
2116 S CONGRESS AVE
2118 S CONGRESS AVE
2130 S CONGRESS AVE
2206 S CONGRESS AVE
2207 S CONGRESS AVE
2209 S CONGRESS AVE
2210 S CONGRESS AVE
2212 S CONGRESS AVE
2215 S CONGRESS AVE
2215 1/2 S CONGRESS AVE
2300 S CONGRESS AVE
2301 S CONGRESS AVE
2302 S CONGRESS AVE
2304 S CONGRESS AVE
2309 S CONGRESS AVE
2309 1/2 S CONGRESS AVE
2311 S CONGRESS AVE
2315 S CONGRESS AVE
2320 S CONGRESS AVE
2326 S CONGRESS AVE
2336 S CONGRESS AVE
2336 1/2 S CONGRESS AVE
2400 S CONGRESS AVE
2401 S CONGRESS AVE
2402 1/2 S CONGRESS AVE
2407 S CONGRESS AVE
2409 S CONGRESS AVE
2409 1/2 S CONGRESS AVE
2414 1/2 S CONGRESS AVE
2415 S CONGRESS AVE
2415 1/2 S CONGRESS AVE

2416 1/2 S CONGRESS AVE
2424 1/2 S CONGRESS AVE
2424 S CONGRESS AVE
2500 S CONGRESS AVE
2500 1/2 S CONGRESS AVE
2501 S CONGRESS AVE
2510 S CONGRESS AVE
2510 1/2 S CONGRESS AVE
2514 1/2 S CONGRESS AVE
2530 S CONGRESS AVE
2538 S CONGRESS AVE
2600 S CONGRESS AVE
2601 S CONGRESS AVE
2602 S CONGRESS AVE
2603 S CONGRESS AVE
2615 1/2 S CONGRESS AVE
2615 S CONGRESS AVE
2620 S CONGRESS AVE
2700 S CONGRESS AVE
2701 1/2 S CONGRESS AVE
2701 S CONGRESS AVE
2703 S CONGRESS AVE
2705 S CONGRESS AVE
2707 S CONGRESS AVE
2709 S CONGRESS AVE
2711 S CONGRESS AVE
2712 S CONGRESS AVE
2713 S CONGRESS AVE
2715 S CONGRESS AVE
2716 S CONGRESS AVE
2717 S CONGRESS AVE
2718 S CONGRESS AVE
2719 S CONGRESS AVE
2721 S CONGRESS AVE
2723 S CONGRESS AVE
2725 S CONGRESS AVE
2727 S CONGRESS AVE
2728 S CONGRESS AVE
2729 S CONGRESS AVE
2730 S CONGRESS AVE
2731 S CONGRESS AVE
2733 S CONGRESS AVE
2810 S CONGRESS AVE
2824 S CONGRESS AVE
2900 S CONGRESS AVE
2908 S CONGRESS AVE
2910 S CONGRESS AVE
3000 S CONGRESS AVE
3002 S CONGRESS AVE
3004 S CONGRESS AVE
3012 S CONGRESS AVE
3018 1/2 S CONGRESS AVE
600 1/2 COPELAND ST

602 COPELAND ST
604 COPELAND ST
605 COPELAND ST
606 COPELAND ST
607 COPELAND ST
101 CROCKETT ST
300 CROCKETT ST
403 CROCKETT ST
600 CUMBERLAND RD
119 CUMBERLAND RD
124 CUMBERLAND RD
124 1/2 CUMBERLAND RD
130 CUMBERLAND RD
405 CUMBERLAND RD
412 CUMBERLAND RD
100 E DEAN KEETON ST
108 E DEAN KEETON ST
115 1/2 E DEAN KEETON ST
200 E DEAN KEETON ST
204 E DEAN KEETON ST
100 W DEAN KEETON ST
107 1/2 W DEAN KEETON ST
107 W DEAN KEETON ST
201 W DEAN KEETON ST
300 W DEAN KEETON ST
300 1/2 W DEAN KEETON ST
104 1/2 DENSON DR
108 DENSON DR
109 DENSON DR
604 DENSON DR
606 DENSON DR
608 DENSON DR
610 DENSON DR
6016 DILLARD CIR
6016 1/2 DILLARD CIR
6020 DILLARD CIR
6104 DILLARD CIR
1400 DRAKE AVE
1403 DRAKE AVE
2302 DURWOOD ST
2301 DURWOOD ST
2302 1/2 DURWOOD ST
2509 DURWOOD ST
2511 DURWOOD ST
2512 DURWOOD ST
2515 DURWOOD ST
2517 DURWOOD ST
2521 DURWOOD ST
2523 DURWOOD ST
2525 DURWOOD ST
2526 DURWOOD ST
2906 1/2 DUVAL ST
2907 DUVAL ST

3002 1/2 DUVAL ST
3004 1/2 DUVAL ST
3006 1/2 DUVAL ST
3018 1/2 DUVAL ST
2900 DUVAL ST
2902 1/2 DUVAL ST
2906 DUVAL ST
3000 1/2 DUVAL ST
3000 DUVAL ST
3001 DUVAL ST
3006 DUVAL ST
3007 DUVAL ST
3008 DUVAL ST
3100 DUVAL ST
3102 DUVAL ST
3104 DUVAL ST
3106 DUVAL ST
3110 DUVAL ST
1500 EAST SIDE DR
2302 EAST SIDE DR
2303 EAST SIDE DR
2705 EDENS DR
110 W ELIZABETH ST
509 W ELIZABETH ST
2307 EUCLID AVE
2309 EUCLID AVE
2305 EUCLID AVE
1401 1/2 EVA ST
1415 1/2 EVA ST
1415 EVA ST
1401 EVA ST
1409 EVA ST
1411 EVA ST
604 FLETCHER ST
606 FLETCHER ST
113 FRANKLIN BLVD
115 FRANKLIN BLVD
117 FRANKLIN BLVD
207 FRANKLIN BLVD
209 FRANKLIN BLVD
300 FRANKLIN BLVD
301 FRANKLIN BLVD
600 FRANKLIN BLVD
602 FRANKLIN BLVD
604 FRANKLIN BLVD
606 FRANKLIN BLVD
608 FRANKLIN BLVD
610 FRANKLIN BLVD
612 FRANKLIN BLVD
700 FRANKLIN BLVD
702 FRANKLIN BLVD
704 FRANKLIN BLVD
710 FRANKLIN BLVD

712 FRANKLIN BLVD
2815 FRUTH ST
2906 FRUTH ST
2908 FRUTH ST
2908 1/2 FRUTH ST
2910 FRUTH ST
3005 FRUTH ST
3006 FRUTH ST
3007 FRUTH ST
3008 FRUTH ST
3009 FRUTH ST
3010 FRUTH ST
3011 FRUTH ST
108 1/2 W GIBSON ST
108 W GIBSON ST
115 W GIBSON ST
605 W GIBSON ST
607 W GIBSON ST
609 1/2 W GIBSON ST
3111 GRANDVIEW ST
3113 GRANDVIEW ST
3116 GRANDVIEW ST
3200 GRANDVIEW ST
3204 GRANDVIEW ST
3206 GRANDVIEW ST
3208 GRANDVIEW ST
3208 1/2 GRANDVIEW ST
3316 GRANDVIEW ST
3504 GRIFFITH ST
3705 GRIFFITH ST
3108 GROOMS ST
3111 GROOMS ST
3202 GROOMS ST
3205 GROOMS ST
3207 GROOMS ST
3305 GROOMS ST
3309 GROOMS ST
3401 GROOMS ST
3403 GROOMS ST
3405 GROOMS ST
3407 GROOMS ST
3409 GROOMS ST
3503 GROOMS ST
3505 GROOMS ST
3601 1/2 GROOMS ST
3706 GROOMS ST
4700 1/2 GROVER AVE
5700 1/2 GROVER AVE
4700 GROVER AVE
4712 GROVER AVE
4800 GROVER AVE
4800 1/2 GROVER AVE
4802 GROVER AVE

4804 GROVER AVE
4902 GROVER AVE
4906 GROVER AVE
5506 GROVER AVE
5514 GROVER AVE
5516 GROVER AVE
5600 GROVER AVE
5612 GROVER AVE
5700 GROVER AVE
6805 GROVER AVE
2715 1/2 GUADALUPE ST
2819 1/2 GUADALUPE ST
3001 1/2 GUADALUPE ST
3022 1/2 GUADALUPE ST
3035 1/2 GUADALUPE ST
3100 1/2 GUADALUPE ST
3402 GUADALUPE ST
5304 1/2 GUADALUPE ST
5520 1/2 GUADALUPE ST
610 GUADALUPE ST
700 GUADALUPE ST
706 GUADALUPE ST
716 1/2 GUADALUPE ST
2409 GUADALUPE ST
2605 GUADALUPE ST
2625 GUADALUPE ST
2635 1/2 GUADALUPE ST
2703 GUADALUPE ST
2711 GUADALUPE ST
2717 GUADALUPE ST
2717 1/2 GUADALUPE ST
2801 GUADALUPE ST
2815 GUADALUPE ST
2817 GUADALUPE ST
2819 GUADALUPE ST
2825 GUADALUPE ST
2825 1/2 GUADALUPE ST
2827 GUADALUPE ST
2900 GUADALUPE ST
2904 GUADALUPE ST
2908 GUADALUPE ST
2909 GUADALUPE ST
2910 GUADALUPE ST
2912 GUADALUPE ST
2915 GUADALUPE ST
2917 1/2 GUADALUPE ST
2918 GUADALUPE ST
2922 GUADALUPE ST
2924 GUADALUPE ST
2927 GUADALUPE ST
2928 GUADALUPE ST
2932 GUADALUPE ST
2938 GUADALUPE ST

3000 GUADALUPE ST
3001 GUADALUPE ST
3002 GUADALUPE ST
3004 GUADALUPE ST
3005 GUADALUPE ST
3009 GUADALUPE ST
3010 GUADALUPE ST
3016 GUADALUPE ST
3023 GUADALUPE ST
3025 GUADALUPE ST
3035 GUADALUPE ST
3100 GUADALUPE ST
3101 GUADALUPE ST
3105 GUADALUPE ST
3110 GUADALUPE ST
3114 GUADALUPE ST
3114 1/2 GUADALUPE ST
3120 GUADALUPE ST
3128 GUADALUPE ST
3200 GUADALUPE ST
3202 GUADALUPE ST
3204 GUADALUPE ST
3208 GUADALUPE ST
3300 GUADALUPE ST
3304 GUADALUPE ST
3308 GUADALUPE ST
3316 GUADALUPE ST
3401 GUADALUPE ST
3403 GUADALUPE ST
3404 GUADALUPE ST
3405 GUADALUPE ST
3406 GUADALUPE ST
3407 GUADALUPE ST
3409 GUADALUPE ST
3415 GUADALUPE ST
3423 GUADALUPE ST
3500 GUADALUPE ST
3501 GUADALUPE ST
3508 GUADALUPE ST
3510 GUADALUPE ST
3511 GUADALUPE ST
3512 GUADALUPE ST
3700 GUADALUPE ST
3701 GUADALUPE ST
3706 GUADALUPE ST
3711 GUADALUPE ST
3713 GUADALUPE ST
3715 GUADALUPE ST
3801 GUADALUPE ST
3805 GUADALUPE ST
3809 GUADALUPE ST
3815 GUADALUPE ST
3825 GUADALUPE ST

3901 GUADALUPE ST
3901 1/2 GUADALUPE ST
3909 GUADALUPE ST
3915 GUADALUPE ST
3923 GUADALUPE ST
3925 GUADALUPE ST
4001 GUADALUPE ST
4005 GUADALUPE ST
4015 GUADALUPE ST
4015 1/2 GUADALUPE ST
4017 GUADALUPE ST
4021 GUADALUPE ST
4025 GUADALUPE ST
4027 GUADALUPE ST
4029 GUADALUPE ST
4031 GUADALUPE ST
4101 GUADALUPE ST
4103 GUADALUPE ST
4111 GUADALUPE ST
4111 1/2 GUADALUPE ST
4113 GUADALUPE ST
4115 GUADALUPE ST
4117 GUADALUPE ST
4119 GUADALUPE ST
4121 GUADALUPE ST
4123 GUADALUPE ST
4125 GUADALUPE ST
4127 GUADALUPE ST
4201 GUADALUPE ST
4203 GUADALUPE ST
4205 GUADALUPE ST
4207 GUADALUPE ST
4209 GUADALUPE ST
4225 GUADALUPE ST
4227 GUADALUPE ST
4229 GUADALUPE ST
4301 GUADALUPE ST
4303 GUADALUPE ST
4311 GUADALUPE ST
4315 GUADALUPE ST
4317 GUADALUPE ST
4327 GUADALUPE ST
4331 GUADALUPE ST
4401 GUADALUPE ST
4403 GUADALUPE ST
4405 GUADALUPE ST
4407 GUADALUPE ST
4409 GUADALUPE ST
4411 GUADALUPE ST
4413 GUADALUPE ST
4501 GUADALUPE ST
4503 GUADALUPE ST
4505 GUADALUPE ST

4525 GUADALUPE ST
4525 1/2 GUADALUPE ST
4539 GUADALUPE ST
4553 GUADALUPE ST
4611 GUADALUPE ST
5300 GUADALUPE ST
5302 1/2 GUADALUPE ST
5306 GUADALUPE ST
5413 GUADALUPE ST
5426 GUADALUPE ST
5509 GUADALUPE ST
5511 GUADALUPE ST
6200 GUADALUPE ST
6201 GUADALUPE ST
6607 GUADALUPE ST
6701 GUADALUPE ST
6805 GUADALUPE ST
6807 GUADALUPE ST
6809 GUADALUPE ST
7003 GUADALUPE ST
7007 GUADALUPE ST
7009 GUADALUPE ST
7101 GUADALUPE ST
7107 GUADALUPE ST
7201 GUADALUPE ST
2804 HARRIS PARK AVE
3104 HELMS ST
3108 HELMS ST
3115 HELMS ST
3202 HELMS ST
3203 HELMS ST
3204 HELMS ST
3206 HELMS ST
3208 HELMS ST
3304 HELMS ST
3405 HELMS ST
2707 HEMPHILL PARK
2711 HEMPHILL PARK
2713 HEMPHILL PARK
2715 HEMPHILL PARK
2721 HEMPHILL PARK
2801 HEMPHILL PARK
2803 HEMPHILL PARK
2804 HEMPHILL PARK
2805 HEMPHILL PARK
2806 HEMPHILL PARK
2807 HEMPHILL PARK
2808 HEMPHILL PARK
2809 HEMPHILL PARK
2810 HEMPHILL PARK
2811 HEMPHILL PARK
2812 HEMPHILL PARK
2814 HEMPHILL PARK

2816 HEMPHILL PARK
2902 HEMPHILL PARK
2910 HEMPHILL PARK
3000 HEMPHILL PARK
3004 HEMPHILL PARK
3010 HEMPHILL PARK
1218 HILLSIDE AVE
1225 HILLSIDE AVE
1227 HILLSIDE AVE
1308 HILLSIDE AVE
802 1/2 HOUSTON ST
826 1/2 HOUSTON ST
818 1/2 HOUSTON ST
819 HOUSTON ST
820 HOUSTON ST
826 HOUSTON ST
831 HOUSTON ST
833 HOUSTON ST
5206 HUISACHE ST
300 W HUNTLAND DR
107 W JAMES ST
107 W JOHANNA ST
109 W JOHANNA ST
111 W JOHANNA ST
113 W JOHANNA ST
201 W JOHANNA ST
207 W JOHANNA ST
211 W JOHANNA ST
303 1/2 W JOHANNA ST
303 W JOHANNA ST
503 W JOHANNA ST
1013 JUSTIN LN
1101 JUSTIN LN
1103 JUSTIN LN
400 KENNISTON DR
404 KENNISTON DR
407 KENNISTON DR
503 KENNISTON DR
505 KENNISTON DR
1100 KENWOOD AVE
3101 1/2 KING ST
3101 KING ST
3105 KING ST
3110 KING ST
3206 KING ST
3300 KING ST
3401 KING ST
3402 KING ST
3301 KINGS LN
3313 KINGS LN
301 W KOENIG LN
311 1/2 W KOENIG LN
313 1/2 W KOENIG LN

611 1/2 W KOENIG LN
722 1/2 W KOENIG LN
800 W KOENIG LN
806 W KOENIG LN
1006 W KOENIG LN
1100 W KOENIG LN
1102 W KOENIG LN
1104 W KOENIG LN
1106 W KOENIG LN
1108 W KOENIG LN
1112 W KOENIG LN
1200 W KOENIG LN
1202 1/2 W KOENIG LN
1205 W KOENIG LN
1207 W KOENIG LN
1209 1/2 W KOENIG LN
1300 W KOENIG LN
1301 W KOENIG LN
1301 1/2 W KOENIG LN
1302 W KOENIG LN
1304 W KOENIG LN
1306 W KOENIG LN
1308 W KOENIG LN
1308 1/2 W KOENIG LN
1400 W KOENIG LN
1401 W KOENIG LN
1405 W KOENIG LN
903 1/2 N LAMAR BLVD
909 N LAMAR BLVD
911 N LAMAR BLVD
913 N LAMAR BLVD
915 N LAMAR BLVD
917 N LAMAR BLVD
921 N LAMAR BLVD
1001 N LAMAR BLVD
1005 N LAMAR BLVD
1010 N LAMAR BLVD
1011 N LAMAR BLVD
1012 N LAMAR BLVD
1014 1/2 N LAMAR BLVD
1105 N LAMAR BLVD
1107 N LAMAR BLVD
1200 N LAMAR BLVD
1202 1/2 N LAMAR BLVD
1204 N LAMAR BLVD
1205 N LAMAR BLVD
1207 N LAMAR BLVD
2601 1/2 N LAMAR BLVD
2901 N LAMAR BLVD
2903 1/2 N LAMAR BLVD
2919 N LAMAR BLVD
3001 N LAMAR BLVD
3007 N LAMAR BLVD

3009 N LAMAR BLVD
3011 N LAMAR BLVD
3025 1/2 N LAMAR BLVD
3027 N LAMAR BLVD
3100 N LAMAR BLVD
3103 N LAMAR BLVD
3108 N LAMAR BLVD
3110 N LAMAR BLVD
3125 N LAMAR BLVD
3201 N LAMAR BLVD
3303 N LAMAR BLVD
3304 1/2 N LAMAR BLVD
3311 N LAMAR BLVD
3317 N LAMAR BLVD
3401 N LAMAR BLVD
3402 N LAMAR BLVD
3411 N LAMAR BLVD
3418 N LAMAR BLVD
3419 N LAMAR BLVD
3421 N LAMAR BLVD
3500 N LAMAR BLVD
3515 N LAMAR BLVD
3520 N LAMAR BLVD
3700 N LAMAR BLVD
3701 N LAMAR BLVD
3706 N LAMAR BLVD
3718 N LAMAR BLVD
3800 1/2 N LAMAR BLVD
3800 N LAMAR BLVD
3818 1/2 N LAMAR BLVD
3820 1/2 N LAMAR BLVD
3906 N LAMAR BLVD
3910 N LAMAR BLVD
3914 N LAMAR BLVD
3918 N LAMAR BLVD
4000 N LAMAR BLVD
4000 1/2 N LAMAR BLVD
4002 N LAMAR BLVD
4004 N LAMAR BLVD
4006 N LAMAR BLVD
4008 N LAMAR BLVD
4010 N LAMAR BLVD
4012 N LAMAR BLVD
4014 N LAMAR BLVD
4016 N LAMAR BLVD
4018 N LAMAR BLVD
4102 N LAMAR BLVD
4104 N LAMAR BLVD
4106 N LAMAR BLVD
4108 N LAMAR BLVD
4150 N LAMAR BLVD
4200 N LAMAR BLVD
4300 N LAMAR BLVD

4300 1/2 N LAMAR BLVD
4316 N LAMAR BLVD
4316 1/2 N LAMAR BLVD
4318 N LAMAR BLVD
4320 N LAMAR BLVD
4322 N LAMAR BLVD
4324 N LAMAR BLVD
4326 N LAMAR BLVD
4330 N LAMAR BLVD
4400 N LAMAR BLVD
4402 N LAMAR BLVD
4404 1/2 N LAMAR BLVD
4406 N LAMAR BLVD
4408 1/2 N LAMAR BLVD
4412 N LAMAR BLVD
4414 N LAMAR BLVD
4420 N LAMAR BLVD
4424 1/2 N LAMAR BLVD
4428 N LAMAR BLVD
4444 N LAMAR BLVD
4517 N LAMAR BLVD
4527 N LAMAR BLVD
4926 N LAMAR BLVD
5000 N LAMAR BLVD
5101 N LAMAR BLVD
5106 N LAMAR BLVD
5112 N LAMAR BLVD
5115 N LAMAR BLVD
5115 1/2 N LAMAR BLVD
5117 N LAMAR BLVD
5200 N LAMAR BLVD
5201 N LAMAR BLVD
5209 N LAMAR BLVD
5210 N LAMAR BLVD
5213 N LAMAR BLVD
5214 1/2 N LAMAR BLVD
5214 N LAMAR BLVD
5218 N LAMAR BLVD
5224 N LAMAR BLVD
5225 N LAMAR BLVD
5237 N LAMAR BLVD
5240 1/2 N LAMAR BLVD
5241 N LAMAR BLVD
5242 1/2 N LAMAR BLVD
5242 N LAMAR BLVD
5251 1/2 N LAMAR BLVD
5253 1/2 N LAMAR BLVD
5253 N LAMAR BLVD
5300 N LAMAR BLVD
5301 N LAMAR BLVD
5301 1/2 N LAMAR BLVD
5304 N LAMAR BLVD
5306 N LAMAR BLVD

5315 N LAMAR BLVD
5319 N LAMAR BLVD
5400 1/2 N LAMAR BLVD
5400 N LAMAR BLVD
5405 N LAMAR BLVD
5406 N LAMAR BLVD
5410 N LAMAR BLVD
5412 N LAMAR BLVD
5415 N LAMAR BLVD
5417 N LAMAR BLVD
5419 N LAMAR BLVD
5421 N LAMAR BLVD
5501 N LAMAR BLVD
5502 1/2 N LAMAR BLVD
5516 N LAMAR BLVD
5520 N LAMAR BLVD
5520 1/2 N LAMAR BLVD
5528 N LAMAR BLVD
5528 1/2 N LAMAR BLVD
5536 N LAMAR BLVD
5540 N LAMAR BLVD
5540 1/2 N LAMAR BLVD
5545 N LAMAR BLVD
5555 1/2 N LAMAR BLVD
5555 N LAMAR BLVD
5602 N LAMAR BLVD
5606 N LAMAR BLVD
5607 N LAMAR BLVD
5607 1/2 N LAMAR BLVD
5610 N LAMAR BLVD
5624 N LAMAR BLVD
5629 1/2 N LAMAR BLVD
5629 N LAMAR BLVD
5630 N LAMAR BLVD
5636 N LAMAR BLVD
5636 1/2 N LAMAR BLVD
5700 N LAMAR BLVD
5701 1/2 N LAMAR BLVD
5702 N LAMAR BLVD
5702 1/2 N LAMAR BLVD
5703 1/2 N LAMAR BLVD
5704 1/2 N LAMAR BLVD
5900 N LAMAR BLVD
5915 1/2 N LAMAR BLVD
5916 N LAMAR BLVD
5917 N LAMAR BLVD
5922 N LAMAR BLVD
6000 N LAMAR BLVD
6008 N LAMAR BLVD
6010 N LAMAR BLVD
6100 N LAMAR BLVD
6200 N LAMAR BLVD
7600 N LAMAR BLVD SB

7620 N LAMAR BLVD SB
7630 N LAMAR BLVD SB
7614 N LAMAR BLVD SVRD SB
300 LE GRANDE AVE
314 LE GRANDE AVE
107 LELAND ST
2207 LEON ST
2301 1/2 LEON ST
2305 LEON ST
2307 LEON ST
5219 LERALLYNN ST
110 E LIVE OAK ST
200 E LIVE OAK ST
206 E LIVE OAK ST
104 1/2 W LIVE OAK ST
400 W LIVE OAK ST
501 W LIVE OAK ST
505 W LIVE OAK ST
507 W LIVE OAK ST
508 W LIVE OAK ST
510 W LIVE OAK ST
511 W LIVE OAK ST
601 W LIVE OAK ST
603 W LIVE OAK ST
603 1/2 W LIVE OAK ST
200 1/2 LONG BOW LN
400 LONG BOW LN
606 MAIDEN LN
630 MAIDEN LN
4103 1/2 MARATHON BLVD
4109 1/2 MARATHON BLVD
4109 MARATHON BLVD
3905 MARATHON BLVD
4001 MARATHON BLVD
4004 MARATHON BLVD
4005 MARATHON BLVD
4007 MARATHON BLVD
4009 MARATHON BLVD
4012 MARATHON BLVD
4013 MARATHON BLVD
4014 MARATHON BLVD
4015 MARATHON BLVD
4101 MARATHON BLVD
4103 MARATHON BLVD
4106 MARATHON BLVD
4107 MARATHON BLVD
4108 MARATHON BLVD
4111 MARATHON BLVD
4112 MARATHON BLVD
4113 MARATHON BLVD
4200 MARATHON BLVD
4201 MARATHON BLVD
4202 MARATHON BLVD

4203 MARATHON BLVD
4205 1/2 MARATHON BLVD
4206 MARATHON BLVD
4209 MARATHON BLVD
4305 MARATHON BLVD
4309 MARATHON BLVD
100 E MARTIN LUTHER KING JR
BLVD
104 W MARTIN LUTHER KING JR
BLVD
116 1/2 W MARTIN LUTHER
KING JR BLVD
707 W MARTIN LUTHER KING JR
BLVD
803 W MARTIN LUTHER KING JR
BLVD
805 W MARTIN LUTHER KING JR
BLVD
807 W MARTIN LUTHER KING JR
BLVD
809 W MARTIN LUTHER KING JR
BLVD
813 W MARTIN LUTHER KING JR
BLVD
901 W MARTIN LUTHER KING JR
BLVD
907 W MARTIN LUTHER KING JR
BLVD
1010 W MARTIN LUTHER KING
JR BLVD
1014 W MARTIN LUTHER KING
JR BLVD
104 E MARY ST
501 W MARY ST
503 W MARY ST
505 W MARY ST
507 W MARY ST
603 W MARY ST
607 W MARY ST
3907 1/2 MEDICAL PKWY
4000 1/2 MEDICAL PKWY
3207 MEDICAL PKWY
3705 1/2 MEDICAL PKWY
3705 MEDICAL PKWY
3717 MEDICAL PKWY
3810 MEDICAL PKWY
3814 MEDICAL PKWY
3900 MEDICAL PKWY
3901 MEDICAL PKWY
3903 MEDICAL PKWY
3907 MEDICAL PKWY
3913 MEDICAL PKWY
3919 MEDICAL PKWY

3921 MEDICAL PKWY
3923 MEDICAL PKWY
4000 MEDICAL PKWY
4001 MEDICAL PKWY
4021 MEDICAL PKWY
4103 MEDICAL PKWY
4105 MEDICAL PKWY
4107 MEDICAL PKWY
1006 MELISSA LN
1020 MELISSA LN
103 E MILTON ST
101 W MILTON ST
103 W MILTON ST
103 1/2 W MILTON ST
406 W MILTON ST
409 W MONROE ST
409 1/2 W MONROE ST
600 1/2 W MONROE ST
602 W MONROE ST
608 W MONROE ST
308 MOORE BLVD
308 1/2 MOORE BLVD
311 MOORE BLVD
701 MORROW ST
810 MORROW ST
812 MORROW ST
818 MORROW ST
820 MORROW ST
826 MORROW ST
902 MORROW ST
904 MORROW ST
1004 MUSIC LN
1110 1/2 MUSIC LN
1101 MUSIC LN
1109 1/2 MUSIC LN
103 NELLIE ST
704 1/2 NELRAY BLVD
707 NELRAY BLVD
709 NELRAY BLVD
505 NELRAY BLVD
507 NELRAY BLVD
601 NELRAY BLVD
607 NELRAY BLVD
609 NELRAY BLVD
611 NELRAY BLVD
615 NELRAY BLVD
700 NELRAY BLVD
701 NELRAY BLVD
703 NELRAY BLVD
705 NELRAY BLVD
1000 NEWNING AVE
1002 NEWNING AVE
1202 NEWNING AVE

1209 NEWNING AVE
1219 NEWNING AVE
1223 NEWNING AVE
1227 NEWNING AVE
1300 NEWNING AVE
1301 NEWNING AVE
1304 NEWNING AVE
1310 NEWNING AVE
1314 NEWNING AVE
1318 NEWNING AVE
1318 1/2 NEWNING AVE
1402 NEWNING AVE
1410 NICKERSON ST
2104 1/2 NICKERSON ST
2106 NICKERSON ST
2113 NICKERSON ST
100 E NORTH LOOP BLVD
100 W NORTH LOOP BLVD
104 W NORTH LOOP BLVD
106 W NORTH LOOP BLVD
108 W NORTH LOOP BLVD
110 W NORTH LOOP BLVD
112 W NORTH LOOP BLVD
114 W NORTH LOOP BLVD
205 W NORTH LOOP BLVD
209 W NORTH LOOP BLVD
211 W NORTH LOOP BLVD
213 W NORTH LOOP BLVD
215 W NORTH LOOP BLVD
217 W NORTH LOOP BLVD
219 W NORTH LOOP BLVD
221 W NORTH LOOP BLVD
225 W NORTH LOOP BLVD
300 W NORTH LOOP BLVD
612 W NORTH LOOP BLVD
614 W NORTH LOOP BLVD
616 W NORTH LOOP BLVD
701 W NORTH LOOP BLVD
811 1/2 W NORTH LOOP BLVD
813 W NORTH LOOP BLVD
814 W NORTH LOOP BLVD
816 W NORTH LOOP BLVD
817 W NORTH LOOP BLVD
817 1/2 W NORTH LOOP BLVD
900 W NORTH LOOP BLVD
1402 W NORTH LOOP BLVD
1404 W NORTH LOOP BLVD
1406 W NORTH LOOP BLVD
715 1/2 NUECES ST
1105 1/2 NUECES ST
1108 1/2 NUECES ST
607 NUECES ST
701 1/2 NUECES ST

808 NUECES ST
816 NUECES ST
904 NUECES ST
908 NUECES ST
1006 NUECES ST
1100 NUECES ST
1101 NUECES ST
1103 NUECES ST
1104 NUECES ST
1105 NUECES ST
1106 NUECES ST
1107 NUECES ST
1108 NUECES ST
1200 NUECES ST
1202 NUECES ST
1204 NUECES ST
1205 NUECES ST
1206 NUECES ST
1209 NUECES ST
1210 NUECES ST
1301 NUECES ST
1304 NUECES ST
1306 NUECES ST
1307 NUECES ST
1401 NUECES ST
1402 NUECES ST
908 1/2 OLD KOENIG LN
908 OLD KOENIG LN
900 OLD KOENIG LN
102 E OLTORF ST
104 E OLTORF ST
106 E OLTORF ST
111 E OLTORF ST
111 1/2 E OLTORF ST
112 E OLTORF ST
114 E OLTORF ST
117 E OLTORF ST
117 1/2 E OLTORF ST
118 E OLTORF ST
120 E OLTORF ST
200 E OLTORF ST
201 E OLTORF ST
204 E OLTORF ST
205 E OLTORF ST
208 E OLTORF ST
210 E OLTORF ST
212 E OLTORF ST
300 E OLTORF ST
302 E OLTORF ST
303 E OLTORF ST
304 E OLTORF ST
306 E OLTORF ST
308 E OLTORF ST

310 E OLTORF ST
312 E OLTORF ST
314 E OLTORF ST
316 E OLTORF ST
318 E OLTORF ST
320 E OLTORF ST
322 E OLTORF ST
401 1/2 E OLTORF ST
403 1/2 E OLTORF ST
500 E OLTORF ST
501 E OLTORF ST
512 E OLTORF ST
514 E OLTORF ST
517 E OLTORF ST
518 E OLTORF ST
520 E OLTORF ST
520 1/2 E OLTORF ST
526 1/2 E OLTORF ST
534 E OLTORF ST
614 E OLTORF ST
616 E OLTORF ST
620 E OLTORF ST
628 E OLTORF ST
628 1/2 E OLTORF ST
729 E OLTORF ST
731 E OLTORF ST
733 E OLTORF ST
735 E OLTORF ST
737 E OLTORF ST
739 E OLTORF ST
741 E OLTORF ST
743 E OLTORF ST
745 E OLTORF ST
747 E OLTORF ST
749 E OLTORF ST
751 E OLTORF ST
753 E OLTORF ST
755 E OLTORF ST
805 E OLTORF ST
807 E OLTORF ST
809 E OLTORF ST
811 E OLTORF ST
811 1/2 E OLTORF ST
813 E OLTORF ST
815 E OLTORF ST
817 E OLTORF ST
819 E OLTORF ST
821 E OLTORF ST
823 E OLTORF ST
825 E OLTORF ST
827 E OLTORF ST
829 E OLTORF ST
831 E OLTORF ST

833 E OLTORF ST
835 E OLTORF ST
837 E OLTORF ST
839 E OLTORF ST
841 E OLTORF ST
843 E OLTORF ST
845 E OLTORF ST
901 E OLTORF ST
903 E OLTORF ST
905 E OLTORF ST
907 E OLTORF ST
909 E OLTORF ST
101 W OLTORF ST
120 W OLTORF ST
120 1/2 W OLTORF ST
121 W OLTORF ST
121 1/2 W OLTORF ST
123 W OLTORF ST
126 W OLTORF ST
127 1/2 W OLTORF ST
131 W OLTORF ST
131 1/2 W OLTORF ST
133 W OLTORF ST
135 W OLTORF ST
137 W OLTORF ST
306 W OLTORF ST
312 W OLTORF ST
500 W OLTORF ST
501 W OLTORF ST
502 W OLTORF ST
503 W OLTORF ST
504 W OLTORF ST
505 W OLTORF ST
510 W OLTORF ST
516 W OLTORF ST
517 W OLTORF ST
519 W OLTORF ST
529 W OLTORF ST
531 W OLTORF ST
533 W OLTORF ST
539 W OLTORF ST
541 W OLTORF ST
601 W OLTORF ST
603 W OLTORF ST
604 W OLTORF ST
605 W OLTORF ST
606 W OLTORF ST
608 W OLTORF ST
412 PAMPA DR
500 PAMPA DR
606 PARK PL
608 PARK PL
610 PARK PL

612 PARK PL
612 1/2 PARK PL
1206 PARKWAY
1809 PEARL ST
1811 PEARL ST
2842 PEARL ST
2902 PEARL ST
2904 PEARL ST
2905 PEARL ST
2906 PEARL ST
2907 PEARL ST
2908 PEARL ST
2911 PEARL ST
2913 PEARL ST
513 PECAN GROVE RD
2215 POST RD
2218 POST RD
2219 POST RD
1308 REAGAN TER
2311 REBEL RD
2315 REBEL RD
701 1/2 RIO GRANDE ST
1500 1/2 RIO GRANDE ST
1600 1/2 RIO GRANDE ST
2900 1/2 RIO GRANDE ST
700 RIO GRANDE ST
701 RIO GRANDE ST
702 RIO GRANDE ST
704 RIO GRANDE ST
706 RIO GRANDE ST
707 RIO GRANDE ST
708 RIO GRANDE ST
709 RIO GRANDE ST
800 RIO GRANDE ST
801 RIO GRANDE ST
802 RIO GRANDE ST
804 RIO GRANDE ST
804 1/2 RIO GRANDE ST
805 RIO GRANDE ST
807 RIO GRANDE ST
808 RIO GRANDE ST
809 RIO GRANDE ST
900 RIO GRANDE ST
901 RIO GRANDE ST
902 RIO GRANDE ST
904 RIO GRANDE ST
906 RIO GRANDE ST
907 RIO GRANDE ST
1000 RIO GRANDE ST
1002 RIO GRANDE ST
1003 RIO GRANDE ST
1010 RIO GRANDE ST
1012 RIO GRANDE ST

1105 RIO GRANDE ST	1907 ROBBINS PL	1304 SAN ANTONIO ST
1107 RIO GRANDE ST	1908 ROBBINS PL	1305 SAN ANTONIO ST
1201 RIO GRANDE ST	1909 ROBBINS PL	1310 SAN ANTONIO ST
1205 RIO GRANDE ST	1910 ROBBINS PL	1401 SAN ANTONIO ST
1209 RIO GRANDE ST	1910 1/2 ROBBINS PL	1402 SAN ANTONIO ST
1212 RIO GRANDE ST	1912 ROBBINS PL	1403 SAN ANTONIO ST
1216 RIO GRANDE ST	1914 ROBBINS PL	2100 SAN GABRIEL ST
1300 RIO GRANDE ST	1916 ROBBINS PL	1900 SAN GABRIEL ST
1301 RIO GRANDE ST	1918 ROBBINS PL	1902 SAN GABRIEL ST
1304 RIO GRANDE ST	1919 ROBBINS PL	1904 SAN GABRIEL ST
1304 1/2 RIO GRANDE ST	811 ROMERIA DR	1906 SAN GABRIEL ST
1306 RIO GRANDE ST	814 ROMERIA DR	1908 SAN GABRIEL ST
1400 RIO GRANDE ST	824 ROMERIA DR	1910 SAN GABRIEL ST
1401 RIO GRANDE ST	902 ROMERIA DR	2102 SAN GABRIEL ST
1403 RIO GRANDE ST	903 ROMERIA DR	2104 SAN GABRIEL ST
1405 RIO GRANDE ST	3706 RONSON ST	2108 SAN GABRIEL ST
1410 RIO GRANDE ST	3708 RONSON ST	2110 SAN GABRIEL ST
1411 RIO GRANDE ST	5606 1/2 ROOSEVELT AVE	2200 SAN GABRIEL ST
1500 RIO GRANDE ST	5612 1/2 ROOSEVELT AVE	2204 SAN GABRIEL ST
1600 RIO GRANDE ST	5514 ROOSEVELT AVE	2208 SAN GABRIEL ST
1604 RIO GRANDE ST	5515 ROOSEVELT AVE	2210 SAN GABRIEL ST
1612 RIO GRANDE ST	5516 ROOSEVELT AVE	2212 SAN GABRIEL ST
1616 RIO GRANDE ST	5606 ROOSEVELT AVE	2216 SAN GABRIEL ST
1700 RIO GRANDE ST	5610 ROOSEVELT AVE	2216 1/2 SAN GABRIEL ST
1711 RIO GRANDE ST	5612 ROOSEVELT AVE	2310 SAN GABRIEL ST
1712 RIO GRANDE ST	2800 SALADO ST	2312 SAN GABRIEL ST
1800 1/2 RIO GRANDE ST	2802 SALADO ST	2905 SAN GABRIEL ST
1800 RIO GRANDE ST	2807 SALADO ST	2906 SAN GABRIEL ST
1802 1/2 RIO GRANDE ST	2810 SALADO ST	2907 SAN GABRIEL ST
1806 RIO GRANDE ST	2811 SALADO ST	2908 SAN GABRIEL ST
1808 RIO GRANDE ST	2813 SALADO ST	2911 SAN GABRIEL ST
2810 RIO GRANDE ST	2815 SALADO ST	2915 SAN GABRIEL ST
2812 RIO GRANDE ST	2827 SALADO ST	2803 1/2 SAN JACINTO BLVD
2816 RIO GRANDE ST	2831 SALADO ST	2601 SAN JACINTO BLVD
2818 RIO GRANDE ST	2834 SALADO ST	2610 SAN JACINTO BLVD
2820 RIO GRANDE ST	2904 SALADO ST	2801 SAN JACINTO BLVD
2822 RIO GRANDE ST	1104 1/2 SAN ANTONIO ST	2803 SAN JACINTO BLVD
2824 RIO GRANDE ST	700 SAN ANTONIO ST	2805 SAN JACINTO BLVD
2824 1/2 RIO GRANDE ST	702 SAN ANTONIO ST	2807 SAN JACINTO BLVD
2826 RIO GRANDE ST	704 SAN ANTONIO ST	2809 SAN JACINTO BLVD
2828 RIO GRANDE ST	705 SAN ANTONIO ST	2819 SAN JACINTO BLVD
2900 RIO GRANDE ST	706 SAN ANTONIO ST	2821 SAN JACINTO BLVD
2904 RIO GRANDE ST	708 SAN ANTONIO ST	2825 SAN JACINTO BLVD
321 1/2 E RIVERSIDE DR	711 SAN ANTONIO ST	2827 SAN JACINTO BLVD
323 1/2 E RIVERSIDE DR	800 SAN ANTONIO ST	2900 1/2 SAN JACINTO BLVD
1027 E RIVERSIDE DR	1104 SAN ANTONIO ST	2901 SAN JACINTO BLVD
1902 ROBBINS PL	1106 SAN ANTONIO ST	2911 SAN JACINTO BLVD
1903 ROBBINS PL	1200 SAN ANTONIO ST	2920 SAN JACINTO BLVD
1904 ROBBINS PL	1202 SAN ANTONIO ST	2710 SAN PEDRO ST
1905 ROBBINS PL	1204 SAN ANTONIO ST	2712 SAN PEDRO ST
1905 1/2 ROBBINS PL	1206 SAN ANTONIO ST	2800 SAN PEDRO ST
1906 1/2 ROBBINS PL	1210 SAN ANTONIO ST	2802 SAN PEDRO ST
1906 ROBBINS PL	1303 SAN ANTONIO ST	2804 1/2 SAN PEDRO ST

1401 SHOAL CREEK BLVD
1501 SHOAL CREEK BLVD
1507 SHOAL CREEK BLVD
1509 SHOAL CREEK BLVD
1511 SHOAL CREEK BLVD
1603 SHOAL CREEK BLVD
1609 SHOAL CREEK BLVD
1609 1/2 SHOAL CREEK BLVD
2619 SPEEDWAY
3901 1/2 SPEEDWAY
1912 SPEEDWAY
2506 SPEEDWAY
2601 SPEEDWAY
2613 SPEEDWAY
2617 SPEEDWAY
2630 SPEEDWAY
2631 1/2 SPEEDWAY
2701 SPEEDWAY
2900 SPEEDWAY
2903 SPEEDWAY
2904 SPEEDWAY
3000 1/2 SPEEDWAY
3000 SPEEDWAY
3001 SPEEDWAY
3002 SPEEDWAY
3004 SPEEDWAY
3006 SPEEDWAY
3007 SPEEDWAY
3007 1/2 SPEEDWAY
3009 SPEEDWAY
3010 1/2 SPEEDWAY
3011 SPEEDWAY
3100 SPEEDWAY
3101 SPEEDWAY
3105 SPEEDWAY
3106 SPEEDWAY
3107 SPEEDWAY
3109 SPEEDWAY
3111 SPEEDWAY
3121 SPEEDWAY
3201 SPEEDWAY
3203 SPEEDWAY
3205 SPEEDWAY
3301 SPEEDWAY
3305 SPEEDWAY
3305 1/2 SPEEDWAY
3307 SPEEDWAY
3309 SPEEDWAY
3311 SPEEDWAY
3313 1/2 SPEEDWAY
3400 SPEEDWAY
3401 SPEEDWAY
3403 SPEEDWAY

3404 SPEEDWAY
3405 SPEEDWAY
3406 SPEEDWAY
3407 SPEEDWAY
3408 SPEEDWAY
3409 SPEEDWAY
3410 SPEEDWAY
3411 SPEEDWAY
3412 SPEEDWAY
3414 SPEEDWAY
3500 SPEEDWAY
3501 SPEEDWAY
3502 SPEEDWAY
3503 SPEEDWAY
3504 SPEEDWAY
3506 SPEEDWAY
3700 SPEEDWAY
3701 SPEEDWAY
3703 SPEEDWAY
3704 SPEEDWAY
3706 SPEEDWAY
3707 SPEEDWAY
3800 SPEEDWAY
3801 SPEEDWAY
3802 SPEEDWAY
3803 SPEEDWAY
3804 SPEEDWAY
3805 SPEEDWAY
3806 SPEEDWAY
3807 SPEEDWAY
3809 SPEEDWAY
3810 SPEEDWAY
3811 SPEEDWAY
3812 SPEEDWAY
3813 SPEEDWAY
3816 SPEEDWAY
3819 SPEEDWAY
3901 SPEEDWAY
3902 SPEEDWAY
3904 SPEEDWAY
3906 SPEEDWAY
3912 SPEEDWAY
4001 SPEEDWAY
4004 SPEEDWAY
4006 SPEEDWAY
4008 SPEEDWAY
4010 SPEEDWAY
4011 SPEEDWAY
4012 SPEEDWAY
4015 SPEEDWAY
4103 SPEEDWAY
4105 SPEEDWAY
4111 SPEEDWAY

4200 SPEEDWAY
4200 1/2 SPEEDWAY
4202 SPEEDWAY
4204 SPEEDWAY
4205 SPEEDWAY
4206 SPEEDWAY
4208 SPEEDWAY
4209 SPEEDWAY
4212 SPEEDWAY
4300 SPEEDWAY
4307 SPEEDWAY
4308 SPEEDWAY
4312 SPEEDWAY
4401 SPEEDWAY
4409 SPEEDWAY
4413 SPEEDWAY
4501 SPEEDWAY
4503 SPEEDWAY
4504 SPEEDWAY
4505 SPEEDWAY
4507 SPEEDWAY
4509 SPEEDWAY
107 W ST JOHNS AVE
201 W ST JOHNS AVE
206 W ST JOHNS AVE
211 W ST JOHNS AVE
400 W ST JOHNS AVE
513 W ST JOHNS AVE
805 STARK ST
807 STARK ST
809 STARK ST
520 SUNNY LN
522 SUNNY LN
5605 SUNSHINE DR
5527 SUNSHINE DR
5601 SUNSHINE DR
5607 SUNSHINE DR
305 1/2 SWANEE DR
312 1/2 SWANEE DR
307 SWANEE DR
400 SWANEE DR
401 SWANEE DR
402 SWANEE DR
403 SWANEE DR
404 SWANEE DR
406 SWANEE DR
407 SWANEE DR
408 SWANEE DR
409 SWANEE DR
410 SWANEE DR
500 SWANEE DR
502 SWANEE DR
503 SWANEE DR

504 SWANEE DR
505 SWANEE DR
813 TAULBEE LN
815 TAULBEE LN
817 TAULBEE LN
819 TAULBEE LN
821 TAULBEE LN
823 TAULBEE LN
901 TAULBEE LN
903 TAULBEE LN
110 THE CIRCLE
200 THE CIRCLE
207 THE CIRCLE
1202 THE CIRCLE
1304 THE CIRCLE
1305 THE CIRCLE
1307 THE CIRCLE
1309 THE CIRCLE
1311 THE CIRCLE
3101 TOM GREEN ST
3103 TOM GREEN ST
3107 TOM GREEN ST
3107 1/2 TOM GREEN ST
3109 TOM GREEN ST
3111 TOM GREEN ST
3115 TOM GREEN ST
3117 TOM GREEN ST
3119 TOM GREEN ST
3200 TOM GREEN ST
3200 1/2 TOM GREEN ST
3204 TOM GREEN ST
3206 TOM GREEN ST
3300 TOM GREEN ST
3304 TOM GREEN ST
3306 TOM GREEN ST
3308 TOM GREEN ST
3400 TOM GREEN ST
3506 TOM GREEN ST
4500 1/2 TRIANGLE AVE
4502 1/2 TRIANGLE AVE
4517 1/2 TRIANGLE AVE
4517 TRIANGLE AVE
4523 1/2 TRIANGLE AVE
2500 UNIVERSITY AVE
2505 UNIVERSITY AVE
2600 UNIVERSITY AVE
2601 UNIVERSITY AVE
2609 UNIVERSITY AVE
2904 UNIVERSITY AVE
2905 UNIVERSITY AVE
2906 UNIVERSITY AVE
2910 UNIVERSITY AVE
2910 1/2 UNIVERSITY AVE

3000 UNIVERSITY AVE
3004 UNIVERSITY AVE
3004 1/2 UNIVERSITY AVE
3005 UNIVERSITY AVE
3007 UNIVERSITY AVE
3008 UNIVERSITY AVE
3010 UNIVERSITY AVE
3012 UNIVERSITY AVE
3106 WALLING DR
3108 WALLING DR
3013 WASHINGTON SQ
3015 WASHINGTON SQ
3301 WEST AVE
705 WEST AVE
707 WEST AVE
709 WEST AVE
711 WEST AVE
715 WEST AVE
717 WEST AVE
801 WEST AVE
803 WEST AVE
803 1/2 WEST AVE
805 WEST AVE
807 WEST AVE
808 WEST AVE
809 WEST AVE
900 WEST AVE
900 1/2 WEST AVE
901 WEST AVE
903 WEST AVE
904 WEST AVE
910 WEST AVE
1000 WEST AVE
1001 WEST AVE
1002 WEST AVE
1004 WEST AVE
1004 1/2 WEST AVE
1005 WEST AVE
1007 WEST AVE
1008 WEST AVE
1100 WEST AVE
1102 WEST AVE
1104 WEST AVE
1106 WEST AVE
1108 WEST AVE
1110 WEST AVE
1112 WEST AVE
1204 WEST AVE
1206 WEST AVE
1208 WEST AVE
1210 WEST AVE
1218 WEST AVE
1300 WEST AVE

1302 WEST AVE
1302 1/2 WEST AVE
1304 WEST AVE
1306 WEST AVE
1307 WEST AVE
1308 WEST AVE
1400 WEST AVE
1401 WEST AVE
1402 WEST AVE
1404 WEST AVE
1404 1/2 WEST AVE
1411 WEST AVE
1501 WEST AVE
1502 WEST AVE
1504 WEST AVE
1600 WEST AVE
1605 WEST AVE
1607 WEST AVE
1610 WEST AVE
1611 WEST AVE
1700 WEST AVE
1701 WEST AVE
1703 WEST AVE
1704 WEST AVE
1705 WEST AVE
1715 WEST AVE
1717 WEST AVE
1802 WEST AVE
1803 WEST AVE
1805 WEST AVE
1808 WEST AVE
1812 1/2 WEST AVE
1812 WEST AVE
2900 WEST AVE
2906 WEST AVE
2907 WEST AVE
2908 WEST AVE
2910 WEST AVE
2912 WEST AVE
2919 WEST AVE
3404 WEST AVE
3405 WEST AVE
3406 WEST AVE
3408 WEST AVE
3513 WEST AVE
3680 1/2 WEST AVE
3701 WEST AVE
3706 WEST AVE
2700 1/2 WHITIS AVE
2410 WHITIS AVE
2501 WHITIS AVE
2504 WHITIS AVE
2605 WHITIS AVE

2610 WHITIS AVE
2612 WHITIS AVE
2615 WHITIS AVE
2624 WHITIS AVE
2710 WHITIS AVE
2712 WHITIS AVE
2712 1/2 WHITIS AVE
2714 WHITIS AVE
2800 WHITIS AVE
2802 WHITIS AVE
2808 WHITIS AVE
3001 WHITIS AVE
3011 WHITIS AVE
2617 WICHITA ST
2603 WICHITA ST
2613 WICHITA ST
2616 WICHITA ST
2622 WICHITA ST
2698 1/2 WICHITA ST
2003 WILSON ST
2602 1/2 WILSON ST
2606 WILSON ST
2610 WILSON ST
2614 WILSON ST
2616 1/2 WILSON ST
1316 1/2 WOODLAND AVE
4811 WOODROW AVE
4901 WOODROW AVE
4903 WOODROW AVE
5513 WOODROW AVE
5515 WOODROW AVE
5601 WOODROW AVE
5602 WOODROW AVE
5602 1/2 WOODROW AVE
5604 WOODROW AVE
5605 WOODROW AVE
5606 WOODROW AVE
5608 WOODROW AVE
5609 WOODROW AVE
5612 WOODROW AVE
5623 WOODROW AVE
5624 WOODROW AVE
5626 WOODROW AVE
5707 WOODROW AVE
5806 WOODROW AVE
5808 WOODROW AVE
702 ZENNIA ST
703 ZENNIA ST
1104 W 39 1/2 ST
3103 WABASH AVE
3511 WEST AVE
603 W 29 1/2 ST
6317 A WILD ST

1308 S 1 ST
1601 SHOAL CREEK BLVD
1711 B S 1 ST
1805 S CONGRESS AVE
2008 A S 1 ST
2542 S CONGRESS AVE
2702 S 1 ST
2902 RIO GRANDE ST
2904 SAN GABRIEL ST
310 W OLTORF ST
602 W OLTORF ST
604 W JOHANNA ST
903 BARTON SPRINGS RD
907 BARTON SPRINGS RD
5805 N LAMAR BLVD
Properties zoned CS on the east
side of the 6000 block of
Guadalupe St
Properties zoned LO on the
west side of the 2700 block of S
1st St
Properties zoned MF on the
east side of the 2400 block of S
3rd St
Properties zoned MF on the
5900 block of Grover Ave
Properties zoned LO on the east
side of the 3500 block of West
Ave
Properties zoned CS-1 at the NE
corner of Morrow St and N
Lamar Blvd
Properties zoned GR on the
3800 block of Medical Pkwy
Properties zoned LR on the
3800 block of Medical Pkwy
Properties zoned CS-1 at 1100
block of N Lamar Blvd.
Properties zoned GO and GR
between 4900 and 5100 block
of Burnet Rd
Properties zoned CS-MU-CO-NP
at 1100 block of N Lamar Blvd