

ORDINANCE NO. 20240718-131

AN ORDINANCE AMENDING ORDINANCE NO. 021107-Z-11, WHICH ADOPTED THE EAST MLK COMBINED NEIGHBORHOOD PLAN AS AN ELEMENT OF THE IMAGINE AUSTIN COMPREHENSIVE PLAN, TO CHANGE THE LAND USE DESIGNATION ON THE FUTURE LAND USE MAP FOR PROPERTY LOCATED AT 6605 REGIENE ROAD.

BE IT ORDAINED BY THE CITY COUNCIL OF THE CITY OF AUSTIN:

PART 1. Ordinance No. 021107-Z-11 adopted the East MLK Combined Neighborhood Plan as an element of the Imagine Austin Comprehensive Plan.

PART 2. Ordinance No. 021107-Z-11 is amended to change the land use designation for the property located at 6605 Regiene Road from Industry to Major Planned Development on the future land use map attached as **Exhibit "A"** and incorporated in this ordinance and described in File NPA-2023-0015.03 at the Planning Department.

PART 3. This ordinance takes effect on July 29, 2024.

PASSED AND APPROVED


_____, July 18, 2024

§
§
§




Kirk Watson
Mayor

APPROVED:



Deborah Thomas
Acting City Attorney

ATTEST:



Myrna Rios
City Clerk

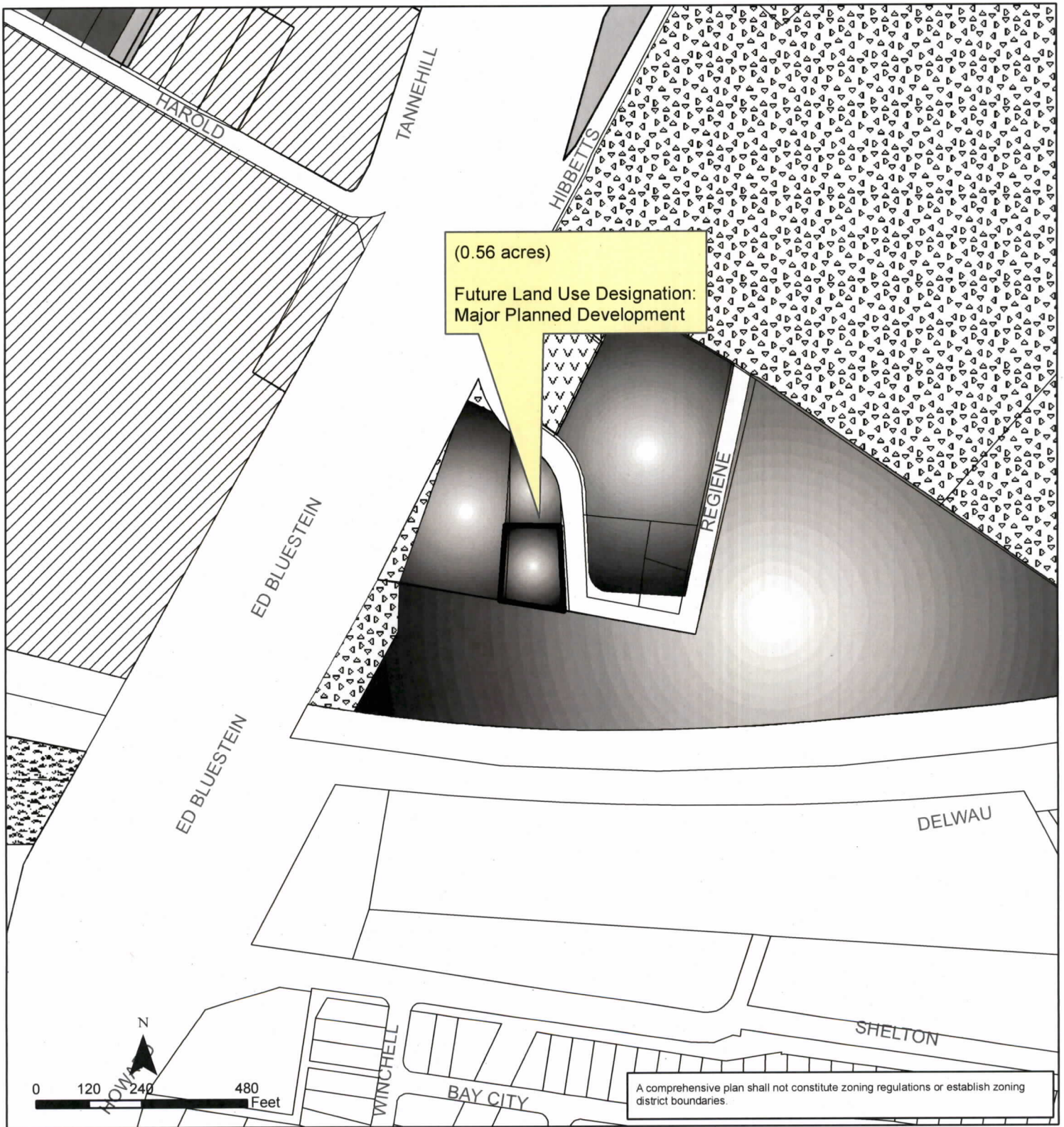


Exhibit A East MLK Combined Neighborhood Planning Area NPA-2023-0015.03

This product is for informational purposes and may not have been prepared for or be suitable for legal, engineering, or surveying purposes. It does not represent an on-the-ground survey and represents only the approximate relative location of property boundaries.

This product has been produced by the Housing and Planning Department for the sole purpose of geographic reference. No warranty is made by the City of Austin regarding specific accuracy or completeness.

Future Land Use

	Subject Tract		Mixed Use
	Commercial		Recreation & Open Space
	Higher-Density Single-Family		Single-Family
	Industry		Transportation
	Major Planned Development		

