

ORDINANCE NO. 20240829-173

AN ORDINANCE AMENDING ORDINANCE NO. 20141106-085, WHICH ADOPTED THE SOUTH AUSTIN COMBINED NEIGHBORHOOD PLAN AS AN ELEMENT OF THE IMAGINE AUSTIN COMPREHENSIVE PLAN, TO CHANGE THE LAND USE DESIGNATION ON THE FUTURE LAND USE MAP FOR PROPERTY LOCATED AT 1408, 1500, AND 1510 WEST STASSNEY LANE.

BE IT ORDAINED BY THE CITY COUNCIL OF THE CITY OF AUSTIN:

PART 1. Ordinance No. 20141106-085 adopted the South Austin Combined Neighborhood Plan as an element of the Imagine Austin Comprehensive Plan.

PART 2. Ordinance No. 20141106-085 is amended to change the land use designation for the property located at 1408, 1500, and 1510 West Stassney Lane from Neighborhood Node to Mixed-Use Activity Hub/Corridor on the future land use map attached as **Exhibit "A"** and incorporated in this ordinance and described in File NPA-2024-0030.01 at the Planning Department.

PART 3. This ordinance takes effect on September 9, 2024.

PASSED AND APPROVED


_____, 2024

§
§
§




Kirk Watson
Mayor

APPROVED:



Deborah Thomas
Acting City Attorney

ATTEST:



Myrna Rios
City Clerk

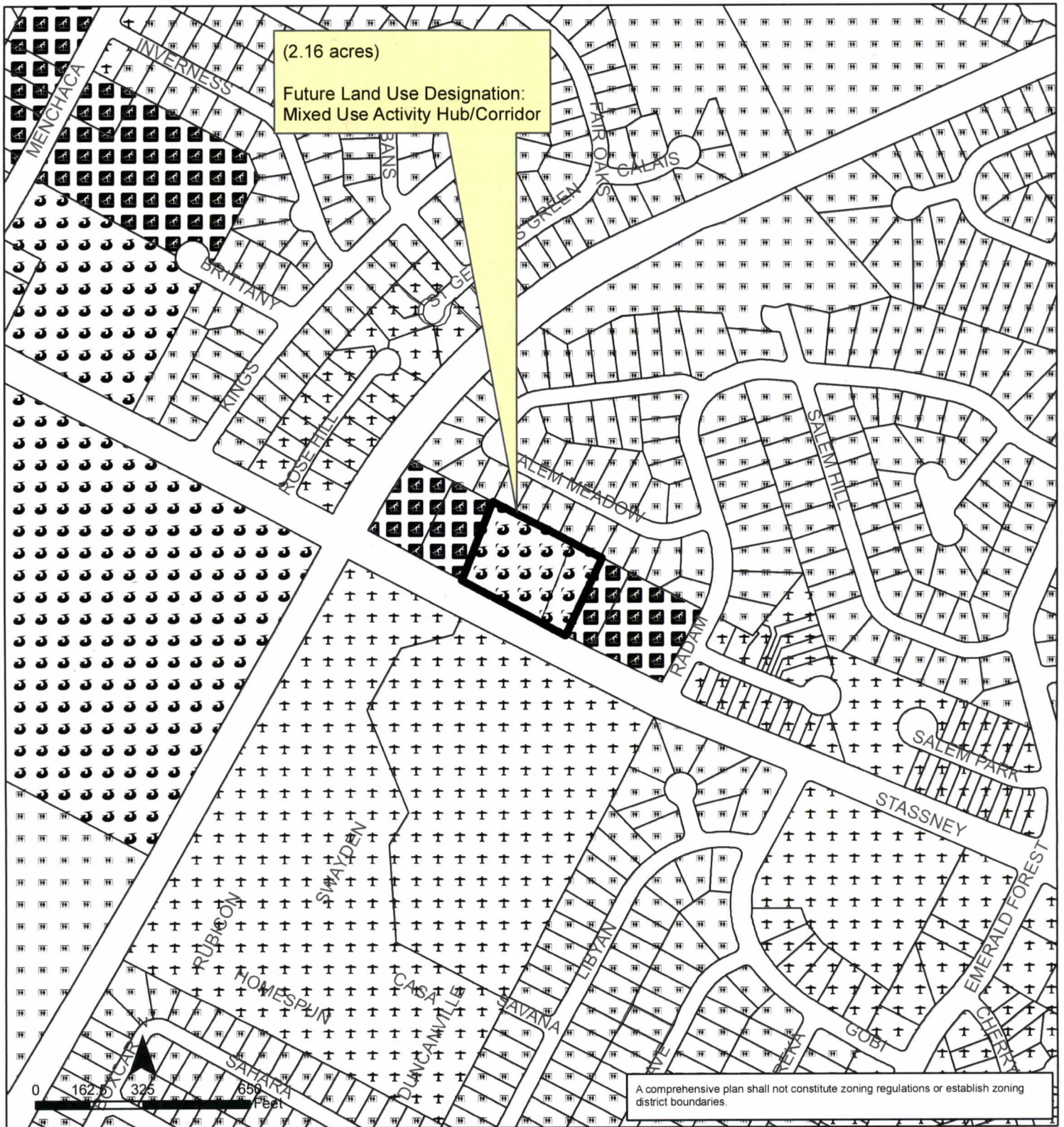


Exhibit A

South Austin Combined Neighborhood Planning Area

NPA-2024-0030.01

This product is for informational purposes and may not have been prepared for or be suitable for legal, engineering, or surveying purposes. It does not represent an on-the-ground survey and represents only the approximate relative location of property boundaries.

This product has been produced by the Planning Department for the sole purpose of geographic reference. No warranty is made by the City of Austin regarding specific accuracy or completeness.

Future Land Use

	Subject Tract		Residential Core
	Neighborhood Node		Mixed-use Activity Hub/Corridor
	Neighborhood Transition		



City of Austin
Planning Department
Created on 6/26/2024, by: MeeksS