

ORDINANCE NO. 20240829-181

AN ORDINANCE REZONING AND CHANGING THE ZONING MAP FOR THE PROPERTY LOCATED AT 3020 EAST CESAR CHAVEZ STREET IN THE GOVALLE/JOHNSTON TERRACE COMBINED NEIGHBORHOOD PLAN AREA FROM GENERAL COMMERCIAL SERVICES-MIXED USE-VERTICAL MIXED USE BUILDING-CONDITIONAL OVERLAY-NEIGHBORHOOD PLAN (CS-MU-V-CO-NP) COMBINING DISTRICT TO GENERAL COMMERCIAL SERVICES-MIXED USE-VERTICAL MIXED USE BUILDING-CONDITIONAL OVERLAY-DENSITY BONUS 90-NEIGHBORHOOD PLAN (CS-MU-V-CO-DB90-NP) COMBINING DISTRICT.

BE IT ORDAINED BY THE CITY COUNCIL OF THE CITY OF AUSTIN:

PART 1. The zoning map established by Section 25-2-191 of the City Code is amended to change the base district from general commercial services-mixed use-vertical mixed use building-conditional overlay-neighborhood plan (CS-MU-V-CO-NP) combining district to general commercial services-mixed use-vertical mixed use building-conditional overlay-density bonus 90-neighborhood plan (CS-MU-V-CO-DB90-NP) combining district on the property described in Zoning Case No. C14-2024-0039, on file at the Planning Department, as follows:

LOT 1, J.B.P. ADDITION, a subdivision out of Outlot No. 30, Division "O", in the City of Austin, Travis County, Texas, according to the map or plat of record in Volume 83, Page 190D, of the Plat Records of Travis County, Texas (the "Property"),

locally known as 3020 East Cesar Chavez Street in the City of Austin, Travis County, Texas, generally identified in the map attached as **Exhibit "A"**.

PART 2. The Property within the boundaries of the conditional overlay combining district established by this ordinance is subject to the following conditions:

(A) The following uses are prohibited uses of the Property:

| | |
|----------------------------------|---------------------------|
| Adult Oriented Businesses | Automotive Rentals |
| Automotive Repair Services | Automotive Sales |
| Automotive Washing (of any type) | Campground |
| Convenience Storage | Equipment Repair Services |
| Equipment Sales | Kennels |
| Laundry Services | Pawn Shop Services |
| Residential Treatment | Vehicle Storage |

(B) The following uses are conditional uses of the Property:

Commercial Off-Street Parking
Drive-In Service as an accessory
to commercial uses
Service Station

Custom Manufacturing
Limited Warehousing and
Distribution
Transportation Terminal

PART 3. The Property may be developed in compliance and used in accordance with the regulations established for density bonus 90 (DB90) combining district and other applicable requirements of the City Code.

PART 4. Except as specifically restricted under this ordinance, the Property may be developed and used in accordance with the regulations established for the general commercial services (CS) base district, the mixed use combining district, and other applicable requirements of the City Code.

PART 5. Except as specifically modified by this ordinance, the Property is subject to Ordinance No. 030327-11a that established zoning for the Govalle Neighborhood Plan.

PART 6. This ordinance takes effect on September 9, 2024.

PASSED AND APPROVED


August 29, 2024

§
§
§



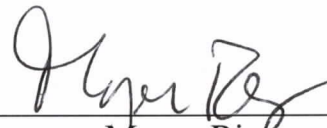
Kirk Watson
Mayor

APPROVED:

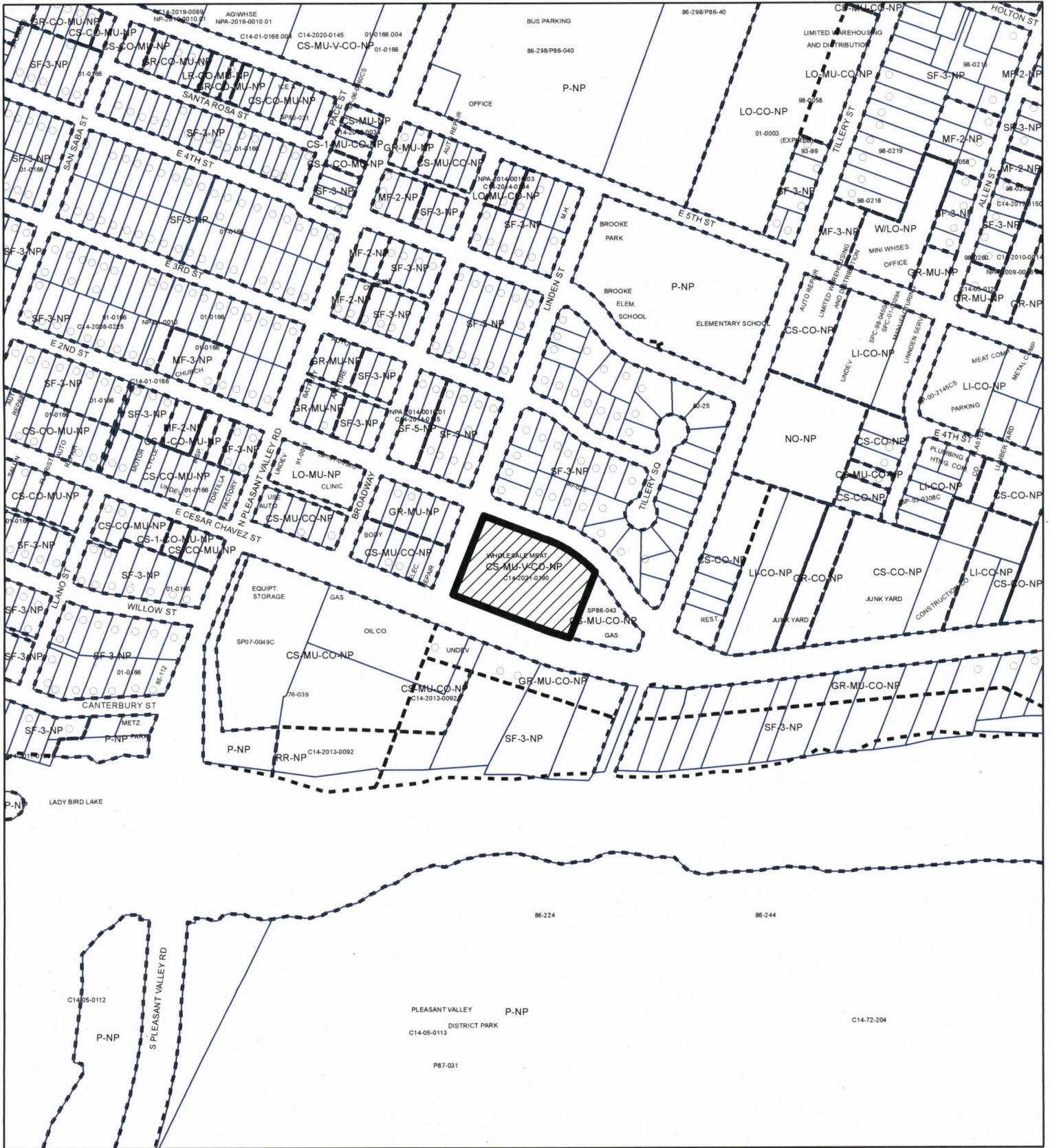





Deborah Thomas
Acting City Attorney

ATTEST:



Myrna Rios
City Clerk



-  SUBJECT TRACT
-  PENDING CASE
-  ZONING BOUNDARY

1" = 400'

ZONING

ZONING CASE#: C14-2024-0039

EXHIBIT "A"

This product is for informational purposes and may not have been prepared for or be suitable for legal, engineering, or surveying purposes. It does not represent an on-the-ground survey and represents only the approximate relative location of property boundaries.

This product has been produced by the Planning Department for the sole purpose of geographic reference. No warranty is made by the City of Austin regarding specific accuracy or completeness.



Created: 3/22/2024