

ORDINANCE NO. 20240829-197

AN ORDINANCE AMENDING ORDINANCE NO. 030327-12, WHICH ADOPTED THE GOVALLE/JOHNSTON TERRACE COMBINED NEIGHBORHOOD PLAN AS AN ELEMENT OF THE IMAGINE AUSTIN COMPREHENSIVE PLAN, TO CHANGE THE LAND USE DESIGNATION ON THE FUTURE LAND USE MAP FOR PROPERTY LOCATED AT 4900 GONZALES STREET.

BE IT ORDAINED BY THE CITY COUNCIL OF THE CITY OF AUSTIN:

PART 1. Ordinance No. 030327-12 adopted the Govalle/Johnston Terrace Combined Neighborhood Plan as an element of the Imagine Austin Comprehensive Plan.

PART 2. Ordinance No. 030327-12 is amended to change the land use designation for the property located at 4900 Gonzales Street from Civic to Mixed Use on the future land use map attached as **Exhibit "A"** and incorporated in this ordinance and described in File NPA-2024-0016.01.SH at the Planning Department.

PART 3. This ordinance takes effect on September 9, 2024.

PASSED AND APPROVED


_____, August 29, 2024

§
§
§




Kirk Watson
Mayor

APPROVED:



Deborah Thomas
Acting City Attorney

ATTEST:



Myrna Rios
City Clerk

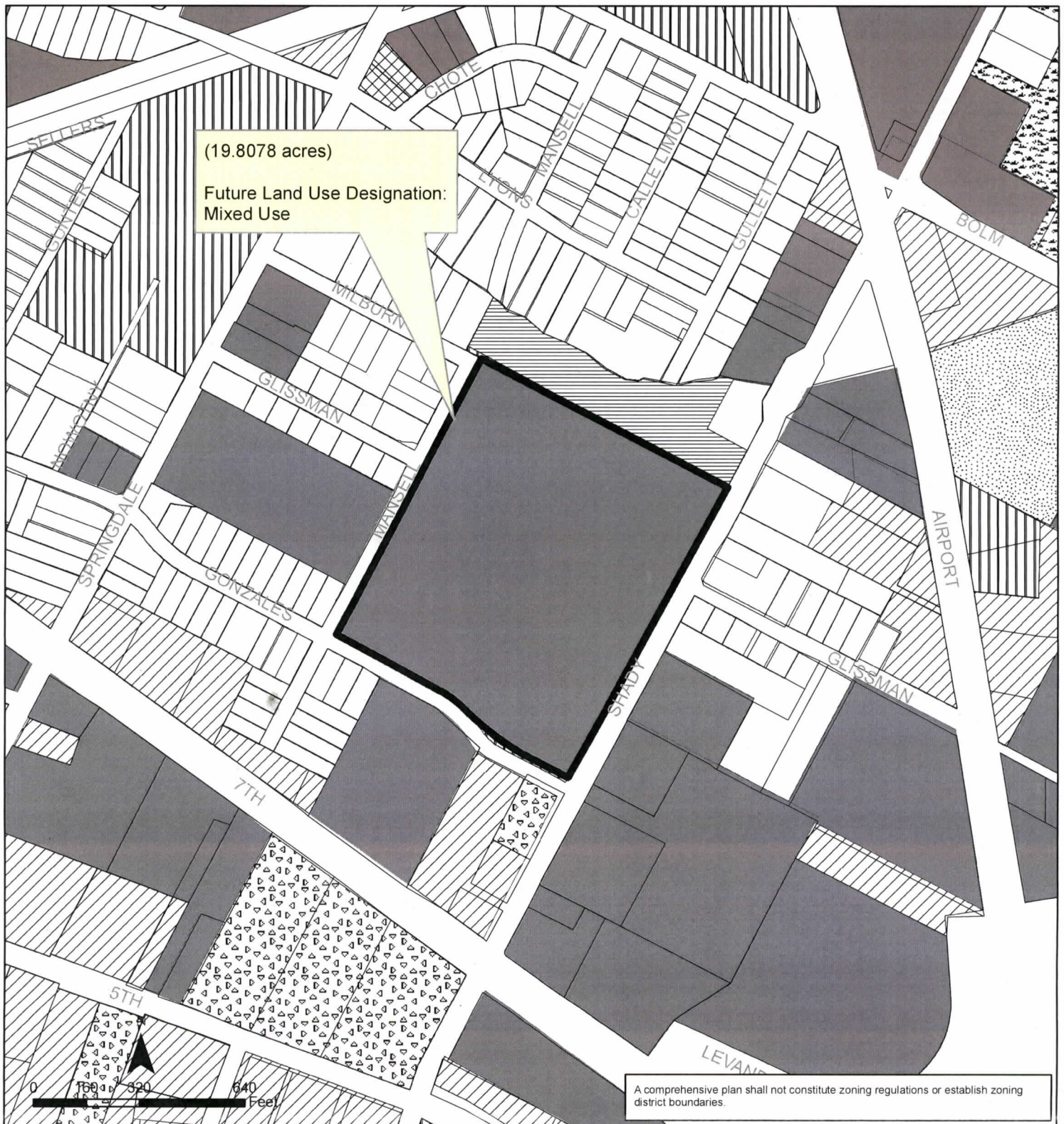


Exhibit A

Govalle/Johnston Terrace Combined Neighborhood Planning Area

NPA-2024-0016.01.SH

This product is for informational purposes and may not have been prepared for or be suitable for legal, engineering, or surveying purposes. It does not represent an on-the-ground survey and represents only the approximate relative location of property boundaries.

This product has been produced by the Planning Department for the sole purpose of geographic reference. No warranty is made by the City of Austin regarding specific accuracy or completeness.



City of Austin
Planning Department
Created on 2/26/2024, by: MeeksS

Future Land Use

	Subject Tract		Mobile Homes
	Civic		Multi-Family
	Commercial		Recreation & Open Space
	Industry		Single-Family
	Mixed Use		Water