

ORDINANCE NO. 20230209-062

AN ORDINANCE REZONING AND CHANGING THE ZONING MAP FOR THE PROPERTY LOCATED AT 705 BROWNLEE CIRCLE IN THE OLD WEST AUSTIN NEIGHBORHOOD PLAN AREA FROM FAMILY RESIDENCE-NEIGHBORHOOD PLAN (SF-3-NP) COMBINING DISTRICT TO MULTIFAMILY RESIDENCE MEDIUM DENSITY-NEIGHBORHOOD PLAN (MF-3-NP) COMBINING DISTRICT.

BE IT ORDAINED BY THE CITY COUNCIL OF THE CITY OF AUSTIN:

PART 1. The zoning map established by Section 25-2-191 of the City Code is amended to change the base district from family residence-neighborhood plan (SF-3-NP) combining district to multifamily residence medium density-neighborhood plan (MF-3-NP) combining district on the property described in Zoning Case No. C14-2022-0084, on file at the Housing and Planning Department, as follows:

LOT 32, PARK VIEW, a subdivision in the City of Austin, Travis County, Texas, according to the map or plat thereof recorded in Volume 5, Page 69, of the Plat Records of Travis County, Texas, (the "Property"),


locally known as 705 Brownlee Circle in the City of Austin, Travis County, Texas, generally identified in the map attached as **Exhibit "A"**.

PART 2. Except as specifically modified by this ordinance, the Property is subject to Ordinance No. 020926-26 that established zoning for the Old West Austin Neighborhood Plan.


PART 3. This ordinance takes effect on February 20, 2023.

PASSED AND APPROVED


_____, February 9, 2023

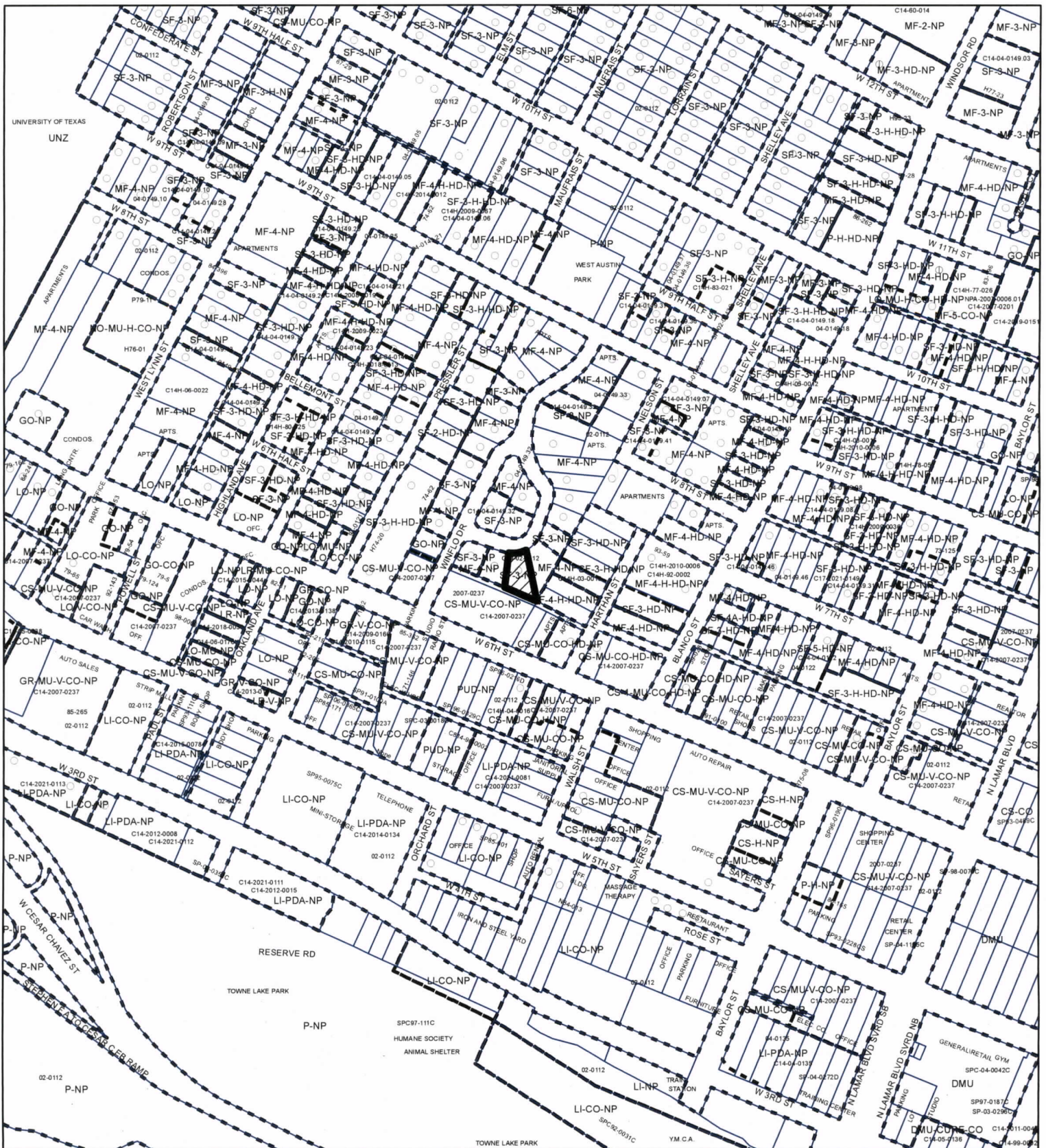
§
§ 
§




Kirk Watson
Mayor

APPROVED: 
Deborah Thomas
Interim City Attorney

ATTEST:


Myrna Rios
City Clerk




-  SUBJECT TRACT
-  PENDING CASE
-  ZONING BOUNDARY

ZONING

ZONING CASE#: C14-2022-0084

EXHIBIT A



This product is for informational purposes and may not have been prepared for or be suitable for legal, engineering, or surveying purposes. It does not represent an on-the-ground survey and represents only the approximate relative location of property boundaries.

This product has been produced by the Housing and Planning Department for the sole purpose of geographic reference. No warranty is made by the City of Austin regarding specific accuracy or

1" = 400'

Created: 6/27/2022