

ORDINANCE NO. 20241212-113

AN ORDINANCE AMENDING ORDINANCE NO. 021107-Z-11, WHICH ADOPTED THE EAST MLK COMBINED NEIGHBORHOOD PLAN AS AN ELEMENT OF THE IMAGINE AUSTIN COMPREHENSIVE PLAN, TO CHANGE THE LAND USE DESIGNATION ON THE FUTURE LAND USE MAP FOR PROPERTY LOCATED AT 3408 HIBBETTS ROAD.

BE IT ORDAINED BY THE CITY COUNCIL OF THE CITY OF AUSTIN:

PART 1. Ordinance No. 021107-Z-11 adopted the East MLK Combined Neighborhood Plan as an element of the Imagine Austin Comprehensive Plan.


PART 2. Ordinance No. 021107-Z-11 is amended to change the land use designation for the property located at 3408 Hibbetts Road from Transportation to Commercial on the future land use map attached as **Exhibit "A"** and incorporated in this ordinance and described in File NPA-2024-0015.04 at the Planning Department.

PART 3. This ordinance takes effect on December 23, 2024.

PASSED AND APPROVED


_____, December 12, 2024

§
§
§



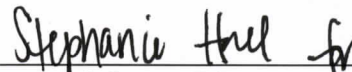
Kirk Watson
Mayor

APPROVED:



Deborah Thomas
Interim City Attorney

ATTEST:



Myrna Rios
City Clerk

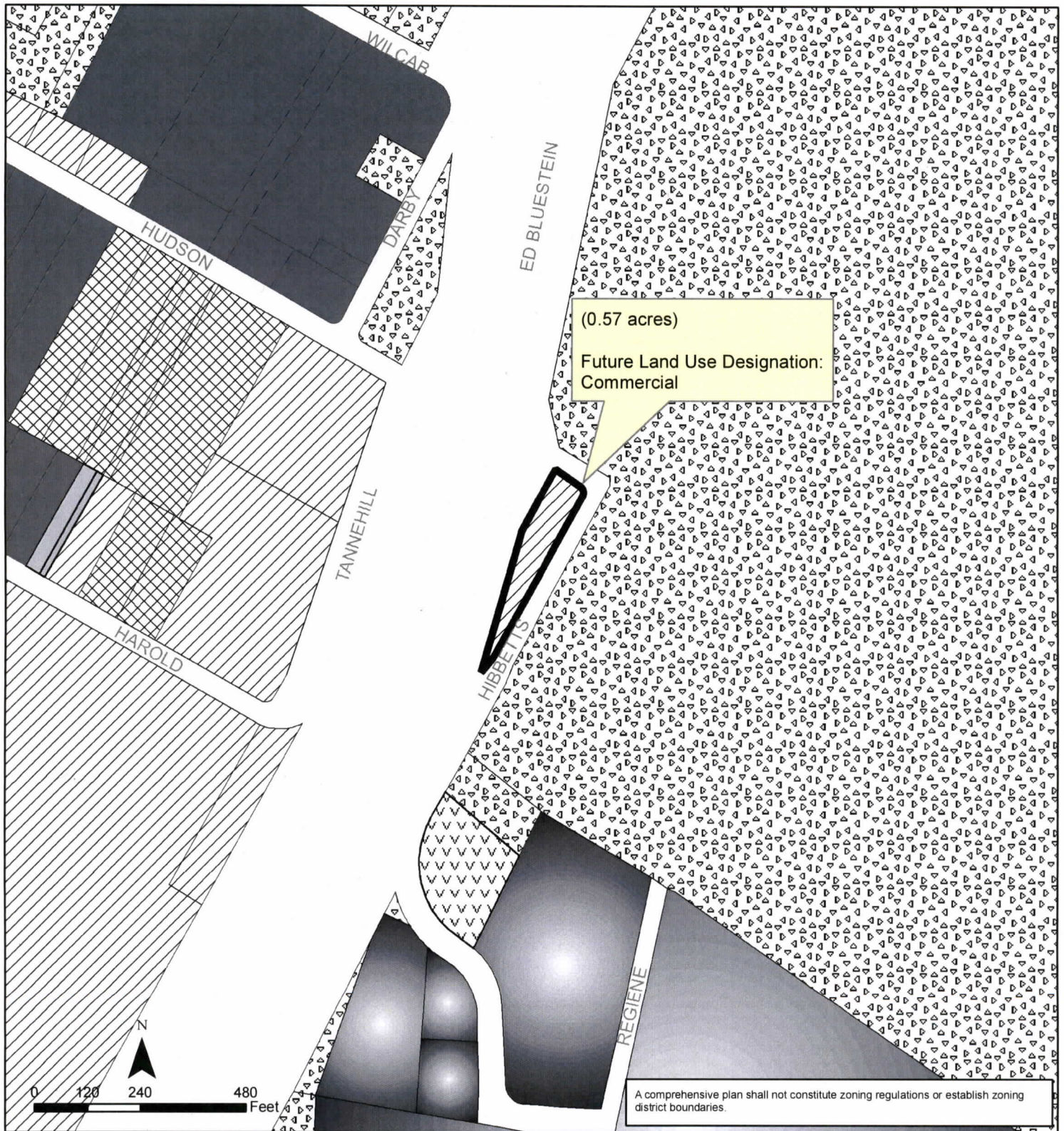


Exhibit A

East MLK Combined Neighborhood Planning Area

NPA-2024-0015.04

This product is for informational purposes and may not have been prepared for or be suitable for legal, engineering, or surveying purposes. It does not represent an on-the-ground survey and represents only the approximate relative location of property boundaries.

This product has been produced by the Planning Department for the sole purpose of geographic reference. No warranty is made by the City of Austin regarding specific accuracy or completeness.



City of Austin
Planning Department
Created on 8/27/2024, by: meekss

Future Land Use

	Subject Tract		Major Planned Development
	Commercial		Mixed Use
	Higher-Density Single-Family		Multi-Family
	Industry		Transportation