

ORDINANCE NO. 20241212-095

AN ORDINANCE AMENDING ORDINANCE NO. 040513-30, WHICH ADOPTED THE BRENTWOOD/HIGHLAND COMBINED NEIGHBORHOOD PLAN AS AN ELEMENT OF THE IMAGINE AUSTIN COMPREHENSIVE PLAN, TO CHANGE THE LAND USE DESIGNATION ON THE FUTURE LAND USE MAP FOR PROPERTY LOCATED AT 5402, 5404, 5406 AND 5408 WILLIAM HOLLAND AVENUE AND 1705 HOUSTON STREET.

BE IT ORDAINED BY THE CITY COUNCIL OF THE CITY OF AUSTIN:

PART 1. Ordinance No. 040513-30 adopted the Brentwood/Highland Combined Neighborhood Plan as an element of the Imagine Austin Comprehensive Plan.


PART 2. Ordinance No. 040513-30 is amended to change the land use designation for the property located at 5402, 5404, 5406 And 5408 William Holland Avenue and 1705 Houston Street from Multifamily Residential to Mixed Use on the future land use map attached as **Exhibit "A"** and incorporated in this ordinance and described in File NPA-2024-0018.03 at the Planning Department.

PART 3. This ordinance takes effect on December 23, 2024.

PASSED AND APPROVED


December 12, 2024

§
§
§




Kirk Watson
Mayor

APPROVED:



Deborah Thomas
Interim City Attorney

ATTEST:



Myrna Rios
City Clerk



Exhibit A

Brentwood/Highland Combined Neighborhood Planning Area

NPA-2024-0018.04

This product is for informational purposes and may not have been prepared for or be suitable for legal, engineering, or surveying purposes. It does not represent an on-the-ground survey and represents only the approximate relative location of property boundaries.

This product has been produced by the Planning Department for the sole purpose of geographic reference. No warranty is made by the City of Austin regarding specific accuracy or completeness.



City of Austin
Planning Department
Created on 7/22/2024, by: MeeksS

Future Land Use

Subject Tract	Multi-Family
Civic	Office
Mixed Use	Recreation & Open Space
Mixed Use/Office	Single-Family