

**ORDINANCE NO. 20241212-088**

**AN ORDINANCE AMENDING ORDINANCE NO. 020523-32, WHICH ADOPTED THE BOULDIN CREEK NEIGHBORHOOD PLAN AS AN ELEMENT OF THE IMAGINE AUSTIN COMPREHENSIVE PLAN, TO CHANGE THE LAND USE DESIGNATION ON THE FUTURE LAND USE MAP FOR PROPERTY LOCATED AT 200 AND 204 WEST MARY STREET.**

**BE IT ORDAINED BY THE CITY COUNCIL OF THE CITY OF AUSTIN:**

**PART 1.** Ordinance No. 020523-32 adopted the Bouldin Creek Neighborhood Plan as an element of the Imagine Austin Comprehensive Plan.


**PART 2.** Ordinance No. 020523-32 is amended to change the land use designation for the property located at 200 and 204 West Mary Street from Single Family to Neighborhood Mixed Use on the future land use map attached as **Exhibit "A"** and incorporated in this ordinance and described in File NPA-2023-0013.01 at the Planning Department.

**PART 3.** This ordinance takes effect on December 23, 2024.

**PASSED AND APPROVED**


\_\_\_\_\_, December 12, 2024

§  
§  
§



Kirk Watson  
Mayor

**APPROVED:**



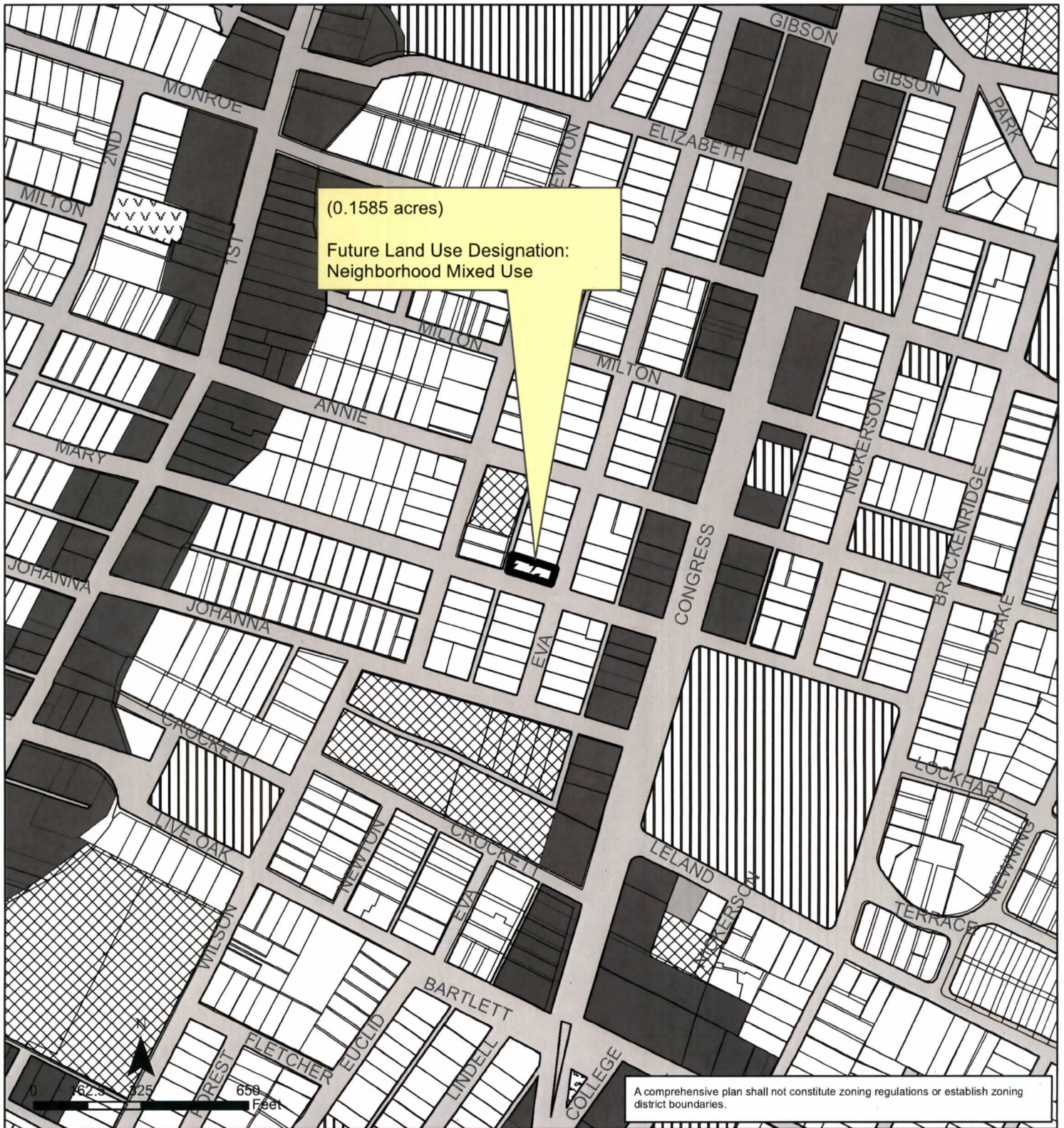
Deborah Thomas  
Interim City Attorney

**ATTEST:**



Myrna Rios  
City Clerk





## Exhibit A

### Bouldin Creek Neighborhood Planning Area

#### NPA-2023-0013.01

This product is for informational purposes and may not have been prepared for or be suitable for legal, engineering, or surveying purposes. It does not represent an on-the-ground survey and represents only the approximate relative location of property boundaries.

This product has been produced by the Housing and Planning Department for the sole purpose of geographic reference. No warranty is made by the City of Austin regarding specific accuracy or completeness.



City of Austin  
Housing and Planning Department  
Created on 6/27/2024, by: MeeksS

#### Future Land Use

	Subject Tract		Multi-Family
	Civic		Recreation & Open Space
	Higher-Density Single-Family		Single-Family
	Mixed Use		Transportation
	Mixed Use/Office		