

ORDINANCE NO. 20250130-099

AN ORDINANCE REZONING AND CHANGING THE ZONING MAP FOR THE PROPERTY LOCATED AT 5525 EAST 51ST STREET IN THE EAST MLK COMBINED NEIGHBORHOOD PLAN AREA FROM GENERAL COMMERCIAL SERVICES-MIXED USE-VERTICAL MIXED USE BUILDING-CONDITIONAL OVERLAY-NEIGHBORHOOD PLAN (CS-MU-V-CO-NP) COMBINING DISTRICT TO GENERAL COMMERCIAL SERVICES-MIXED USE-VERTICAL MIXED USE BUILDING-CONDITIONAL OVERLAY-DENSITY BONUS 90-NEIGHBORHOOD PLAN (CS-MU-V-CO-DB90-NP) COMBINING DISTRICT.

BE IT ORDAINED BY THE CITY COUNCIL OF THE CITY OF AUSTIN:

PART 1. The zoning map established by Section 25-2-191 of the City Code is amended to change the base district from general commercial services-mixed use-vertical mixed use building-conditional overlay-neighborhood plan (CS-MU-V-CO-NP) combining district to general commercial services-mixed use-vertical mixed use building-conditional overlay-density bonus 90-neighborhood plan (CS-MU-V-CO-DB90-NP) combining district on the property described in Zoning Case No. C14-2024-0149, on file at the Planning Department, as follows:

LOT 2, AMENDED PLAT OF LOTS 1, 2, AND 3 OF ORIENS PARK SECTION FIVE, a subdivision in the City of Austin, Travis County, Texas, according to the map or plat of record in Volume 88, Page 334, of the Plat Records of Travis County, Texas (the "Property"),

locally known as 5525 East 51st Street in the City of Austin, Travis County, Texas, generally identified in the map attached as **Exhibit "A"**.

PART 2. The Property within the boundaries of the conditional overlay combining district established by this ordinance is subject to the following conditions:

The following uses are prohibited uses of the Property:

Automotive Rentals	Automotive Repair Services
Automotive Sales	Automotive Washing (of any type)
Drive-In Services as an accessory use to commercial uses	Pawn Shop Services
Service Station	

PART 3. The Property may be developed in compliance and used in accordance with the regulations established for density bonus 90 (DB90) combining district and other applicable requirements of the City Code.


PART 4. Except as specifically restricted under this ordinance, the Property may be developed and used in accordance with the regulations established for the general commercial services (CS) base district, the mixed use combining district, and other applicable requirements of the City Code.


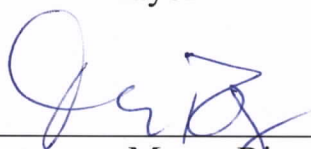
PART 5. Except as specifically modified by this ordinance, the Property is subject to Ordinance No. 021107-Z-12a that established zoning for the Pecan Springs-Springdale Neighborhood Plan.

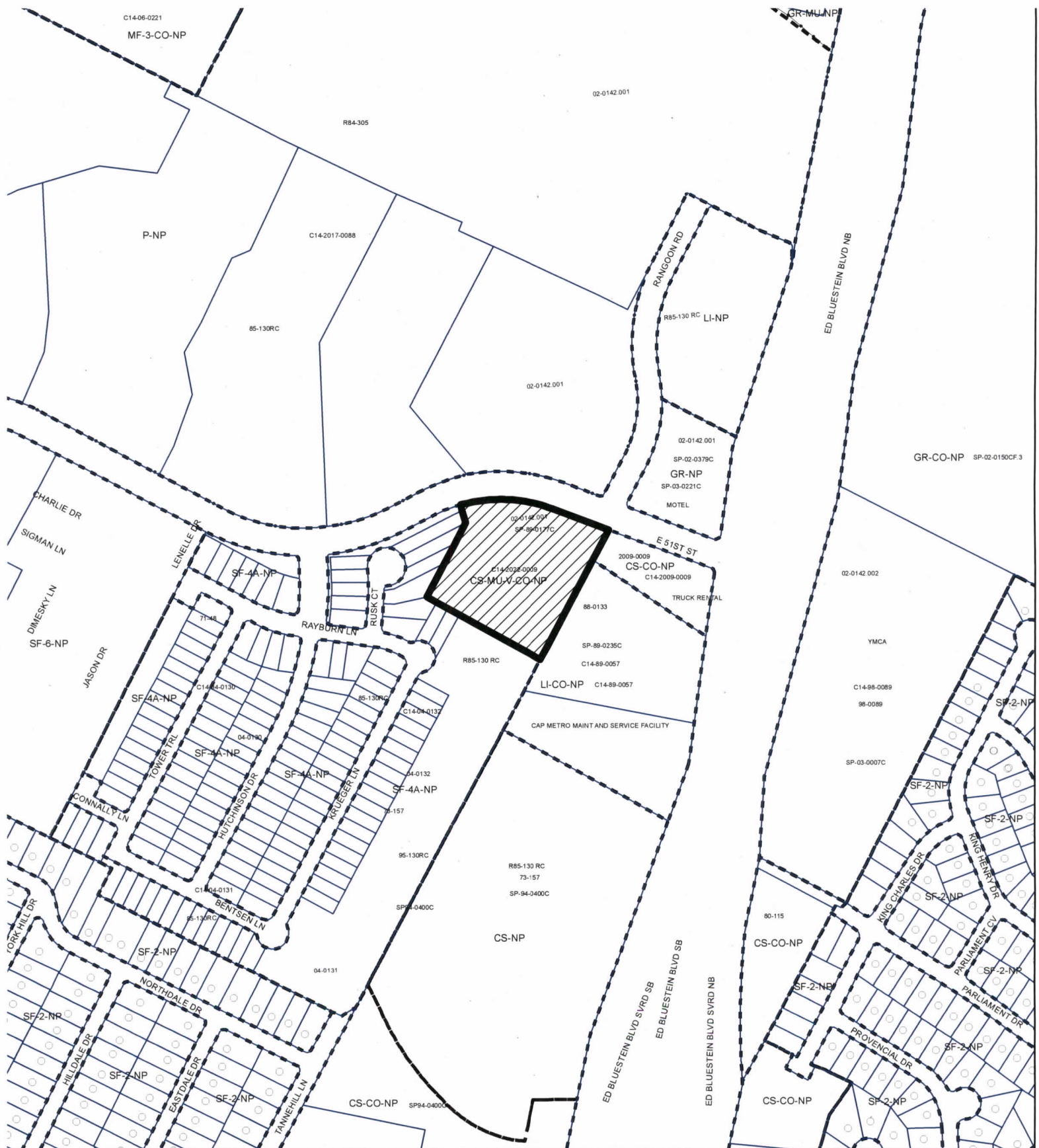
PART 6. This ordinance takes effect on February 10, 2025.

PASSED AND APPROVED

_____, January 30, 2025

§
§
§ 
Kirk Watson
Mayor

APPROVED:  **ATTEST:** 
Deborah Thomas
Interim City Attorney
Myrna Rios
City Clerk



ZONING

EXHIBIT "A"

ZONING CASE#: C14-2024-0149



Created: 10/3/2024

This product is for informational purposes and may not have been prepared for or be suitable for legal, engineering, or surveying purposes. It does not represent an on-the-ground survey and represents only the approximate relative location of property boundaries.

This product has been produced by the Planning Department for the sole purpose of geographic reference. No warranty is made by the City of Austin regarding specific accuracy or completeness.

$$1'' = 400'$$